September 20, 2021

UNITED STATES GOVERNMENT MEMORANDUM

To: Public Information

From: Plan Coordinator, OLP, Plans Section (GM 235D)

Subject: Public Information copy of plan

Control # - S-8052

Type - Supplemental Development Operations Coordination

Document

Lease(s) - OCS- 00370 Block - 3 Bay Marchand Area

OCS- 00386 Block - 23 South Timbalier Area

Operator - Cantium, LLC

Description - Platform SJ & Wells SJ026, SJ026ST1 & SJ027

Rig Type - Jackup

Attached is a copy of the subject plan.

It has been deemed submitted and is under review for approval.

Nicole Martinez
Plan Coordinator

SUPPLEMENTAL DEVELOPMENT OPERATIONS COORDINATION DOCUMENT



South Timbalier Block 23 / Bay Marchand Block 3 OCS 00386 / OCS 00370 Unit Contract No. 891003915

Estimated Startup Date: January 1, 2022

SUBMITTED BY:

Cantium, LLC 111 Park Place Drive, Suite 100 Covington, LA 70433

> Dan Alonso (985) 317-5133 dan.alonso@cantium.us

AUTHORIZED REPRESENTATIVE:

Dena Rodriguez
J. Connor Consulting, Inc.
19219 Katy Freeway, Suite 200
Houston, Texas 77094
(281) 698-8512

dena.rodriguez@jccteam.com



TABLE OF CONTENTS

SECTION 1 PLAN CONTENTS	1
1.1 PLAN INFORMATION	1
1.2 LOCATION	1
1.3 SAFETY AND POLLUTION PREVENTION FEATURES	2
1.4 STORAGE TANKS AND PRODUCTION VESSELS	2
1.5 POLLUTION PREVENTION MEASURES	2
1.6 ADDITIONAL MEASURES	2
1.7 COST RECOVERY FEE	2
SECTION 2 GENERAL INFORMATION	
2.1 APPLICATIONS AND PERMITS	3
2.2 DRILLING FLUIDS	3
2.3 PRODUCTION	3
2.4 OIL CHARACTERISTICS	
2.5 NEW OR UNUSUAL TECHNOLOGY	
2.6 BONDING STATEMENT	3
2.7 OIL SPILL FINANCIAL RESPONSIBILITY (OSFR)	4
2.8 DEEPWATER WELL CONTROL STATEMENT	4
2.9 SUSPENSION OF PRODUCTION	4
2.10 BLOWOUT SCENARIO AND WORST CASE DISCHARGE CALCULATIONS.	4
SECTION 3 GEOLOGICAL AND GEOPHYSICAL INFORMATION	8
3.1 GEOLOGICAL DESCRIPTION	
3.2 STRUCTURE CONTOUR MAPS	8
3.3 INTERPRETED SEISMIC LINES	8
3.4 GEOLOGICAL STRUCTURE CROSS-SECTIONS	8
3.5 SHALLOW HAZARDS REPORT	8
3.6 SHALLOW HAZARDS ASSESSMENT	8
3.7 HIGH-RESOLUTION SEISMIC LINES	8
3.8 STRATIGRAPHIC COLUMN	8
3.9 TIME VS DEPTH TABLES	8
SECTION 4 HYDROGEN SUI FIDE INFORMATION	9

	4.1 CONCENTRATION	9
	4.2 CLASSIFICATION	9
	4.3 H ₂ S CONTINGENCY PLAN	9
	4.4 MODELING REPORT	9
S	ECTION 5 MINERAL RESOURCE CONSERVATION INFORMATION	10
	5.1 TECHNOLOGY & RESERVOIR ENGINEERING PRACTICES AND PROCEDURES	10
	5.2 TECHNOLOGY AND RECOVERY PRACTICES AND PROCEDURES	10
	5.3 RESERVOIR DEVELOPMENT	10
S	ECTION 6 BIOLOGICAL, PHYSICAL AND SOCIOECONOMIC INFORMATION	11
	6.1 DEEPWATER BENTHIC COMMUNITIES	11
	6.2 TOPOGRAPHIC FEATURES (BANKS)	11
	6.3 TOPOGRAPHIC FEATURES STATEMENT (SHUNTING)	11
	6.4 LIVE-BOTTOMS (PINNACLE TREND FEATURES)	
	6.5 LIVE BOTTOMS (LOW RELIEF)	11
	6.6 POTENTIALLY SENSITIVE BIOLOGICAL FEATURES	11
	6.7 THREATENED AND ENDANGERED SPECIES, CRITICAL HABITAT AND MARINE MAMMAL INFORMATION	11
	6.8 ARCHAEOLOGICAL REPORT	13
	6.9 AIR AND WATER QUALITY INFORMATION	13
	6.10 SOCIOECONOMIC INFORMATION	13
S	ECTION 7 WASTES AND DISCHARGES INFORMATION	14
	7.1 PROJECTED GENERATED WASTES	14
	7.2 MODELING REPORT	14
S	ECTION 8 AIR EMISSIONS INFORMATION	15
	8.1 EMISSIONS WORKSHEETS AND SCREENING QUESTIONS	15
	8.2 SUMMARY INFORMATION	15
S	ECTION 9 OIL SPILL INFORMATION	16
	9.1 OIL SPILL RESPONSE PLANNING	16
	9.2 SPILL RESPONSE SITES	16
	9.3 OSRO INFORMATION	16
	9.4 WORST-CASE DISCHARGE SCENARIO DETERMINATION	16
	9.5 OIL SPILL RESPONSE DISCUSSION	17
	9.6 MODELING REPORT	17

SECTION 10 ENVIRONMENTAL MONITORING INFORMATION	18
10.1 MONITORING SYSTEMS	18
10.2 INCIDENTAL TAKES	18
10.3 FLOWER GARDEN BANKS NATIONAL MARINE SANCTUARY	18
SECTION 11 LEASE STIPULATIONS INFORMATION	19
11.1 MARINE PROTECTED SPECIES	19
11.2 SPECIAL CONDITION 8(g) AREA	20
SECTION 12 ENVIRONMENTAL MITIGATION MEASURES INFORMATION	
12.1 MEASURES TAKEN TO AVOID, MINIMIZE, AND MITIGATE IMPACTS	21
12.2 INCIDENTAL TAKES	21
SECTION 13 RELATED FACILITIES AND OPERATIONS INFORMATION	23
13.1 RELATED OCS FACILITIES AND OPERATIONS	23
13.2 TRANSPORTATION SYSTEM	23
13.3 PRODUCED LIQUID HYDROCARBONS TRANSPORTATION VESSELS	23
SECTION 14 SUPPORT VESSELS AND AIRCRAFT INFORMATION	24
14.1 GENERAL	24
14.2 DIESEL OIL SUPPLY VESSELS	24
14.3 DRILLING FLUID TRANSPORTATION	24
14.4 SOLID AND LIQUID WASTE TRANSPORTATION	24
14.5 VICINITY MAP	24
SECTION 15 ONSHORE SUPPORT FACILITIES INFORMATION	
15.1 GENERAL	25
15.2 SUPPORT BASE CONSTRUCTION OR EXPANSION	25
15.3 SUPPORT BASE CONSTRUCTION OR EXPANSION TIMETABLE	25
15.4 WASTE DISPOSAL	25
SECTION 16 COASTAL ZONE MANAGEMENT (CZM) INFORMATION	26
SECTION 17 ENVIRONMENTAL IMPACT ANALYSIS (EIA)	27
SECTION 18 ADMINISTRATIVE INFORMATION	28
18.1 EXEMPTED INFORMATION DESCRIPTION	28
18 2 RIRI IOCRAPHV	28

SECTION ATTACHMENTS

Section 1	Plan Contents
1-A	OCS Plan Information Form
1-B	Well Location Plat
1-C	Pay.gov Receipt
Section 2	General Information
2-A	SDS
Section 7	Wastes and Discharges Information
7-A	Waste You Will Generate, Treat and Downhole Dispose or Discharge to
	the GOM
Section 8	Air Emissions Information
8-A	Emissions Worksheets
Section 9	Oil Spill Information
9-A	Oil Spill Response Discussion
Section 14	Support Vessels and Aircraft Information
14-A	Waste You Will Transport and/or Dispose Onshore Table
14-B	Vicinity Map
Section 17	Environmental Impact Analysis (EIA)
17-A	Environmental Impact Analysis (EIA)

SECTION 1 PLAN CONTENTS

1.1 PLAN INFORMATION

By letter dated September 24, 2014, the Bureau of Ocean Energy Management (BOEM) approved the Development Operations Coordination Document (DOCD) Control No. S-7665 which provided for the drilling and producing of Well Nos. SJ-25, SJ-26, and SJ-27 from the existing SJ Platform in South Timbalier Block 23. Well No. SJ-25 has been drilled and completed as a water-injection well. Well No. SJ-26 was planned to be drilled as a water injection well and Well No. SJ-27 was planned as a producer.

Effective July 20, 2017, Cantium, LLC (Cantium) was designated operator of Lease OCS 00370, Bay Marchand Bock 3. Effective August 22, 2017, Cantium was designated operator of Lease OCS 00386, South Timbalier Bock 23.

By letter dated September 28, 2018, BOEM approved Cantium's Revised DOCD, Control No. R-6699, which provided for changing the operator and revising Well No. SJ-26 from a water injection well to a producer. The bottomhole location for Well No. SJ-26 was proposed to be in Bay Marchand Block 3, Lease OCS 00370. To date, this well has not yet been drilled.

Under this DOCD, Cantium proposes to drill Well No. SJ-26 to a bottomhole location in South Timbalier Block 23 and, if unsuccessful, sidetrack the well to Bay Marchand Block 3.

Leases OCS 00386 and OCS 00370 are in the South Bay Marchand Unit Contract No. 891003915, which was approved effective November 25, 2002. These operations are in approximately 46-50 feet of water.

The operations proposed will utilize pile-driving. Cantium will drive two 26" conductors with an S-90 hammer. It is expected to take 1,200 strikes at 200 strikes per foot to set the conductors. Pile driving activities are expected to last no longer than 72 hours with brief periods (2-3 hours) of welding and NDE. Cantium is not proposing any new pipelines expected to make landfall.

The OCS Plan Information Form BOEM-137 is included as **Attachment 1-A.** The Well Activity Schedule for Well No. SJ027 (which was previously approved under DOCD Control No. R-6699) is being updated and therefore, included in this plan (in addition to Well No. SJ026) and is included in the Complex Total Emissions Calculations. All other information pertaining to Well No. SJ027 remains unchanged.

1.2 LOCATION

Well Location Plats depicting the surface location of the proposed well and water depths are included as **Attachment 1-B**. No anchors are associated with the activities proposed in this plan.

1.3 SAFETY AND POLLUTION PREVENTION FEATURES

A description of the drilling unit which complies with all relevant regulations is included on the OCS Plan Information Form. Rig specifications will be made part of each Application for Permit to Drill.

The rig will be equipped with safety and fire-fighting equipment required to comply with United States Coast Guard (USCG) regulations. Appropriate lifesaving equipment such as life rafts, life jackets, ring buoys, etc. as prescribed by the USCG, will be maintained on the rig at all times.

Safety features on the drilling unit will include well control, pollution prevention, and blowout prevention equipment as described in BSEE regulations 30 CFR 250 C, D, E, O, Q and S; and as further clarified by BSEE Notices to Lessees, and current policy making invoked by the BSEE, Environmental Protection Agency (EPA) and the USCG.

Pollution prevention measures include installation of curbs, gutters, drip pans, and drains on drilling deck areas to collect all contaminants and debris. Compliance will be maintained with the EPA NPDES Permit. The rig will be monitored daily and any waste or fuel resulting in pollution of the Gulf waters will be reported to the representative in charge for immediate isolation and correction of the problem. All spills will be reported to the appropriate governmental agencies.

1.4 STORAGE TANKS AND PRODUCTION VESSELS

The table below provides storage tanks with capacity of 25 barrels or more that will store fuels, oil and lubricants.

Type of Storage Tank	Type of Facility	Tank Capacity (bbl)	Number of Tanks	Total Capacity (bbl)	Fluid Gravity (API)
Fuel oil (marine diesel)	MODU	1,092	2	2,184	32.4°

1.5 POLLUTION PREVENTION MEASURES

These operations do not propose activities for which the State of Florida is an affected state.

1.6 ADDITIONAL MEASURES

Cantium does not propose any additional safety, pollution prevention, or early spill detection measures beyond those required by 30 CFR Part 250.

1.7 COST RECOVERY FEE

Documentation of the \$4,238.00 cost recovery fee payment is included as Attachment 1-C.

U.S. Department of the Interior Bureau of Ocean Energy Management

OMB Control Number: 1010-0151 OMB Approval Expires: 6/30/2021

OCS PLAN INFORMATION FORM

					General I	nforma	tion									
Type	of OCS Plan:	Explo	oration Plan (EP)	X	Developme	nent Operations Coordination Document (DOCD)										
Comp	pany Name: Cantium, LI	.C		•		BOEM Operator Number: 03481										
Addr	ess: 111 Park Place Dr	ive, Suite	100			Contact Person: Dena Rodriguez										
	Covington, LA 70	1433				Phone Number: 281-698-8512										
						E-Mail	Address	s: dena.roc	lriguez@jcct	eam.cor	n					
If a so	ervice fee is required und	er 30 CFR	550.125(a), provid	e the	Amount j	paid \$4,	238.00	Rece	eipt No.		26SJ	0JT1				
			Project and	d Wo	rst Case Di	scharge	(WC	CD) Info	rmation		·					
Lease	e: OCS 00386		Area: South Tim	nbalier		Block: 23	(SL) / 2	24 (BHL)	Project N	ame (If	Applicabl	e):				
Objec	ctive(s) X Oil X	Gas	Sulphur	S	alt Onshore	Support Ba	ses: Fo	ourchon, L	A							
Platfo	orm / Well Name: Well N	No. S001	То	tal Volu	ime of WCD: 2	,550,540 bł	ol		API Gravi	ty: 27°						
Dista	nce to Closest Land (Mile	es): 5.4				Volume	from ur	ncontrolled	blowout: 4	2,509 bl	bl/day					
Have	you previously provided	informatio	on to verify the calc	culations	and assumption	ns for your	WCD?			X	Yes		No			
If so,	provide the Control Num	ber of the	EP or DOCD with	which tl	his information	was provid	ed			R-637	0					
Do yo	ou propose to use new or	unusual te	chnology to conduc	et your a	activities?						Yes	X	No			
Do yo	ou propose to use a vesse	l with anch	ors to install or mo	dify a st	tructure?						Yes	X	No			
Do yo	ou propose any facility th	at will serv	ve as a host facility	for deep	owater subsea de	evelopment	?				Yes	X	No			
	De	scriptio	on of Propose	d Act	ivities and '	Tentativ	ve Sc	hedule	(Mark al	l that	apply)		•			
	Propos	sed Activit	y		Start	Date		F	and Date			No. o	f Days			
Drill,	Complete, Test - Well N	lo. SJ026			01/01/2022			01/31/202	2		31					
Sidet	rack (if necessary) - Well	No. SJ026	5		02/01/2022			02/28/202	2		28					
Produ	action - Well No. SJ026				03/01/2022			03/01/203	2		10 years i	reserve l	ife			
Drill,	Complete, Test – Well N	lo. SJ027			03/01/2022	2022 03/31/2022						31				
Produ	action - Well No. SJ027				04/01/2022			04/01/203	2	10 years reserve life						
Futur	e Intervention Activities				01/01/2023			12/31/203	2		100 days/year					
	Descr	iption o	f Drilling Rig	3				D	escriptio	n of S	tructu	re				
X	Jackup		Drillship				Caiss	son			Tension	ı leg pla	tform			
	Gorilla Jackup		Platform ri	ig		X	Fixed	d platform			Compli	ant towe	er			
	Semisubmersible		Submersib			Spar	-			Guyed	tower					
	DP Semisubmersible		Other (Atta	ach desc	cription)		Float	ting produc	ction		Other (Attach d	lescription)			
Drilli	ng Rig Name (If known):						syste	em			Calci (. 21141011 (esseription)			
			D)escri	ption of Le	ase Ter	m Pip	pelines								
	From (Facility/Area/Blo	ock)	To (Facili	ity/Area	/Block)		Diam	eter (Inch	es)		I	ength (Feet)			
N/A N/A						N/A				N/A						

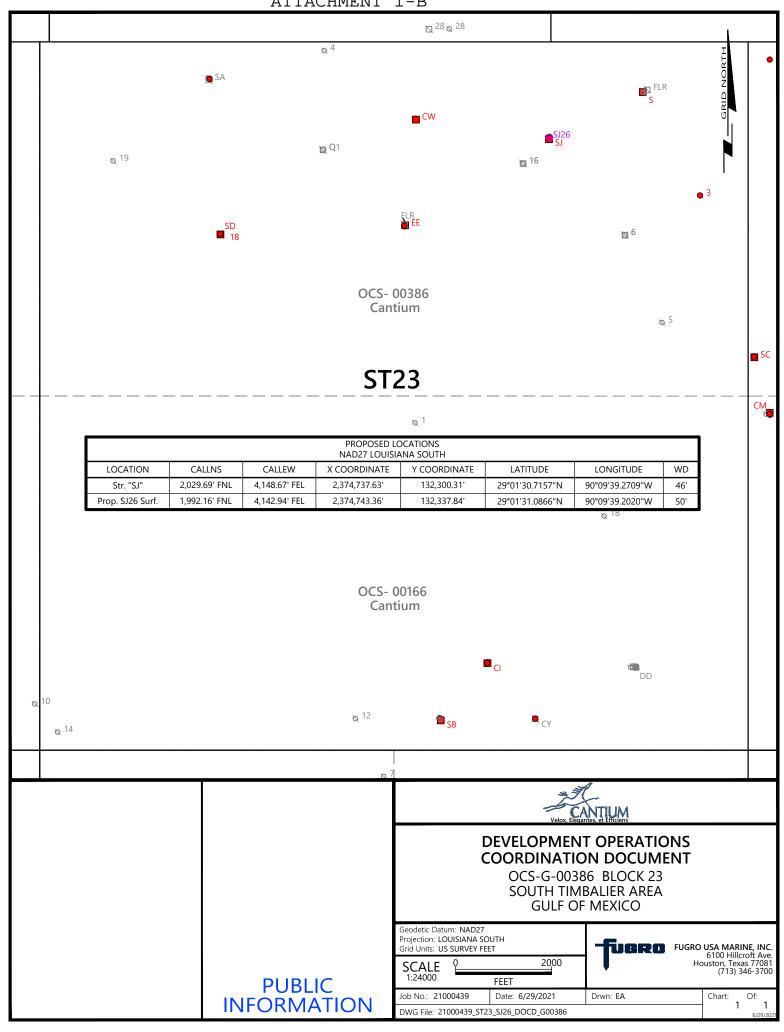
Medical properties						P	Propos	ed Well/St	ruc	cture Location								
No continue No	Well or Structure structure, referen	Name/Nuce previou	umber (If a	renami SJ Pla	ng well or tform		Previo	usly reviewed ı	r an approved EP or I	OOCD?	X	Yes			No			
For wells, volume of uncontrolled blowout (Blsh/Duy): 42.509 For structures, volume of all storage and pipelines API Gravity of fluid 27°		g well or	X	Ye	es	No			omplex ID	23554								
Surface Location	Do you plan to u	se a subse	a BOP or	a surfa	ce BOP on	a float	ing facili	ity to conduct y	proposed activities?			Yes		X	No			
Leave No. OCS 00386	WCD Info							es, volume of al	ll sto	rage and pipelines	API Gravity of fluid 27°							
Area Name South Timbalier South Timbalier		Surface	Location				Botton	m-Hole Locatio	on (F	For Wells)			multi	iple c	ompletio	ons, enter		
Block No. 23	Lease No.	OCS 003	386															
N/S Departure: 2,006' FNL N/S Departure: N/S Departure F _ L N/S D	Area Name	South Ti	imbalier															
NS Departure: 2,006 FNL	Block No.	23																
E/W Departure: 4,152' FEL E/W Departure: E/W Departure F _ L E/W Departure F _	Departures	N/S Dep	oarture: 2	2,006'	FNL		N/S D	eparture:			N/S Depa	arture				F L		
X: 2,374,734.30	(in feet)	E/W De	parture: 4	4,152'	FEL		E/W D	Departure:			E/W Dep	arture			FL			
Note		X: 2,37	4,734.30				X:			X:								
Latitude	coordinates	Y: 132,	324				Y:			Y:								
Longitude Long		Latitude	:: 29° 1' 3	0.950"	N		Latitud	de:	Latitude									
MD (Feet): TVD (Feet): T	Longitude	Longitud	de: 90° 9'	39.30	5" W		Longit	tude:	Longitud	e								
Anchor Radius (if applicable) in feet: N/A Anchor Locations for Drilling Rig or Construction Barge (If anchor radius supplied above, not necessary) Anchor Name or No.	Water Depth (Fe	et): 46'					MD (F	Feet):	T	VD (Feet):	MD (Fee	t): t):						
Anchor Name or No. Area Block X Coordinate Y Coordinate Length of Anchor Chain on Seafloor N/A X: Y:	Anchor Radius (i	dius (if applicable) in feet: N/A																
N/A X: Y:					ing R			ı Ba	1									
X: Y: X: Y: X: Y: X: Y: X: Y: X: Y:		or No.	Area	1	Block			Coordinate			te	Leng	gth of A	Anch	or Chai	n on Seafloor		
X: Y: X: Y: X: Y: X: Y: X: Y: X: Y:	IN/A					-												
X: Y: X: Y: X: Y: X: Y: X: Y:																		
X: Y: X: Y: X: Y: X: Y:																		
X: Y: X: Y:																		
									Y:									
X: Y:						2	X:			Y:								
						2	X:			Y:								

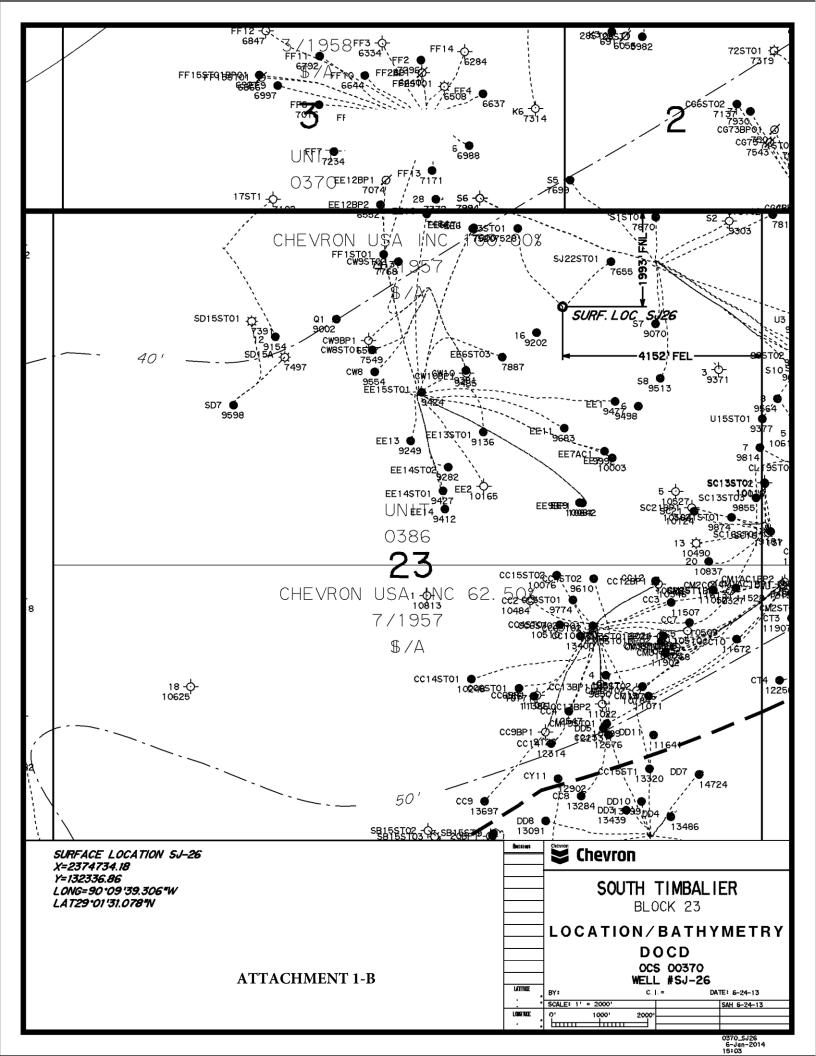
					P	ropos	sed Well/Str	ucture I	Location						
Well or Structure structure, reference						Previo	Previously reviewed under an approved EP or DOCD? Yes X No								No
Is this an existing structure?			Ye		No		If this is an existing well or structure, list the Complex ID or API No.								
Do you plan to us	se a subsea	a BOP or a s	surfa	ce BOP or	n a float	ing facil	ity to conduct you	ur proposed	activities?			Yes		X	No
WCD Info		s, volume o (Bbls/Day):				structur	res, volume of all	storage and	l pipelines	API Grav	rity of flu	uid	27°		
	Surface	Location				Botto	m-Hole Location	ı (For Well	(s)	Complet separate		multi	ple co	ompletio	ons, enter
Lease No.	OCS 003	386				ocs	00386			OCS OCS					
Area Name	South Ti	mbalier				South	Timbalier								
Block No.	23					23									
Blockline Departures	N/S Dep	arture: 1,9	92.1	6' FNL		N/S E	Departure:			N/S Depa N/S Depa N/S Depa	arture				FL FL FL
(in feet)	E/W Dep	parture: 4,	142.9	94' FEL		E/W I	Departure:			E/W Dep E/W Dep E/W Dep	FL FL FL				
Lambert X-Y	X: 2,374	4,743.36				X:		X: X: X:							
coordinates	Y: 132,	337.84				Y:		Y: Y: Y:							
Latitude/ Longitude	Latitude	: 29° 01' 31	.086	66" N		Latitu	de:	Latitude Latitude Latitude							
Longitude	Longitud	le: 90° 09'	39.20	020" W		Longi	tude:	Longitud Longitud Longitud	e						
Water Depth (Fee	et): 50'					MD (Feet):	TVD (Feet):	MD (Fee	/			TVD (
Anchor Radius (i	s (if applicable) in feet: N/A							l.		MD (Fee				TVD (
	Anchor Locations for Drilling							Barge (1	f anchor rac	lius suppli	ed abov	e, not	nece	essary)	
Anchor Name	or No.	Area		Block			Coordinate		Y Coordinate	e	Leng	gth of A	Ancho	or Chai	n on Seafloor
N/A						X:		Y:							
			+			X:		Y:							
			+			X: X:		Y: Y:							
			+			X:		Y:							
						X:									
						X:		Y:							
								Y:							

						I	Propos	ed Well/Str	ucture Loca	tion								
Well or Structure structure, referen sidetrack)							Previo	usly reviewed un	EP or DOCI	D?	X	Yes			No			
Is this an existing structure?	g well or			Yes	X	No	If this or AP	is an existing we	ex ID									
Do you plan to u	se a subse	a BOP	or a si	urface l	BOP or	n a floai	ing facili	ity to conduct you	ar proposed activit	ties?			Yes		X	No		
WCD Info	For well						structur ols): 0	es, volume of all	storage and pipeli	nes Al	API Gravity of fluid 27°							
	Surface	Locati	ion				Botton	m-Hole Location	(For Wells)		ompleti eparate		multip	le co	ompletio	ons, enter		
Lease No.	OCS 003	386					OCS (00370			CS CS							
Area Name	South Ti	mbalie	r				Bay M	Iarchand										
Block No.	23						3											
Blockline Departures	N/S Dep	arture:	1,99	92.16'	FNL		N/S D	eparture:		N/	/S Depa /S Depa /S Depa	rture				FL FL FL		
(in feet)	E/W Dep	parture	: 4,1	42.94'	FEL		E/W D	Departure:		E/	E/W Departure F _ L E/W Departure F _ L E/W Departure F _ L							
Lambert X-Y	X: 2,374	4,743.3	86				X:		X: X: X:	:								
coordinates	Y: 132,	,337.84	ŀ				Y:		Y: Y: Y:	:								
Latitude/ Longitude	Latitude	: 29° 0)1' 31.	0866"	N		Latitue	de:	La	atitude atitude atitude								
Longitude	Longitud	le: 90°	9 09' 3	9.2020)" W		Longit	tude:	Lo	ongitude ongitude ongitude	•							
Water Depth (Fe	et): 46'						MD (I	Feet):	TVD (Feet):		ID (Feet ID (Feet				TVD (
Anchor Radius (i										М	ID (Feet):			TVD (
A 1 N				ns for					Barge (If anch		supplie				-	C. M		
	Anchor Name or No. Area Block N/A							Coordinate	Y:	ordinate		Leng	gtn of A	nene	or Chai	n on Seafloor		
IV/A							X: X:		Y:									
							X:		Y:									
							X:											
							X:											
							X:											
							X:		Y:									
2						X:		Y:										

						Pı	ropos	sed Well/St	ruct	ure Location	L									
Well or Structure structure, referen	Name/Nu	ımber ıs nam	(If renare): SJ0:	ming v	well or		Previo	ously reviewed u	ınder a	an approved EP or	DOCD?	X	Yes			No				
Is this an existing structure?				Yes	X N	О	If this is an existing well or structure, list the Complex ID or API No.													
Do you plan to u	se a subsea	a BOP	or a sui	face I	BOP on a	floatir	ting facility to conduct your proposed activities?						Yes		X	No				
WCD Info	For wells blowout						structur s): 0	es, volume of al	ll stora	ge and pipelines	API Gra	API Gravity of fluid 27°								
	Surface	Locat	ion				Botto	m-Hole Locatio	on (Fo	r Wells)	Comple separate		r mult	iple c	ompleti	ons, enter				
Lease No.	OCS 003	386					ocs (00370			OCS OCS									
Area Name	South Ti	mbalie	er				Bay M	Iarchand												
Block No.	23						3													
Blockline Departures	N/S Dep	arture:	1,994'	FNI			N/S D	eparture:			N/S Dep N/S Dep N/S Dep	arture				F L F L F L				
(in feet)	E/W Dep	parture	: 4,16	7'FE	EL		E/W [Departure:			E/W De	E/W Departure F E/W Departure F E/W Departure F								
Lambert X-Y coordinates	X: 2,374	4,718.9	99				X:		X: X: X:											
Coordinates	Y: 132,3	336.22					Y:													
Latitude/ Longitude	Latitude	: 29° (01' 31.0	73" N	1		Latitude:													
Longitude	Longitud	de: 90°	° 09' 39	.477"	W		Longitude:					le le le								
Water Depth (Fe	et): 46'						MD (Feet): TVD (Feet):				MD (Fee				TVD (
Anchor Radius (i	or Radius (if applicable) in feet: N/A										MD (Fee				TVD	(Feet):				
	Anchor Locations for Drilling I								1 Bar	_										
Anchor Name	or No.	A	rea		Block	-		Coordinate		Y Coordin	ate	Leng	gth of	Anch	or Chai	in on Seafloor				
N/A						X				Y: Y:										
						X				Y:										
						X				Y:										
						X				Y:										
							X: Y:													
						X	:			Y:										
						X	:			Y:										

ATTACHMENT 1-B





Let us know how we did. Complete our short two minute survey.

Tracking Information

Pay.gov Tracking ID: 26SJ0JT1

Agency Tracking ID: 76121426649

Form Name: BOEM Development Operations Coordination Document or DPP

Application Name: BOEM Development/DOCD Plan - BD

Payment Information

Payment Type: Bank account (ACH)

Payment Amount: \$4,238.00

Transaction Date: 06/30/2021 11:15:31 AM EDT

Payment Date: 07/01/2021

Region: Gulf of Mexico

Contact: Sheryl Merrell 5042563602

Company Name/No: Cantium, LLC, 03481

Lease Number(s): 0386, 0370, , ,

Area-Block: Bay Marchand BM, 3: South Timbalier ST, 23: , : , : ,

Type-Wells: Supplemental Plan, 1

Account Information

Account Holder Name: Cantium, LLC

Routing Number: 065403626

Account Number: *********0117

Register today!

Create an Account or Sign In

Please consider creating a Pay.gov account. With a Pay.gov account you can manage payments and view history.

SECTION 2 GENERAL INFORMATION

2.1 APPLICATIONS AND PERMITS

The table below provides the additional applications to be filed covering operations proposed in this DOCD.

Application/Permit	Issuing Agency	Status
Application for Permit to Drill	BSEE	To Be Submitted
Application for Permit to Modify	BSEE	To Be Submitted

2.2 DRILLING FLUIDS

The table below provides the types and estimated volumes of the drilling fluids Cantium plans to use to drill the proposed well.

Type of Drilling Fluid	Estimated Volume of Drilling Fluid to be Used per Well (bbl)
Water-based (seawater, freshwater, barite)	2,500
Oil-based (diesel, mineral oil)	1,500
Synthetic-based (internal olefin, ester)	0

The major components of each oil-based drilling fluid are provided in the table below.

Product Name	Amount to be Used (bbl)	Reference Number
Baker Hughes Carbo-Drill	1,500 bbl	2751DF

A Safety Data Sheet (SDS) for each oil-based drilling fluid is included as Attachment 2-A.

2.3 PRODUCTION

Proprietary Information

2.4 OIL CHARACTERISTICS

Oil characteristics are not required to be submitted with this plan.

2.5 NEW OR UNUSUAL TECHNOLOGY

No new or unusual technology is proposed in this DOCD as defined by 30 CFR 550.200.

2.6 BONDING STATEMENT

The bond requirements for the activities and facilities proposed in this DOCD are satisfied by an area-wide bond, furnished and maintained according to 30 CFR 556.900 (a) and 30 CFR 556.901 (a) and (b) and NTL No. 2015-BOEM-N04, "General Financial Assurance"; and

additional security under 30 CFR 556.901(d) – (f) and NTL No. 2016—BOEM-N01, "Requiring Additional Security" as required by BOEM.

2.7 OIL SPILL FINANCIAL RESPONSIBILITY (OSFR)

Cantium, LLC (Company No. 03481) has demonstrated oil spill financial responsibility for the facilities proposed in this DOCD according to 30 CFR Part 553.15 (a); and NTL No. 2008-N05, "Guidelines for Oil Spill Financial Responsibility for Covered Facilities".

2.8 DEEPWATER WELL CONTROL STATEMENT

Operations proposed in this plan are located in water depths less than 300 meters (984 feet); therefore, a deepwater well control statement is not provided.

2.9 SUSPENSION OF PRODUCTION

Cantium does not anticipate filing any requests for Suspension of Production to hold the leases or unit addressed in this DOCD in active status.

2.10 BLOWOUT SCENARIO AND WORST CASE DISCHARGE CALCULATIONS

In accordance with NTL No. 2015-BOEM-N01, "Information Requirements for Exploration Plans, Development and Production Plans, and Development Operations Coordination Documents on the OCS for Worst Case Discharge and Blowout Scenarios," the Worst Case Discharge Assumptions and Calculations were submitted and approved on October 2, 2015 under DOCD Control No. R-6370 for South Timbalier Block 23 (SL) / 24 (BHL), Well No. S001.

Estimated initial flow rate: The calculated Worst Case Discharge for South Timbalier Block 23 (SL) / 24 (BHL), Well No. S001 is 42,509 bbl of crude.

Maximum duration/total volume that could occur if the South Timbalier Block 23 (SL) / 24 (BHL) Well No. S001 blew out:

Scenario	Maximum Discharge Rate (bbl/day)	Discharge Duration (days)	Total Volume Crude (bbl)
Relief Well	42,509	60	2,550,540

Potential of wellbore to bridge over during a blowout: Due to the unconsolidated nature of the sand quality of the proposed target reservoir, the potential for the well to bridge over is very high within the first 5-10 days of a loss of control incident. The planned casing program exits existing casing at a depth where fracture gradient is high enough to hold in the event the wellbore has been fully evacuated with gas. The pressure trend is normal gradient. There are no over-pressured zones. Drilling techniques would likely experience an underground blowout as the path of least resistance preceded by bridging in the wellbore.

Likelihood for surface intervention to stop blowout: Most successful well kill operations are conducted via surface intervention by trained well control specialists. In the event of an actual blowout, intervention at the surface will be guided by well control specialists from Wild Well

Control. The jack-up rig style offers good access to surface well control equipment for surface intervention.

Relief Well

Rig type capable of drilling relief well at water depth and to TD: The type of rig necessary to drill in water depths up to 50' would be either a mat jack-up or an independent leg rig. There are approximately 4 units of this type available in the Gulf of Mexico fleet. A relief well rig can be placed a safe distance from the affected rig and still reach intercept depths needed. Rigs we can use to drill a relief well are WFD #300, WFD #350, Enterprise 351 and Enterprise 205.

Rig package constraints: Some rigs may be restricted during hurricane season, but there are several rigs available that are not restricted.

Time to acquire rig, move onsite and drill relief well:

Activity	Duration (days)
Assess the situation and obtain the optimum MODU; secure well at current location of MODU	15
Mobilization time to relief well location	5
Drill the relief well, intersect and kill the well	40
Total anticipated time	60

Statement whether possibility of using nearby platform was considered: Yes, if a mat rig was selected, the rig would position on the UAux platform which is 2000' away. To reduce drill time with an easier directional approach, an open water location 500' to 1000' is another option, especially if using an independent-leg type rig.

Other measures to enhance ability to prevent a blowout: All targets are in the normal trend pressure profile. The fracture gradient of the window shoe is designed to be strong enough to allow for shut-in of the wellbore with 80% gas evacuation. In Bay Marchand, any open hole wellbore influx would also include contributions from significant, exposed water sands, so in a blowout scenario, there would always be a large volume of fluids associated with the flow stream. Cantium will adhere to and conduct all operations in compliance with all regulations. This would include, but not be limited to:

- Sufficient mud weight margin can be maintained without mud losses.
- Test and certify BOPs with proper working pressure.
- Maintain enough barite on location to weight up the mud system 0.5 ppg.
- Properly test TIW and BOP on rig floor.
- Monitor trip speeds to minimize surge and swab pressures.
- Check well for flow regularly especially following drilling breaks.
- Rig up and function test gas detectors properly.

- · Earnestly conduct well control drills with each crew.
- Thoroughly review offset information to identify drilling hazards.

Drilling information will be available for real-time display and reviewed by office engineers and rig superintendents via a company like OFI. Drilling information will be available for monitoring 24/7 with geoscience team for accurate pore pressure analysis via OFI along with real time Baker LWD transmission.

Measures to reduce the likelihood of a blowout:

- Perform offset-well history review. Most wells are drilled in known fields with established pressure profiles.
- Create proper mud design and maintain MW to control well as per the offset information.
- Design and maintain in proper functioning order the atmospheric degasser.
- Maintain stuck pipe spotting material on location.
- Maintain enough LCM material on location to mix two pills.
- Monitor pressures while making preparations to circulate the invading fluids out of the wellbore and regain hydrostatic pressure control of the formation pressure, should the well need to be shut it.
- Run cement bond logs where applicable.
- Make routine short trips when warranted.
- Circulate bottoms up frequently.
- Run centralizers by normally accepted practices where applicable.
- Model cement jobs and drilling fluid hydraulics for rate and ecd effects.

Measures to enhance ability to conduct effective and early intervention in event of a blowout:

- Minimize the impact of an event by having well trained personnel at the well site.
- Be sure drillers understand it is always acceptable to shut-in a well to evaluate well conditions at any time.
- Make initial contact with surface intervention specialist.
- Perform hazard assessment and operations assessment to establish path forward.
- Set up firefighting equipment of vessels.
- Begin firewater application to cool the area or to prevent ignition while working in proximity to flow.
- Clear debris and move onto the rig.
- Cut off damaged wellhead and BOPs.
- Install new wellhead.
- Install diverter and capping stack.
- Rig up snubbing unit.
- Snub in and kill well.

Arrangements for drilling relief wells:

- Maintain awareness of the location of other rigs working in the Gulf Shelf.
- Build relations with other operators in the Shelf, like Arena, Cox, and Energy XXI who also support an active drilling program.
- The company that is providing the rig for the project has 1 additional rig at our call
- Other shelf operators understand we would seek the most readily and capable rig to respond and would work with other Operators as needed to make them available.
- The type of rig necessary to drill in water depths of 50' is either an independent leg jackup rig or mat jack-up.
- There are approximately 4 rigs working on the shelf that are available in the Gulf of Mexico fleet.

Any other measures: N/A



SAFETY DATA SHEET

Version

3

CARBO-DRILL™

SECTION 1: Identification of the substance/mixture and of the company/ undertaking

1.1 Product identifier

Product name : CARBO-DRILL™

Product code : 2751DF **Product type** : Liquid.

Other means of : DIESEL OIL-BASED MUD

identification

1.2 Relevant identified uses of the substance or mixture and uses advised against

Recommended use : Drilling Fluid

1.3 Details of the supplier of the safety data sheet

Baker Hughes Badentoy Avenue, **Badentoy Industrial Estate** Portlethen, Aberdeen, AB12 4YB

Tel: +44 (0)1224-720000 Fax: +44 (0)1224-720801

e-mail address of person responsible for this SDS

: bhdfsds@bakerhughes.com

1.4 Emergency telephone number

Supplier

: CHEMTREC Emergency Telephone within UK: 0870 820 0418 Telephone number CHEMTREC Emergency Telephone outside UK: +44 870 820 0418

SECTION 2: Hazards identification

2.1 Classification of the substance or mixture

Product definition : Mixture

Classification according to Regulation (EC) No. 1272/2008 [CLP/GHS]

Flam. Liq. 3, H226 Eye Irrit. 2, H319 Skin Sens. 1, H317 Carc. 2, H351 **STOT RE 2, H373**

2.2 Label elements

Regulation (EC) No. 1272/2008 [CLP]

Hazard pictograms







GHS02 GHS08 GHS07

Signal word Warning

Date of issue/Date of revision : 24 October Date of previous issue : 15 January 2015 Version: 3 1/14 2016

SECTION 2: Hazards identification

Hazard statements

: Mammable liquid and vapour.
Causes serious eye irritation.
May cause an allergic skin reaction.
Suspected of causing cancer.

May cause damage to organs through prolonged or repeated exposure.

Precautionary statements

Prevention

: Øbtain special instructions before use. Wear protective gloves. Wear eye or face protection. Wear protective clothing. Keep away from heat, hot surfaces, sparks, open flames and other ignition sources. No smoking. Use explosion-proof electrical, ventilating, lighting and all material-handling equipment. Do not breathe vapour.

Response : IF ON SKIN (or hair): Take off immediately all contaminated clothing. Rinse skin

with water or shower.

Storage : Keep cool.

Disposal : Dispose of contents and container in accordance with all local, regional, national

and international regulations.

Supplemental label elements

: Not applicable.

Hazardous ingredients

: Fuels, diesel

calcium dihydroxide crystalline silica, respirable powder

Fatty acids, tall-oil, reaction products with fatty acids C16-C18 and C18-unsatd,

branched and linear, diethylenetriamine and citric acid

: P201, P280, P210, P241, P260, P303 + P361 + P353, P235, P501

Precautionary statements

(Code)

Annex XVII - Restrictions on the manufacture, placing on the market and use of certain dangerous substances, mixtures and articles : Not applicable.

2,3 Other hazards

Substance meets the criteria for PBT according to Regulation (EC) No. 1907/2006, Annex XIII

Not applicable.

P: Not available. B: Not available. T: Not available.

Substance meets the criteria for vPvB according to Regulation (EC) No. 1907/2006, Annex XIII

Not applicable.

vP: Not available. vB: Not available.

Other hazards which do not result in classification

: Prolonged or repeated contact may dry skin and cause irritation.

SECTION 3: Composition/information on ingredients

3.2 Mixtures : Mixture

Product/ingredient name	Identifiers	% by weight	Classification Regulation (EC) No. 1272/2008 [CLP]	Туре

Date of issue/Date of revision : 24 October Date of previous issue : 15 January 2015 Version : 3 2/14

SECTION 3: Composition/information on ingredients

OLOTION 5. Composition				1
Fuels, diesel	EC: 269-822-7	≥50 - <75	Carc. 2, H351	[1]
	CAS: 68334-30-5 Index: 649-224-00-6			
barium sulfate	EC: 231-784-4	≥10 - <25	Not classified.	[2]
	CAS: 7727-43-7			
Limestone	EC: 215-279-6	≥10 - <25	Not classified.	[2]
	CAS: 1317-65-3			
calcium chloride	EC: 233-140-8 CAS: 10043-52-4 Index: 017-013-00-2	≥5 - <10	Eye Irrit. 2, H319	[1]
calcium dihydroxide	EC: 215-137-3 CAS: 1305-62-0	≥1 - <3	Skin Irrit. 2, H315 Eye Dam. 1, H318 STOT SE 3, H335	[1] [2]
Quaternary ammonium compounds, bis(hydrogenated tallow alkyl)dimethyl, chlorides, compds. with hectorite	EC: 275-128-5	≥1 - <3	Acute Tox. 4, H302	[1]
·	CAS: 71011-27-3		Acute Tox. 4, H332 Aquatic Chronic 3, H412	
crystalline silica, respirable powder	EC: 238-878-4 CAS: 14808-60-7	≥1 - <3	STOT RE 1, H372 (inhalation)	[1] [2]
Fatty acids, tall-oil, reaction products with fatty acids C16-C18 and C18-unsatd, branched and linear, diethylenetriamine and citric acid	CAS: 1393571-43-1	≥1 - <3	Skin Sens. 1, H317	[1]
			Aquatic Chronic 4, H413	
Hydrocarbons, C11-C14, n-alkanes, isoalkanes, cyclics, <2% aromatics	REACH #: 01-2119456620-43	≥0.3 - <1	Asp. Tox. 1, H304	[1]
aiomatics	EC: 926-141-6 CAS: .64742-47-8 (Outside EU)		EUH066	
			See Section 16 for the full text of the H statements declared above.	

There are no additional ingredients present which, within the current knowledge of the supplier and in the concentrations applicable, are classified as hazardous to health or the environment and hence require reporting in this section.

<u>Type</u>

- [1] Substance classified with a health or environmental hazard
- [2] Substance with a workplace exposure limit
- [3] Substance meets the criteria for PBT according to Regulation (EC) No. 1907/2006, Annex XIII
- [4] Substance meets the criteria for vPvB according to Regulation (EC) No. 1907/2006, Annex XIII
- [5] Substance of equivalent concern

Occupational exposure limits, if available, are listed in Section 8.

Date of issue/Date of revision : 24 October Date of previous issue : 15 January 2015 Version : 3 3/14 2016

SECTION 4: First aid measures

4.1 Description of first aid measures

Eye contact: Immediately flush eyes with plenty of water, occasionally lifting the upper and lower

eyelids. Check for and remove any contact lenses. Get medical attention.

Continue to rinse for at least 15 minutes.

Inhalation : Move exposed person to fresh air. Keep person warm and at rest. If not breathing,

if breathing is irregular or if respiratory arrest occurs, provide artificial respiration or oxygen by trained personnel. It may be dangerous to the person providing aid to give mouth-to-mouth resuscitation. Get medical attention. If unconscious, place in recovery position and get medical attention immediately. Maintain an open airway.

Skin contact: Flush contaminated skin with plenty of water. Remove contaminated clothing and

shoes. Wash contaminated clothing thoroughly with water before removing it, or wear gloves. Continue to rinse for at least 15 minutes. Get medical attention. In the event of any complaints or symptoms, avoid further exposure. Wash clothing

before reuse. Clean shoes thoroughly before reuse.

Ingestion: Wash out mouth with water. If material has been swallowed and the exposed

person is conscious, give small quantities of water to drink. If vomiting occurs, the head should be kept low so that vomit does not enter the lungs. Get medical attention. If unconscious, place in recovery position and get medical attention

immediately. Maintain an open airway.

Protection of first-aiders : No action shall be taken involving any personal risk or without suitable training. It may be dangerous to the person providing aid to give mouth-to-mouth resuscitation.

4.2 Most important symptoms and effects, both acute and delayed

Potential acute health effects

Eye contact : Causes serious eye irritation.

Inhalation : No known significant effects or critical hazards.

Skin contact : May cause an allergic skin reaction.

Ingestion : Fritating to mouth, throat and stomach.

Over-exposure signs/symptoms

Eye contact : Adverse symptoms may include the following: pain or irritation watering redness

Inhalation : No specific data.

Skin contact : Kodverse symptoms may include the following: irritation redness

Ingestion: No specific data.

4.3 Indication of any immediate medical attention and special treatment needed

Notes to medical doctor : No specific treatment. Treat symptomatically. Contact poison treatment specialist

immediately if large quantities have been ingested or inhaled.

Specific treatments: Not available.

SECTION 5: Firefighting measures

5.1 Extinguishing media

Suitable : If necessary Use dry chemical, CO₂, alcohol-resistant foam or water spray (fog).

Use water spray for extinction.

Not suitable : Do not use water jet.

5.2 Special hazards arising from the substance or mixture

Special exposure hazards : Flammable liquid and vapour. In a fire or if heated, a pressure increase will occur

and the container may burst, with the risk of a subsequent explosion. Fire water contaminated with this material must be contained and prevented from being

discharged to any waterway, sewer or drain.

Promptly isolate the scene by removing all persons from the vicinity of the incident if there is a fire. No action shall be taken involving any personal risk or without suitable training. Move containers from fire area if this can be done without risk.

Use water spray to keep fire-exposed containers cool.

Date of issue/Date of revision : 24 October Date of previous issue : 15 January 2015 Version : 3 4/14

SECTION 5: Firefighting measures

Hazardous thermal decomposition products

: Decomposition products may include the following materials:

carbon dioxide carbon monoxide sulfur oxides

halogenated compounds metal oxide/oxides

5.3 Advice for fire-fighters

Special protective equipment for fire-fighters

: Fire-fighters should wear appropriate protective equipment and self-contained breathing apparatus (SCBA) with a full f -piece operated in positive pressure

mode.

Additional information: Not available.

SECTION 6: Accidental release measures

6.1 Personal precautions, protective equipment and emergency procedures

: If specialised clothing is required to deal with the spillage, take note of any information in Section 8 on suitable and unsuitable materials.

6.2 Environmental precautions

A I of spilt material and runoff and contact with soil, waterways, drains and sewers. Inform the relevant authorities if the product has caused environmental pollution (sewers, waterways, soil or air). Water polluting material. May be harmful to the environment if released in large quantities.

6.3 Methods and material for containment and cleaning up

Small spill

: Stop leak if without risk. Move containers from spill area. Dilute with water and mop up if water-soluble or absorb with an inert dry material and place in an appropriate waste disposal container. Use spark-proof tools and explosion-proof equipment. Dispose of via a licensed waste disposal contractor.

Large spill

: Stop leak if without risk. Move containers from spill area. Approach the release from upwind. Prevent entry into sewers, water courses, basements or confined areas. Wash spillages into an effluent treatment plant or proceed as follows. Contain and collect spillage with non-combustible, absorbent material e.g. sand, earth, vermiculite or diatomaceous earth and place in container for disposal according to local regulations. Use spark-proof tools and explosion-proof equipment. Dispose of via a licensed waste disposal contractor. Contaminated absorbent material may pose the same hazard as the spilt product. Note: see Section 1 for emergency contact information and Section 13 for waste disposal.

6.4 Reference to other sections

Note: see section 8 for personal protective equipment and section 13 for waste disposal.

SECTION 7: Handling and storage

7.1 Precautions for safe handling

: Eating, drinking and smoking should be prohibited in areas where this material is handled, stored and processed. Workers should wash hands and face before eating, drinking and smoking. Remove contaminated clothing and protective equipment before entering eating areas. See also Section 8 for additional information on hygiene measures.

7.2 Conditions for safe storage, including any incompatibilities

Storage

: Store in accordance with local regulations. Store in a segregated and approved area. Store in original container protected from direct sunlight in a dry, cool and well-ventilated area, away from incompatible materials (see Section 10) and food and drink. Store in a dry, cool and well-ventilated area, away from incompatible materials (see Section 10). Eliminate all ignition sources. Separate from oxidizing materials. Keep container tightly closed and sealed until ready for use. Containers that have been opened must be carefully resealed and kept upright to prevent leakage. Do not store in unlabelled containers. Use appropriate containment to avoid environmental contamination.

Recommended Packaging materials

: Use original container.

Date of issue/Date of revision : 24 October Date of previous issue : 15 January 2015 Version : 3 5/14

SECTION 7: Handling and storage

7.3 Specific end use(s) : Prilling Fluid

SECTION 8: Exposure controls/personal protection

The information in this section contains generic advice and guidance. Information is provided based on typical anticipated uses of the product. Additional measures might be required for bulk handling or other uses that could significantly increase worker exposure or environmental releases.

8.1 Control parameters

Occupational exposure limits

Product/ingredient name	Exposure limit values
<mark></mark>	EH40/2005 WELs (United Kingdom (UK), 12/2011).
	TWA: 10 mg/m³ 8 hours. Form: inhalable dust
	TWA: 4 mg/m³ 8 hours. Form: respirable dust
Limestone	EH40/2005 WELs (United Kingdom (UK), 12/2011).
	TWA: 10 mg/m³ 8 hours. Form: inhalable dust
	TWA: 4 mg/m³ 8 hours. Form: respirable dust
calcium dihydroxide	EH40/2005 WELs (United Kingdom (UK), 12/2011).
	TWA: 5 mg/m³ 8 hours.
crystalline silica, respirable powder	EH40/2005 WELs (United Kingdom (UK), 12/2011).
	TWA: 0.1 mg/m³ 8 hours. Form: respirable dust

Recommended monitoring procedures

: If this product contains ingredients with exposure limits, personal, workplace atmosphere or biological monitoring may be required to determine the effectiveness of the ventilation or other control measures and/or the necessity to use respiratory protective equipment. Reference should be made to European Standard EN 689 for methods for the assessment of exposure by inhalation to chemical agents and national guidance documents for methods for the determination of hazardous substances.

DNELs/DMELs

No DNELs/DMELs available.

PNECs

No PNECs available

8.2 Exposure controls

Occupational exposure controls

: Use only with adequate ventilation. Use process enclosures, local exhaust ventilation or other engineering controls to keep worker exposure to airborne contaminants below any recommended or statutory limits. The engineering controls also need to keep gas, vapour or dust concentrations below any lower explosive limits. Use explosion-proof ventilation equipment.

Individual protection measures

Hygiene measures

: Wash hands, forearms and face thoroughly after handling chemical products, before eating, smoking and using the lavatory and at the end of the working period. Appropriate techniques should be used to remove potentially contaminated clothing. Contaminated work clothing should not be allowed out of the workplace. Wash contaminated clothing before reusing. Ensure that eyewash stations and safety showers are close to the workstation location.

Respiratory protection

Use a properly fitted, air-purifying or air-fed respirator complying with an approved standard if a risk assessment indicates this is necessary. Respirator selection must be based on known or anticipated exposure levels, the hazards of the product and the safe working limits of the selected respirator.

Hand protection

Ehemical-resistant, impervious gloves complying with an approved standard should be worn at all times when handling chemical products if a risk assessment indicates this is necessary. Wear suitable gloves tested to EN374.

Eye protection

: Safety eyewear complying with an approved standard should be used when a risk assessment indicates this is necessary to avoid exposure to liquid splashes, mists, gases or dusts.

Date of issue/Date of revision : 24 October Date of previous issue : 15 January 2015 Version : 3 6/14 2016

SECTION 8: Exposure controls/personal protection

Skin protection

: Personal protective equipment f the body should be selected based on the task being performed and the risks involved and should be approved by a specialist before handling this product.

Environmental exposure controls

Emissions from ventilation or work process equipment should be checked to ensure they comply with the requirements of environmental protection legislation. In some cases, fume scrubbers, filters or engineering modifications to the process equipment will be necessary to reduce emissions to acceptable levels.

SECTION 9: Physical and chemical properties

9.1 Information on basic physical and chemical properties

Physical state : Liquid.
Colour : Brown.

Odour threshold : Hydrocarbon.
Odour threshold : Not available.
pH : Not available.
Initial boiling point and : Not available.

Initial boiling point and boiling range

Melting point/freezing

point

: Not available.

Flammability (solid, gas) : May be combustible at high temperature.

Flash point : Closed cup: 55 to 60°C (131 to 140°F) [PMCC]

Explosive properties : Not available.

Upper/lower flammability or explosive limits : Lower: 1% Upper: 6%

Oxidising properties : Not available.

Vapour pressure : Not available.

Density : 0.8 to 1.1 g/cm³

Relative density : Not available.

Solubility : Insoluble in the following materials: cold water.

Partition coefficient: n-

octanol/water

: Not available.

Viscosity : Not available.
Vapour density : Not available.
Evaporation rate (butyl : Not available.

acetate = 1)

Decomposition temperature

: Not available.

Auto-ignition temperature : 220°C (428°F)

9.2 Other information

Pour point : Not available.

SECTION 10: Stability and reactivity

10.1 Reactivity

: No specific test data related to reactivity available for this product or its ingredients.

10.2 Chemical stability

: The product is stable.

10.3 Possibility of hazardous reactions

: Under normal conditions of storage and use, hazardous reactions will not occur.

10.4 Conditions to avoid

: Avoid all possible sources of ignition (spark or flame). Do not pressurise, cut, weld, braze, solder, drill, grind or expose containers to heat or sources of ignition.

10.5 Incompatible materials

: Reactive or incompatible with the following materials: oxidizing materials

Date of issue/Date of revision : 24 October Date of previous issue : 15 January 2015 Version : 3 7/14

Conforms to Regulation (EC) No. 1907/2006 (REACH), Annex II, as amended by Regulation (EU) No. 830/2015 - United Kingdom (UK)

CARBO-DRILL™

SECTION 10: Stability and reactivity

10.6 Hazardous decomposition products

: Under normal conditions of storage and use, hazardous decomposition products should not be produced.

SECTION 11: Toxicological information

11.1 Information on toxicological effects

Acute toxicity

Product/ingredient name	Result	Species	Dose	Exposure
Fuels, diesel	LD50 Oral	Rat	7500 mg/kg	-
calcium chloride	LD50 Oral	Rat	1 g/kg	=
calcium dihydroxide	LD50 Oral	Rat	7340 mg/kg	-

Conclusion/Summary: Not available.

Acute toxicity estimates

Route	ATE value	
Ø ral	28338.7 mg/kg	
Inhalation (dusts and mists)	85.02 mg/l	

Irritation/Corrosion

Conclusion/Summary : Not available.

Conclusion/Summary : Not available.

Mutagenicity

Conclusion/Summary: Not available.

Carcinogenicity

Conclusion/Summary : Not available.

Reproductive toxicity

Conclusion/Summary: Not available.

Teratogenicity

Conclusion/Summary : Not available.

Specific target organ toxicity (single exposure)

Product/ingredient name	Category	Route of exposure	Target organs
zalcium dihydroxide	Category 3		Respiratory tract irritation

Specific target organ toxicity (repeated exposure)

Product/ingredient name	Category	Route of exposure	Target organs
vystalline silica, respirable powder	Category 1	Inhalation	Not determined

Aspiration hazard

Product/ingredient name	Result	
√ydrocarbons, C11-C14, n-alkanes, isoalkanes, cyclics, <2% aromatics	ASPIRATION HAZARD - Category 1	

Information on the likely routes of exposure

: Not available.

Potential acute health effects

Inhalation : No known significant effects or critical hazards.

Ingestion: Irritating to mouth, throat and stomach.Skin contact: May cause an allergic skin reaction.

Eye contact : Causes serious eye irritation.

Date of issue/Date of revision : 24 October Date of previous issue :15 January 2015 Version :3 8/14

2016

SECTION 11: Toxicological information

Symptoms related to the physical, chemical and toxicological characteristics

Inhalation: No specific data.Ingestion: No specific data.

Skin contact: Adverse symptoms may include the following: irritation redness

Eye contact: Adverse symptoms may include the following: pain or irritation watering redness

Delayed and immediate effects and also chronic effects from short and long term exposure

Short term exposure

Potential immediate

: Not available.

effects

Potential delayed effects : Not available.

Long term exposure

Potential immediate : Not available.

effects

Potential delayed effects : Not available.

Potential chronic health effects

Conclusion/Summary: Not available.

General : May cause damage to organs through prolonged or repeated exposure. Once

sensitized, a severe allergic reaction may occur when subsequently exposed to very

low levels.

Carcinogenicity : Suspected of causing cancer. Risk of cancer depends on duration and level of

exposure.

Mutagenicity: No known significant effects or critical hazards.Teratogenicity: No known significant effects or critical hazards.Developmental effects: No known significant effects or critical hazards.Fertility effects: No known significant effects or critical hazards.

Interactive effects : Not available.

Other information : Not available.

SECTION 12: Ecological information

12.1 Toxicity : Water polluting material. May be harmful to the environment if released in large quantities.

Product/ingredient name	Result	Species	Exposure
calcium chloride	Acute EC50 3130000 μg/l Fresh water Acute EC50 52000 μg/l Fresh water Acute LC50 270 mg/l Marine water	Algae - Navicula seminulum Daphnia - Daphnia magna Crustaceans - Americamysis bahia	96 hours 48 hours 48 hours
calcium dihydroxide	Acute LC50 2110 mg/l Fresh water Acute LC50 112.89 ppm Marine water Acute LC50 457 mg/l Marine water Acute LC50 160 ppm Fresh water Chronic LOEL 125 ppm Marine water	Fish - Pimephales promelas Crustaceans - Mysidopsis juniae Fish - Gasterosteus aculeatus Fish - Gambusia affinis - Adult Echinodermata - Lytechinus variegatus	96 hours 96 hours 96 hours 96 hours
	Chronic NOEC 62.5 ppm Marine water	Echinodermata - Lytechinus variegatus	-

Conclusion/Summary : Not available.

12.2 Persistence and degradability

Conclusion/Summary: Not available.

12.3 Bioaccumulative potential

Date of issue/Date of revision : 24 October Date of previous issue : 15 January 2015 Version : 3 9/14

SECTION 12: Ecological information

Not available.

12.4 Mobility in soil : Not available.

12.5 Result T and vPvB assessment
PBT : Not applicable.

P: Not available. B: Not available. T: Not available.

vPvB : Not applicable.

vP: Not available. vB: Not available.

12.6 Other adverse effects : No known significant effects or critical hazards.

SECTION 13: Disposal considerations

The information in this section contains generic advice and guidance. The list of Identified Uses in Section 1 should be consulted for any available use-specific information provided in the Exposure Scenario(s).

13.1 Waste treatment methods

Product

Methods of disposal

: The generation of waste should be avoided or minimised wherever possible. Empty containers or liners may retain some product residues. This material and its container must be disposed of in a safe way. Dispose of surplus and non-recyclable products via a licensed waste disposal contractor. Disposal of this product, solutions and any by-products should at all times comply with the requirements of environmental protection and waste disposal legislation and any regional local authority requirements. Avoid dispersal of spilt material and runoff and contact with soil, waterways, drains and sewers.

Hazardous waste

<u>Packaging</u>

Methods of disposal

: The classification of the product may meet the criteria for a hazardous waste.

: The generation of waste should be avoided or minimised wherever possible. Waste packaging should be recycled. Incineration or landfill should only be considered when recycling is not feasible.

13.2 Additional information Special precautions

: This material and its container must be disposed of in a safe way. Care should be taken when handling emptied containers that have not been cleaned or rinsed out. Empty containers or liners may retain some product residues. Vapour from product residues may create a highly flammable or explosive atmosphere inside the container. Do not cut, weld or grind used containers unless they have been cleaned thoroughly internally. Avoid dispersal of spilt material and runoff and contact with soil, waterways, drains and sewers.

SECTION 14: Transport information

International transport regulations

Regulatory information			14.3 Transport hazard class(es)	14.4 PG*	Label
ADR/RID Class	UN1993	FLAMMABLE LIQUID, N.O.S. (contains diesel)	3	III	
ADN Class	UN1993	FLAMMABLE LIQUID, N.O.S. (contains diesel)	3	III	

Date of issue/Date of revision : 24 October Date of previous issue : 15 January 2015 Version : 3 10/14

Conforms to Regulation (EC) No. 1907/2006 (REACH), Annex II, as amended by Regulation (EU) No. 830/2015 -**United Kingdom (UK)**

CARBO-DRILL™							
SECTION 14: Transport information							
IMDG Class	UN1993	FLAMMABLE LIQUID, N.O.S. (contains diesel)	3	III	***		
IATA Class	UN1993	FLAMMABLE LIQUID, N.O.S. (contains diesel)	3	III			

PG*: Packing group

Regulatory information	14.5 Environmental hazards	Additional information
ADR/RID Class	₩o.	Special provisions 640 (E) Tunnel code (D/E) Hazchem code 3Y
ADN Class	No.	-
IMDG Class	No.	
IATA Class	No.	

user

14.6 Special precautions for : Transport within user's premises: always transport in closed containers that are upright and secure. Ensure that persons transporting the product know what to do in the event of an accident or spillage.

14.7 Transport in bulk according to Annex II of MARPOL 73/78 and the IBC Code

: Not available.

SECTION 15: Regulatory information

15.1 Safety, health and environmental regulations/legislation specific for the substance or mixture EU Regulation (EC) No. 1907/2006 (REACH)

Annex XIV - List of substances subject to authorisation

Annex XIV

None of the components are listed.

Substances of very high concern

None of the components are listed.

Annex XVII - Restrictions : Not applicable.

on the manufacture, placing on the market and use of certain dangerous substances, mixtures and articles

Other EU regulations

Europe inventory : Not determined.

Date of issue/Date of revision : 24 October Date of previous issue : 15 January 2015 Version :3 11/14 2016

Conforms to Regulation (EC) No. 1907/2006 (REACH), Annex II, as amended by Regulation (EU) No. 830/2015 -**United Kingdom (UK)**

CARBO-DRILL™

SECTION 15: Regulatory information

Black List Chemicals

(76/464/EEC)

: Not listed

Priority List Chemicals

: Not listed

(793/93/EEC)

Seveso Directive

This product is controlled under the Seveso Directive.

Named substances

Name

Petroleum products and alternative fuels (a) gasolines and naphthas, (b) kerosenes (including jet fuels), (c) gas oils (including diesel fuels, home heating oils and gas oil blending streams) (d) heavy fuel oils (e) alternative fuels serving the same purposes and with similar properties as regards flammability and environmental hazards as the products referred to in points (a) to (d)

Danger criteria

Category

₱5c: Flammable liquids 2 and 3 not falling under P5a or P5b

International regulations

Chemical Weapon Convention List Schedules I, II & III Chemicals

Not listed.

Montreal Protocol (Annexes A, B, C, E)

Not listed

Stockholm Convention on Persistent Organic Pollutants

Not listed.

Rotterdam Convention on Prior Inform Consent (PIC)

Not listed.

UNECE Aarhus Protocol on POPs and Heavy Metals

Not listed.

15.2 Chemical Safety

Assessment

: This product contains substances for which Chemical Safety Assessments are still

required.

SECTION 16: Other information

16.1 Revision comments : Not available.

Indicates information that has changed from previously issued version.

16.2 Abbreviations and

acronyms

: ATE = Acute Toxicity Estimate

CLP = Classification, Labelling and Packaging Regulation [Regulation (EC) No.

1272/2008]

DNEL = Derived No Effect Level

EUH statement = CLP-specific Hazard statement PNEC = Predicted No Effect Concentration RRN = REACH Registration Number

Not available.

16.3 Key literature references and sources for

16.4 Classification according to Regulation (EC) No. 1272/2008 [CLP/GHS]

Date of issue/Date of revision : 24 October Date of previous issue : 15 January 2015 Version: 3 12/14 2016

SECTION 16: Other information

Fam. Liq. 3, H226 Eye Irrit. 2, H319 Skin Sens. 1, H317 Carc. 2, H351 **STOT RE 2, H373**

Procedure used to derive the classification according to Regulation (EC) No. 1272/2008 ICL P/GHS1

Procedure used to derive the o	classification according to	Regulation (EC) No. 1272/2008 [CLP/GHS]	
Classifica	ation	Justification	
Fam. Liq. 3, H226 Eye Irrit. 2, H319 Skin Sens. 1, H317 Carc. 2, H351 STOT RE 2, H373		On basis of test data Calculation method Calculation method Calculation method Calculation method	
16.5 Full text of abbreviated H statements	E F226 H302 H304 H315 H317 H318 H319 H332 H335 H351 H372 (inhalation) H373 H412 H413	Flammable liquid and vapour. Harmful if swallowed. May be fatal if swallowed and enters airways. Causes skin irritation. May cause an allergic skin reaction. Causes serious eye damage. Causes serious eye irritation. Harmful if inhaled. May cause respiratory irritation. Suspected of causing cancer. Causes damage to organs through prolonged or repeated exposure if inhaled. May cause damage to organs through prolonged or repeated exposure if inhaled. May cause damage to organs through prolonged or repeated exposure. Harmful to aquatic life with long lasting effects. May cause long lasting harmful effects to aquatic life.	
Full text of classifications [CLP/GHS]	Acute Tox. 4, H302 Acute Tox. 4, H332 Aquatic Chronic 3, H412 Aquatic Chronic 4, H413 Asp. Tox. 1, H304 Carc. 2, H351 EUH066 Eye Dam. 1, H318 Eye Irrit. 2, H319 Flam. Liq. 3, H226 Skin Irrit. 2, H315 Skin Sens. 1, H317 STOT RE 1, H372 (inhalation) STOT RE 2, H373 STOT SE 3, H335	ACUTE TOXICITY (oral) - Category 4 ACUTE TOXICITY (inhalation) - Category 4 LONG-TERM AQUATIC HAZARD - Category 3 LONG-TERM AQUATIC HAZARD - Category 4 ASPIRATION HAZARD - Category 1 CARCINOGENICITY - Category 2 Repeated exposure may cause skin dryness or cracking. SERIOUS EYE DAMAGE/ EYE IRRITATION - Category 1 SERIOUS EYE DAMAGE/ EYE IRRITATION - Category 2 FLAMMABLE LIQUIDS - Category 3 SKIN CORROSION/IRRITATION - Category 2 SKIN SENSITIZATION - Category 1 SPECIFIC TARGET ORGAN TOXICITY (REPEATED EXPOSURE) (inhalation) - Category 1 SPECIFIC TARGET ORGAN TOXICITY (REPEATED EXPOSURE) - Category 2 SPECIFIC TARGET ORGAN TOXICITY (SINGLE EXPOSURE) (Respiratory tract irritation) - Category 3	
16.6 Training advice 16.7 Further information	: Not available.	· · · · · · · · · · · · · · · · · · ·	

Date of issue/ Date of

revision

: 24 October 2016

Date of previous issue : 15 January 2015

Version : 3

Disclaimer

Date of issue/Date of revision : 24 October Date of previous issue : 15 January 2015 Version :3 13/14 2016

Conforms to Regulation (EC) No. 1907/2006 (REACH), Annex II, as amended by Regulation (EU) No. 830/2015 - United Kingdom (UK)

CARBO-DRILL™

SECTION 16: Other information

This information relates only to the specific material designated and may not be valid for such material used in combination with any other materials or in any process. Such information is, to the best of the company's knowledge and belief, accurate and reliable as of the date indicated. However, no warranty guarantee or representation is made to its accuracy, reliability or completeness. It is the user's responsibility to satisfy himself as to the suitability of such information for his own particular use.

Date of issue/Date of revision : 24 October Date of previous issue : 15 January 2015 Version : 3 14/14 2016

SECTION 3 GEOLOGICAL AND GEOPHYSICAL INFORMATION

3.1 GEOLOGICAL DESCRIPTION

Proprietary Information

3.2 STRUCTURE CONTOUR MAPS

Proprietary Information

3.3 INTERPRETED SEISMIC LINES

Proprietary Information

3.4 GEOLOGICAL STRUCTURE CROSS-SECTIONS

Proprietary Information

3.5 SHALLOW HAZARDS REPORT

The proposed operations will be conducted from a previously approved surface location as provided for in DOCD Control No. R-6086; therefore, in accordance with NTL No. 2008-G05, "Shallow Hazards Program," a shallow hazards report is not provided.

3.6 SHALLOW HAZARDS ASSESSMENT

The proposed operations will be conducted from a previously approved surface location; therefore, in accordance with NTL No. 2008-G05, "Shallow Hazards Program," a site-specific shallow hazards assessment is not provided.

3.7 HIGH-RESOLUTION SEISMIC LINES

Proprietary Information

3.8 STRATIGRAPHIC COLUMN

Proprietary Information

3.9 TIME VS DEPTH TABLES

Proprietary Information

SECTION 4 HYDROGEN SULFIDE INFORMATION

4.1 CONCENTRATION

Cantium anticipates encountering 0 ppm H₂S during the proposed operations.

4.2 CLASSIFICATION

In accordance with Title 30 CFR 250.490(c), Cantium requests that the area of proposed operations be classified by the BOEM as H₂S absent.

4.3 H₂S CONTINGENCY PLAN

An H₂S Contingency Plan is not required for the activities proposed in this plan.

4.4 MODELING REPORT

Modeling reports are not required for the activities proposed in this plan.

SECTION 5 MINERAL RESOURCE CONSERVATION INFORMATION

5.1 TECHNOLOGY & RESERVOIR ENGINEERING PRACTICES AND PROCEDURES

Proprietary Information

5.2 TECHNOLOGY AND RECOVERY PRACTICES AND PROCEDURES

Proprietary Information

5.3 RESERVOIR DEVELOPMENT

Proprietary Information

SECTION 6 BIOLOGICAL, PHYSICAL AND SOCIOECONOMIC INFORMATION

6.1 DEEPWATER BENTHIC COMMUNITIES

Activities proposed in this DOCD are in water depths less than 300 meters (984 feet); therefore, information as outlined in Attachment A of NTL No. 2009-G40, "Deepwater Benthic Communities," is not provided.

6.2 TOPOGRAPHIC FEATURES (BANKS)

Activities proposed in this DOCD do not fall within 305 meters (1000 feet) of a topographic "No Activity Zone;" therefore, no map is required per NTL No. 2009-G39, "Biologically Sensitive Underwater Features and Areas."

6.3 TOPOGRAPHIC FEATURES STATEMENT (SHUNTING)

Activities proposed under this DOCD will be conducted outside all Topographic Feature Protective Zones; therefore, shunting of drill cuttings and drilling fluids is not required per NTL No. 2009-G39, "Biologically Sensitive Underwater Features and Areas."

6.4 LIVE-BOTTOMS (PINNACLE TREND FEATURES)

South Timbalier Block 23 is not located within 61 meters (200 feet) of any pinnacle trend feature; therefore, a separate bathymetric map is not required per NTL No. 2009-G39, "Biologically Sensitive Underwater Features and Areas."

6.5 LIVE BOTTOMS (LOW RELIEF)

South Timbalier Block 23 is not located within 30 meters (100 feet) of any live bottom (low relief) feature with vertical relief equal to or greater than 8 feet; therefore, live bottom (low relief) maps are not required per NTL No. 2009-G39, "Biologically Sensitive Underwater Features and Areas."

6.6 POTENTIALLY SENSITIVE BIOLOGICAL FEATURES

South Timbalier Block 23 is not located within 30 meters (100 feet) of potentially sensitive biological features. In accordance with NTL No. 2009-G39, "Biologically Sensitive Underwater Features and Areas," biologically sensitive area maps are not required.

6.7 THREATENED AND ENDANGERED SPECIES, CRITICAL HABITAT AND MARINE MAMMAL INFORMATION

The federally listed endangered and threatened species potentially occurring in the lease area and along the Gulf Coast are provided in the table below.

Species	Scientific Name	Status	Potentia	I Presence	Critical Habitat		
			Lease Area	Coastal	Designated in the Gulf of Mexico		
Marine Mammals							
Manatee, West	Trichechus manatus	Т		X	Florida (peninsular)		
Indian	latirostris						
Whale, Blue	Balaenoptera masculus	E	X		None		
Whale, Bryde's	Balaenoptera edeni	E	Χ		None		
Whale, Fin	Balaenoptera physalus	E	X		None		
Whale, Humpback	Megaptera novaeangliae	E	X		None		
Whale, North	Eubalaena glacialis	E	X		None		
Atlantic Right							
Whale, Sei	Balaenopiera borealis	E	X		None		
Whale, Sperm	Physeter catodon	E	Х		None		
	(=macrocephalus)						
Terrestrial Mamma	nis	•					
Mouse, Beach	Peromyscus polionotus	E	-	X	Alabama, Florida		
(Alabama,					(panhandle) beaches		
Choctawatchee,							
Perdido Key, St.							
Andrew)							
Birds							
Plover, Piping	Charadrius melodus	T	-	Х	Coastal Texas, Louisiana		
					Mississippi, Alabama and		
					Florida (panhandle)		
Crane, Whooping	Grus Americana	Е	-	Х	Coastal Texas		
Mississippi	Grus Canadensis pulla	Е	-	Х	Coastal Mississippi		
sandhill crane							
Eskimo curlew	Numenius borealis	Е	-	Х	None		
Northern	Falco femoralis	Е	-	Х	None		
Aplomado Falcon	septentrionalis						
Red Knot	Calidris canutus rufa	Т	-	Х	None		
Wood stork	Mycteria americana	Т	-	Х	None		
Reptiles				I.			
Sea Turtle, Green	Chelonia mydas	Т	Х	Х	None		
	, , , , , , , , , , , , , , , , , , , ,						
Sea Turtle,	Eretmochelys imbricata	E	Х	Х	None		
Hawksbill							
Sea Turtle,	Lepidochelys kempli	E	Х	Х	None		
Kemp's Ridley							
Sea Turtle,	Dermochelys coriacea	Е	Х	Х	None		
Leatherback							
Sea Turtle,	Caretta caretta	Т	Х	Х	Texas, Louisiana,		
Loggerhead					Mississippi, Alabama,		
					Florida		
Fish							
Sturgeon, Gulf	Acipenser oxyrinchus	Т	Х	Х	Coastal Louisiana,		

Species	Scientific Name	Status	Potentia	I Presence	Critical Habitat	
			Lease Area	Coastal	Designated in the Gulf of Mexico	
	(=oxyrhynchus) desotoi				Mississippi, Alabama and Florida (panhandle)	
Oceanic Whitetip Shark	Carcharhinus longimanus	E	Х	-	None	
Smalltooth Sawfish	Pristis pectinata	E	-	Х	None	
Nassau Grouper	Epinephelus striatus	Т	-	X	None	
Giant Manta Ray	Manta birostris	Е	X	-	None	
Corals						
Coral, Elkhorn	Acopora palmate	Т	X**	Х	Florida Keys and Dry Tortugas	
Coral, Staghorn	Acopora cervicornis	Т	-	Х	Florida	
Boulder Star Coral	Orbicella franksi	Т	Χ	Х	None	
Lobed Star Coral	Orbicella annularis	Т	Χ	Х	None	
Mountainous Star Coral	Orbicella faveolata	Т	Х	Х	None	
Rough Cactus Coral	Mycetophyllia ferox	Т	-	Х	None	

Abbreviations: E = Endangered; T = Threatened

6.8 ARCHAEOLOGICAL REPORT

The proposed operations will be conducted from a previously approved surface location; therefore, in accordance with NTL No. 2005-G07, "Archaeological Resource Surveys and Reports," and NTL No. 2011-JOINT-G01, "Revisions to the List of OCS Lease Blocks Requiring Archaeological Resource Surveys and Reports," an archaeological resource survey report is not provided.

6.9 AIR AND WATER QUALITY INFORMATION

Air and water quality information is not required to be included in this plan per NTL No. 2008-G04, "Information Requirements for Exploration Plans and Development Operations Coordination Documents."

6.10 SOCIOECONOMIC INFORMATION

Socioeconomic information is not required to be included in this plan per NTL No. 2008-G04, "Information Requirements for Exploration Plans and Development Operations Coordination Documents."

^{*} The Blue, Fin, Humpback, North Atlantic Right, and Sei Whales are rare or extralimital in the Gulf of Mexico and are unlikely to be present in the lease area.

** According to the 2017 EIS, Elkhorn Coral, while uncommon, has been found in the Flower Garden Banks. (BOEM 2017-009)

SECTION 7 WASTES AND DISCHARGES INFORMATION

7.1 PROJECTED GENERATED WASTES

"Wastes You Will Generate, Treat and Downhole Dispose or Discharge to the Gulf of Mexico" is included as **Attachment 7-A.**

7.2 MODELING REPORT

Modeling reports are not required for the activities proposed in this plan.

ATTACHMENT 7-A WASTE ESTIMATED TO BE GENERATED, TREATED AND/OR DOWNHOLE DISPOSED OR DISCHARGED TO THE GOM

Please specify if the amount reported is a total or per well amount and be sure to include appropriate units.

Projected generated waste			Projected ocean	Projecto Downho Dispos	
Type of Waste	Composition	Projected Amount	Discharge rate	Discharge Method	Answer y
Il drilling occur ? If yes, you should list muds and		r rojoutou rumount	District go rate	Discharge metrica	
Water-based drilling fluid	Spud Mud, Low-solids non dispersed water-based	4,500 bbls/well	24,000 bbls/day/well	discharged overboard	no
Cuttings wetted with water-based fluid	Cuttings gerneated while using water-based fluid	1,500 bbls/well	680 bbls/day/well	discharged overboard	no
Synthetic based drilling fluid	NA	NA	NA	NA	no
Cuttings wetted with synthetic-based fluid	NA	NA	NA	NA	no
II humans be there? If yes, expect conventional wa	ıste				_
Domestic waste	Grey water from living quarters	30,000 bbls/well	10 bbls/hr/well	discharged overboard	no
Sanitary waste	Black water from living quarters	3,000 bbls/well	1 bbl/hr/well	treated and discharged overboard	no
there a deck? If yes, there will be Deck Drainage					
Deck Drainage	Rain	15,000 bbls/well	100 bbls/hr/well	discharged overboard	no
Il you conduct well treatment, completion, or work	over?				
Well treatment fluids	NA	NA	NA	NA	NA
Well completion fluids Workover fluids	NA NA	NA NA	NA NA	NA NA	NA NA
scellaneous discharges. If yes, only fill in those as		44.000	AE hha /h maall	dia ah ayaa dayyaybaa ad	
Desalinization unit discharge Blowout prevent fluid	Super Saturated Seawater water based hydraulic fluid	44,000 bbl/well 750 bbl/well	15 bbls/hrwell 0.25 bbls/hr/well	discharged overboard discharged overboard	no no
Ballast water	Potable water	10,000 bbl/well	1,000 bbls/hr/well	discharged overboard	no
Bilge water	Seawater	10,000 bbls/well	1000 bbls/hr/well	discharged overboard	no
Excess cement at seafloor	Class H Cement	500 bbls/well	10 bbls/hr/well	discharged overboard	no
Fire water	Seawater	12,500 bbls/well	0.25 bbls/hr/well	discharged overboard	no
Cooling water	Seawater	300,000 bbls/well	100 bbls/hr/well	discharged overboard	no
II you produce hydrocarbons? If yes fill in for prod	uced water.				
Produced water	NA	NA	NA	NA	NA
ease enter individual or general to indicate which OTE: If you will not have a type of waste for the activity			General NOTE: All discharged wa comply with the requirem	stes should ents of the NPDES permit.	-

SECTION 8 AIR EMISSIONS INFORMATION

8.1 EMISSIONS WORKSHEETS AND SCREENING QUESTIONS

Screen Questions for DOCD's	Yes	No
Is any calculated Complex Total (CT) Emission amount (tons) associated with your proposed development activities more than 90% of the amounts calculated using the following formulas: $CT = 3400D^{2/3}$ for CO, and $CT = 33.3D$ for the other air pollutants (where D = distance to shore in miles)?		X
Do your emission calculations include any emission reduction measures or modified emission factors?		Х
Does or will the facility complex associated with your proposed development and production activities process production from eight or more wells?		Х
Do you expect to encounter H ₂ S at concentrations greater than 20 parts per million (ppm)?		Х
Do you propose to flare or vent natural gas for more than 48 continuous hours from any proposed well?		Х
Do you propose to burn produced hydrocarbon liquids?		Х
Are your proposed development and production activities located within 25 miles (40 kilometers) from shore?	Х	
Are your proposed development and production activities located within 124 miles (200 kilometers) of the Breton Wilderness Area?	Х	

8.2 SUMMARY INFORMATION

There are activities co-located with the proposed activities; however, the Plan Emissions and the Total Complex Emissions are the same. Included as **Attachment 8-A** are Air Emission Worksheets showing the emissions calculations for the activities.

Air emission worksheets have been prepared utilizing historical fuel usage for Enterprise 205 with a 25% safety factor added. An equivalent jack-up rig may be utilized but the air emissions will be equal to, or less than, the calculated plan emission amounts shown on the following pages.

This information was calculated by: Dena Rodriguez

(281) 578-3388

dena.rodriquez@jccteam.com

DOCD/DPP - AIR QUALITY

OMB Control No. 1010-0151 OMB Approval Expires: 08/31/2023

COMPANY	Cantium, LLC
AREA	South Timbalier
BLOCK	23
LEASE	OCS 00386
FACILITY	SJ Platform
WELL	SJ026
COMPANY CONTACT	Dena Rodriguez
TELEPHONE NO.	281-578-3388
	Drill, complete, test and place two wells on production utilizing Enterprise 205 or equivalent jackup MODU - 2022; Includes emissions for future operations on Well Nos. SJ025, SJ026, SJ027 including contingency drilling days each year for maintenance, workovers, recompletions, sidetracks, interventions and abandonment activities - 2023-2032; Enterprise 205 historical fuel usage used;
REMARKS	No equipment on platform

LEASE TER	LEASE TERM PIPELINE CONSTRUCTION INFORMATION:							
YEAR	NUMBER OF	TOTAL NUMBER OF CONSTRUCTION DAYS						
	PIPELINES							
2022	N/A	N/A						
2023								
2024								
2025								
2026								
2027								
2028								
2029								
2030								
2031								

AIR EMISSIONS COMPUTATION FACTORS

Fuel Usage Conversion Factors	Natural Gas Turbines		Natural Gas Engines		Diesel Recip. Engine		Diesel Turbines				
	SCF/hp-hr	9.524			SCF/hp-hr	7.143	GAL/hp-hr	0.0514	GAL/hp-hr	0.0514	

Equipment/Emission Factors	units	TSP	PM10	PM2.5	SOx	NOx	VOC	Pb	CO	NH3	REF.	DATE	Reference Links
Natural Gas Turbine	g/hp-hr		0.0086	0.0086	0.0026	1.4515	0.0095	N/A	0.3719	N/A	AP42 3.1-1& 3.1-2a	4/00	https://www3.epa.gov/ttnchie1/ap42/ch03/final/c03s01.pdf
RECIP. 2 Cycle Lean Natural Gas	g/hp-hr		0.1293	0.1293	0.0020	6.5998	0.4082	N/A	1.2009	N/A	AP42 3.2-1	7/00	https://www3.epa.gov/ttn/chief/ap42/ch03/final/c03s02.pdf
RECIP. 4 Cycle Lean Natural Gas	g/hp-hr		0.0002	0.0002	0.0020	2.8814	0.4014	N/A	1.8949	N/A	AP42 3.2-2	7/00	https://www3.epa.gov/ttn/chief/ap42/ch03/final/c03s02.pdf
RECIP. 4 Cycle Rich Natural Gas	g/hp-hr		0.0323	0.0323	0.0020	7.7224	0.1021	N/A	11.9408	N/A	AP42 3.2-3	7/00	https://www3.epa.gov/ttn/chief/ap42/ch03/final/c03s02.pdf
Diesel Recip. < 600 hp	g/hp-hr	1	1	1	0.0279	14.1	1.04	N/A	3.03	N/A	AP42 3.3-1	10/96	https://www3.epa.gov/ttnchie1/ap42/ch03/final/c03s03.pdf
Diesel Recip. > 600 hp	g/hp-hr	0.32	0.182	0.178	0.0055	10.9	0.29	N/A	2.5	N/A	AP42 3.4-1 & 3.4-2	10/96	https://www3.epa.gov/ttn/chief/ap42/ch03/final/c03s04.pdf
Diesel Boiler	lbs/bbl	0.0840	0.0420	0.0105	0.0089	1.0080	0.0084	5.14E-05	0.2100	0.0336	AP42 1.3-6; Pb and NH3: WebFIRE (08/2018)	9/98 and 5/10	https://cfpub.epa.gov/webfire/
Diesel Turbine	g/hp-hr	0.0381	0.0137	0.0137	0.0048	2.7941	0.0013	4.45E-05	0.0105	N/A	AP42 3.1-1 & 3.1-2a	4/00	https://www3.epa.gov/ttnchie1/ap42/ch03/final/c03s01.pdf
Dual Fuel Turbine	g/hp-hr	0.0381	0.0137	0.0137	0.0048	2.7941	0.0095	4.45E-05	0.3719	0.0000	AP42 3.1-1& 3.1-2a; AP42 3.1-1 & 3.1-2a	4/00	https://cfpub.epa.gov/webfire/
Vessels – Propulsion	g/hp-hr	0.320	0.1931	0.1873	0.0047	7.6669	0.2204	2.24E-05	1.2025	0.0022	USEPA 2017 NEI;TSP refer to Diesel Recip. > 600 hp reference	3/19	
Vessels - Drilling Prime Engine, Auxiliary	g/hp-hr	0.320	0.1931	0.1873	0.0047	7.6669	0.2204	2.24E-05	1.2025	0.0022	USEPA 2017 NEI;TSP refer to Diesel Recip. > 600 hp reference	3/19	https://www.epa.gov/air-emissions-inventories/2017-national-emissions-
Vessels – Diesel Boiler	g/hp-hr	0.0466	0.1491	0.1417	0.4400	1.4914	0.0820	3.73E-05	0.1491	0.0003	USEPA 2017 NEI;TSP (units converted) refer to Diesel Boiler Reference	3/19	inventory-nei-data
Vessels – Well Stimulation	g/hp-hr	0.320	0.1931	0.1873	0.0047	7.6669	0.2204	2.24E-05	1.2025	0.0022	USEPA 2017 NEI;TSP refer to Diesel Recip. > 600 hp reference	3/19	
Natural Gas Heater/Boiler/Burner	lbs/MMscf	7.60	1.90	1.90	0.60	190.00	5.50	5.00E-04	84.00	3.2	AP42 1.4-1 & 1.4-2; Pb and NH3: WebFIRE (08/2018)	7/98 and 8/18	https://www3.epa.gov/trichie1/ap42/chU1/final/cU1sU4.pdf
Combustion Flare (no smoke)	lbs/MMscf	0.00	0.00	0.00	0.57	71.40	35.93	N/A	325.5	N/A	AP42 13.5-1, 13.5-2	2/18	
Combustion Flare (light smoke)	lbs/MMscf	2.10	2.10	2.10	0.57	71.40	35.93	N/A	325.5	N/A	AP42 13.5-1, 13.5-2	2/18	https://www3.epa.gov/ttn/chief/ap42/ch13/final/C13S05_02-05-18.pdf
Combustion Flare (medium smoke)	lbs/MMscf	10.50	10.50	10.50	0.57	71.40	35.93	N/A	325.5	N/A	AP42 13.5-1, 13.5-2	2/18	
Combustion Flare (heavy smoke)	lbs/MMscf	21.00	21.00	21.00	0.57	71.40	35.93	N/A	325.5	N/A	AP42 13.5-1, 13.5-2	2/18	
Liquid Flaring	lbs/bbl	0.42	0.0966	0.0651	5.964	0.84	0.01428	5.14E-05	0.21	0.0336	AP42 1.3-1 through 1.3-3 and 1.3-5	5/10	https://www3.epa.gov/ttnchie1/ap42/ch01/final/c01s03.pdf
Storage Tank	tons/yr/tank						4.300				2014 Gulfwide Inventory; Avg emiss (upper bound of 95% CI)	2017	https://www.boem.gov/environment/environmental-studies/2014- qulfwide-emission-inventory
Fugitives	lbs/hr/component						0.0005				API Study	12/93	https://www.apiwebstore.org/publications/item.cgi?9879d38a-8bc0-
rugilives	ibs/m/component						0.0005				API Study	12/93	4abe-bb5c-9b623870125d
Glycol Dehydrator	tons/yr/dehydrator						19.240					2014	https://www.boem.gov/environment/environmental-studies/2011- gulfwide-emission-inventory
					1		19.240				2011 Gulfwide Inventory; Avg emiss (upper bound of 95% CI)		https://www.boem.gov/environment/environmental-studies/2014-
Cold Vent	tons/yr/vent						44.747				2014 Gulfwide Inventory; Avg emiss (upper bound of 95% CI)	2017	gulfwide-emission-inventory
Waste Incinerator	lb/ton		15.0	15.0	2.5	2.0	N/A	N/A	20.0	N/A	AP 42 2.1-12	10/96	https://www3.epa.gov/ttnchie1/ap42/ch02/final/c02s01.pdf
On-Ice – Loader	lbs/gal	0.043	0.043	0.043	0.040	0.604	0.049	N/A	0.130	0.003	USEPA NONROAD2008 model; TSP (units converted) refer to Diesel Recip. <600 reference	2009	
On-Ice – Other Construction Equipment	lbs/gal	0.043	0.043	0.043	0.040	0.604	0.049	N/A	0.130	0.003	USEPA NONROAD2008 model; TSP (units converted) refer to Diesel Recip. <600 reference	2009	
On-Ice – Other Survey Equipment	lbs/gal	0.043	0.043	0.043	0.040	0.604	0.049	N/A	0.130	0.003	USEPA NONROAD2008 model; TSP (units converted) refer to Diesel Recip. <600 reference	2009	
On-Ice – Tractor	lbs/gal	0.043	0.043	0.043	0.040	0.604	0.049	N/A	0.130	0.003	USEPA NONROAD2008 model; TSP (units converted) refer to Diesel Recip. <600 reference	2009	https://www.epa.gov/moves/nonroad2008a-installation-and-updates
On-Ice – Truck (for gravel island)	lbs/gal	0.043	0.043	0.043	0.040	0.604	0.049	N/A	0.130	0.003	USEPA NONROAD2008 model; TSP (units converted) refer to Diesel Recip. <600	2009	1
On-Ice – Truck (for surveys)	lbs/gal	0.043	0.043	0.043	0.040	0.604	0.049	N/A	0.130	0.003	reference USEPA NONROAD2008 model; TSP (units converted) refer to Diesel Recip. <600 reference	2009	1
Man Camp - Operation (max people/day)	tons/person/day		0.0004	0.0004	0.0004	0.006	0.001	N/A	0.001	N/A	BOEM 2014-1001	2014	https://www.boem.gov/sites/default/files/uploadedFiles/BOEM/BOEM_ Newsroom/Library/Publications/2014-1001.pdf
Vessels - Ice Management Diesel	g/hp-hr	0.320	0.1931	0.1873	0.0047	7.6669	0.2204	2.24E-05	1.2025	0.0022	USEPA 2017 NEI;TSP refer to Diesel Recip. > 600 hp reference	3/19	https://www.epa.gov/air-emissions-inventories/2017-national-emissions-
Vessels - Hovercraft Diesel	g/hp-hr	0.320	0.1931	0.1873	0.0047	7.6669	0.2204	2.24E-05	1.2025	0.0022	USEPA 2017 NEI;TSP refer to Diesel Recip. > 600 hp reference	3/19	inventory-nei-data

Sulfur Content Source	Value	Units
Fuel Gas	3.38	ppm
Diesel Fuel	0.0015	% weight
Produced Gas (Flare)	3.38	ppm
Produced Oil (Liquid Flaring)	1	% weight

Natural Gas Flare Parameters	Value	Units
VOC Content of Flare Gas	0.6816	lb VOC/lb-mol gas
Natural Gas Flare Efficiency	98	%

Density and Heat Value of Diesel Fuel							
Density	7.05	lbs/gal					
Heat Value	19,300	Btu/lb					

Heat Value of Natural Gas						
	4 0 5 0					

AIR EMISSIONS CALCULATIONS - 1ST YEAR

COMPANY	AREA		BLOCK	LEASE	FACILITY	WELL	ı		I	I	CONTACT		PHONE		REMARKS										
Cantium, LLC	South Timbalier		23	OCS 00386	SJ Platform	SJ026					Dena Rodrigue		281-578-3388			test and place two	o wells on produc	tion utilizing Ente	erprise 205 or eq	and a participation			for future operation	ons on Well Nos. S	J025, SJ026, S
OPERATIONS	EQUIPMENT	EQUIPMENT ID	RATING	MAX. FUEL	ACT. FUEL	RUN	TIME				MAXIMU	M POUNDS P	ER HOUR							ES	STIMATED T	ONS			
	Diesel Engines		HP HP	GAL/HR SCF/HR	GAL/D SCF/D																				
	Nat. Gas Engines Burners		MMBTU/HR	SCF/HR	SCF/D	HR/D	D/YR	TSP	PM10	PM2.5	SOx	NOx	VOC	Pb	СО	NH3	TSP	PM10	PM2.5	SOx	NOx	VOC	Pb	CO	NH3
DRILLING	VESSELS- Drilling - Propulsion Engine - Diesel	Enterprise 205	8000	411.568	1837.50	24	90	5.64	3.41	3.30	0.08	135.22	3.89	0.00	21.21	0.04	1.13	0.68	0.66	0.02	27.17	0.78	0.00	4.26	0.01
	VESSELS- Drilling - Propulsion Engine - Diesel	or equivalent	0	0	0.00	0	0	0.00	0.00	0.00	0.00	0.00	0.00	0.00	0.00	0.00	0.00	0.00	0.00	0.00	0.00	0.00	0.00	0.00	0.00
	VESSELS- Drilling - Propulsion Engine - Diesel		0	0	0.00	0	0	0.00	0.00	0.00	0.00	0.00	0.00	0.00	0.00	0.00	0.00	0.00	0.00	0.00	0.00	0.00	0.00	0.00	0.00
	VESSELS- Drilling - Propulsion Engine - Diesel		0	0	0.00	0	0	0.00	0.00	0.00	0.00	0.00	0.00	0.00	0.00	0.00	0.00	0.00	0.00	0.00	0.00	0.00	0.00	0.00	0.00
	Vessels - Diesel Boiler Vessels - Drilling Prime Engine, Auxiliary		0	0	0.00	0	0	0.00 0.00	0.00 0.00	0.00 0.00	0.00	0.00 0.00	0.00	0.00	0.00	0.00	0.00 0.00	0.00	0.00	0.00	0.00 0.00	0.00	0.00	0.00	0.00
	Vessels - Drilling Frime Engine, Auxiliary		0	U	0.00	U	U	0.00	0.00	0.00	0.00	0.00	0.00	0.00	0.00	0.00	0.00	0.00	0.00	0.00	0.00	0.00	0.00	0.00	0.00
PIPELINE	VESSELS - Pipeline Laying Vessel - Diesel		0	0	0.00	0	0	0.00	0.00	0.00	0.00	0.00	0.00	0.00	0.00	0.00	0.00	0.00	0.00	0.00	0.00	0.00	0.00	0.00	0.00
INSTALLATION	VESSELS - Pipeline Burying - Diesel		0	0	0.00	0	U	0.00	0.00	0.00	0.00	0.00	0.00	0.00	0.00	0.00	0.00	0.00	0.00	0.00	0.00	0.00	0.00	0.00	0.00
FACILITY INSTALLATIO	NVESSELS - Heavy Lift Vessel/Derrick Barge Diesel		0	0	0.00	0	0	0.00	0.00	0.00	0.00	0.00	0.00	0.00	0.00	0.00	0.00	0.00	0.00	0.00	0.00	0.00	0.00	0.00	0.00
PRODUCTION	RECIP.<600hp Diesel		0	0	0.00	0	0	0.00	0.00	0.00	0.00	0.00	0.00		0.00		0.00	0.00	0.00	0.00	0.00	0.00		0.00	
	RECIP.>600hp Diesel		0	0	0.00	0	0	0.00	0.00	0.00	0.00	0.00	0.00		0.00		0.00	0.00	0.00	0.00	0.00	0.00		0.00	
	VESSELS - Shuttle Tankers VESSELS - Well Stimulation		0	0	0.00 0.00	0	0	0.00 0.00	0.00 0.00	0.00 0.00	0.00	0.00	0.00	0.00 0.00	0.00	0.00 0.00	0.00 0.00	0.00 0.00	0.00	0.00	0.00 0.00	0.00	0.00 0.00	0.00 0.00	0.00
	Natural Gas Turbine		0	0	0.00	0	0		0.00	0.00	0.00	0.00	0.00		0.00			0.00	0.00	0.00	0.00	0.00		0.00	
	Diesel Turbine		0	0	0.00	0	0	0.00	0.00	0.00	0.00	0.00	0.00	0.00	0.00		0.00	0.00	0.00	0.00	0.00	0.00	0.00	0.00	
	Dual Fuel Turbine		0	0	0.00	0	0	0.00	0.00	0.00	0.00	0.00	0.00	0.00	0.00	0.00	0.00	0.00	0.00	0.00	0.00	0.00	0.00	0.00	0.00
	RECIP. 2 Cycle Lean Natural Gas		0	0	0.00	0	0		0.00	0.00	0.00	0.00	0.00	-	0.00	-	-	0.00	0.00	0.00	0.00	0.00	-	0.00	
	RECIP. 4 Cycle Lean Natural Gas		0	0	0.00	0	0	-	0.00	0.00	0.00	0.00	0.00	-	0.00	-	-	0.00	0.00	0.00	0.00	0.00	-	0.00	
	RECIP. 4 Cycle Rich Natural Gas Diesel Boiler		0	0	0.00	0	0	0.00	0.00 0.00	0.00 0.00	0.00	0.00	0.00	0.00	0.00	0.00	0.00	0.00	0.00	0.00	0.00	0.00	0.00	0.00	0.00
	Natural Gas Heater/Boiler/Burner		0	0	0.00	0	0	0.00	0.00	0.00	0.00	0.00	0.00	0.00	0.00	0.00	0.00	0.00	0.00	0.00	0.00	0.00	0.00	0.00	0.00
	MISC.		BPD	SCF/HR	COUNT				2.00	2.00		2.00	5.00			2,00			3.00	3.00	3.00				3.00
	STORAGE TANK				0	1	1			-		-	0.00			-				-		0.00			
	COMBUSTION FLARE - no smoke			0		0	0	0.00	0.00	0.00	0.00	0.00	0.00		0.00		0.00	0.00	0.00	0.00	0.00	0.00		0.00	
	COMBUSTION FLARE - light smoke			0		0	0	0.00	0.00	0.00	0.00	0.00	0.00		0.00		0.00	0.00	0.00	0.00	0.00	0.00		0.00	
	COMBUSTION FLARE - medium smoke			0		0	0	0.00	0.00	0.00	0.00	0.00	0.00		0.00		0.00	0.00	0.00	0.00	0.00	0.00		0.00	
	COMBUSTION FLARE - heavy smoke COLD VENT			- 0	0	0	0	0.00	0.00	0.00	0.00	0.00	0.00		0.00		0.00	0.00	0.00	0.00	0.00	0.00		0.00	
	FUGITIVES				500	24	365						0.00									1.10			
	GLYCOL DEHYDRATOR				0	1	1						0.00									0.00			
	WASTE INCINERATOR		0			0	0		0.00	0.00	0.00	0.00			0.00			0.00	0.00	0.00	0.00			0.00	
DRILLING	Liquid Flaring		0			0	0	0.00	0.00	0.00	0.00	0.00	0.00	0.00	0.00	0.00	0.00	0.00	0.00	0.00	0.00	0.00	0.00	0.00	0.00
WELL TEST	COMBUSTION FLARE - no smoke			0		0	0	0.00	0.00	0.00	0.00	0.00	0.00		0.00		0.00	0.00	0.00	0.00	0.00	0.00		0.00	
	COMBUSTION FLARE - light smoke			0		0	0	0.00	0.00	0.00	0.00	0.00	0.00		0.00		0.00	0.00	0.00	0.00	0.00	0.00		0.00	
	COMBUSTION FLARE - medium smoke			208333.3		24	4	2.19	2.19	2.19	0.12	14.87	7.49		67.81		0.10	0.10	0.10	0.01	0.71	0.36		3.25	
	COMBUSTION FLARE - heavy smoke			0		0	0	0.00	0.00	0.00	0.00	0.00	0.00		0.00		0.00	0.00	0.00	0.00	0.00	0.00		0.00	
ALASKA-SPECIFIC SOURCES	VESSELS		kW			HR/D	D/YR																		
	VESSELS - Ice Management Diesel		0			0	0	0.00	0.00	0.00	0.00	0.00	0.00		0.00	0.00	0.00	0.00	0.00	0.00	0.00	0.00		0.00	0.00
EXEMPTION 2022	2 Facility Total Emissions DISTANCE FROM LAND IN MILES							7.83	5.59	5.49	0.20	150.10	11.62	0.00	89.02	0.04	1.24	0.79	0.77	0.02	27.88	2.24	0.00	7.52	0.01
CALCULATION	5.4																179.82			179.82	179.82	179.82		10,465.05	
DRILLING	VESSELS- Crew Diesel		0	0	0.00	0	0	0.00	0.00	0.00	0.00	0.00	0.00	0.00	0.00	0.00	0.00	0.00	0.00	0.00	0.00	0.00	0.00	0.00	0.00
	VESSELS - Supply Diesel	2 boats x 2065 hp	4130	212.47198	5099.33	24	90	2.91	1.76	1.71	0.04	69.81	2.01	0.00	10.95	0.02	3.15	1.90	1.84	0.05	75.39	2.17	0.00	11.83	0.02
	VESSELS - Tugs Diesel		8400	432.1464	10371.51	24	2	5.93	3.58	3.47	0.09	141.98	4.08	0.00	22.27	0.04	0.14	0.09	0.08	0.00	3.41	0.10	0.00	0.53	0.00
PIPELINE	VESSELS - Support Diesel, Laying		0	0	0.00	0	0	0.00	0.00	0.00	0.00	0.00	0.00	0.00	0.00	0.00	0.00	0.00	0.00	0.00	0.00	0.00	0.00	0.00	0.00
INSTALLATION	VESSELS - Support Diesel, Burying		0	0	0.00	0	0	0.00	0.00	0.00	0.00	0.00	0.00	0.00	0.00	0.00	0.00	0.00	0.00	0.00	0.00	0.00	0.00	0.00	0.00
	VESSELS - Crew Diesel VESSELS - Supply Diesel		0	0	0.00	0	0	0.00	0.00	0.00	0.00	0.00	0.00	0.00	0.00	0.00	0.00	0.00	0.00	0.00	0.00	0.00	0.00	0.00	0.00
FACILITY	VESSELS - Supply Diesel VESSELS - Material Tug Diesel		0	0	0.00	0	0	0.00	0.00	0.00	0.00	0.00	0.00	0.00	0.00	0.00	0.00	0.00	0.00	0.00	0.00	0.00	0.00	0.00	0.00
INSTALLATION	VESSELS - Waterial 1 ug blesel		0	0	0.00	0	0	0.00	0.00	0.00	0.00	0.00	0.00	0.00	0.00	0.00	0.00	0.00	0.00	0.00	0.00	0.00	0.00	0.00	0.00
	VESSELS - Supply Diesel		0	0	0.00	0	0	0.00	0.00	0.00	0.00	0.00	0.00	0.00	0.00	0.00	0.00	0.00	0.00	0.00	0.00	0.00	0.00	0.00	0.00
PRODUCTION	VESSELS - Support Diesel		2065	106.23599	2549.66	24	79	1.46	0.88	0.85	0.02	34.90	1.00	0.00	5.47	0.01	1.38	0.83	0.81	0.02	33.09	0.95	0.00	5.19	0.01
ALASKA-SPECIFIC SOURCES	On-Ice Equipment			GAL/HR	GAL/D																				
SOURCES	Man Camp - Operation (maximum people per day)		PEOPLE/DAY				 				+ +		1						 	 	1	 	1	 	1
	VESSELS		kW			HR/D	D/YR																		
	On-Ice – Loader			0	0.0	0	0	0.00	0.00	0.00	0.00	0.00	0.00		0.00	0.00	0.00	0.00	0.00	0.00	0.00	0.00	-	0.00	0.00
	On-Ice – Other Construction Equipment			0	0.0	0	0	0.00	0.00	0.00	0.00	0.00	0.00		0.00	0.00	0.00	0.00	0.00	0.00	0.00	0.00	-	0.00	0.00
	On-Ice – Other Survey Equipment			0	0.0	0	0	0.00	0.00	0.00	0.00	0.00	0.00		0.00	0.00	0.00	0.00	0.00	0.00	0.00	0.00	-	0.00	0.00
	On-lice – Tractor			0	0.0	0	0	0.00	0.00	0.00	0.00	0.00	0.00		0.00	0.00	0.00	0.00	0.00	0.00	0.00	0.00	-	0.00	0.00
	On-lce – Truck (for gravel island)			0	0.0	0	0	0.00 0.00	0.00	0.00	0.00	0.00	0.00	-	0.00	0.00	0.00	0.00	0.00	0.00	0.00	0.00		0.00	0.00
	On-Ice – Truck (for surveys) Man Camp - Operation		0	U	0.0	0	0	0.00	0.00	0.00	0.00	0.00	0.00		0.00	0.00	0.00	0.00	0.00	0.00	0.00	0.00		0.00	0.00
	VESSELS - Hovercraft Diesel		0			0	0	0.00	0.00	0.00	0.00	0.00	0.00	0.00	0.00	0.00	0.00	0.00	0.00	0.00	0.00	0.00	0.00	0.00	0.00
202	2 Non-Facility Total Emissions		U			U	U	10.30	6.21	6.03	0.00	246.69	7.09	0.00	38.69	0.00	4.67	2.82	2.73	0.00	111.89	3.22	0.00	17.55	0.00
LUL	,									0.00	J	0.00		0.00	00.00	0.0.				V.V.		V	0.00		1 0.00

AIR EMISSIONS CALCULATIONS - 2ND YEAR

COMPANY	AREA		BLOCK		ACILITY	WELL				CONTACT		PHONE		REMARKS										
Cantium, LLC	South Timbalier	EQUIDMENT ID	23	OCS 00386 S	SJ Platform	SJ026				Dena Rodrigue	Z M DOLINDO DE	281-578-3388		Drill, complete, 1	test and place two	wells on product	tion utilizing Ente	erprise 205 or equ		ODU - 2022;Inclu		r future operation:	s on Well Nos. SJ0	025, SJ026, SJ0
OPERATIONS	EQUIPMENT Diesel Engines	EQUIPMENT ID	RATING HP	MAX. FUEL A	GAL/D	RUN TIME	_			MAXIMU	M POUNDS PE	ER HOUR							ES	TIMATEDIO	JNS			
	Nat. Gas Engines		HP	SCF/HR	SCF/D																			
	Burners		MMBTU/HR	SCF/HR	SCF/D	HR/D D/YI	R TSP	PM10	PM2.5	SOx	NOx	VOC	Pb	CO	NH3	TSP	PM10	PM2.5	SOx	NOx	VOC	Pb	СО	NH3
DRILLING*	VESSELS- Drilling - Propulsion Engine - Diesel	Enterprise 205	8000	411.568	1837.50	24 100	5.64	3.41	3.30	0.08	135.22	3.89	0.00	21.21	0.04	1.26	0.76	0.74	0.02	30.19	0.87	0.00	4.73	0.01
	VESSELS- Drilling - Propulsion Engine - Diesel	or equivalent	0	0	0.00	0 0	0.00	0.00	0.00	0.00	0.00	0.00	0.00	0.00	0.00	0.00	0.00	0.00	0.00	0.00	0.00	0.00	0.00	0.00
	VESSELS- Drilling - Propulsion Engine - Diesel		0	0	0.00	0 0	0.00	0.00	0.00	0.00	0.00	0.00	0.00	0.00	0.00	0.00	0.00	0.00	0.00	0.00	0.00	0.00	0.00	0.00
	VESSELS- Drilling - Propulsion Engine - Diesel Vessels - Diesel Boiler		0	0	0.00	0 0	0.00 0.00	0.00	0.00	0.00	0.00	0.00 0.00	0.00	0.00	0.00 0.00	0.00	0.00	0.00 0.00	0.00	0.00 0.00	0.00	0.00 0.00	0.00	0.00
	Vessels – Drilling Prime Engine, Auxiliary		0	0	0.00	0 0	0.00	0.00	0.00	0.00	0.00	0.00	0.00	0.00	0.00	0.00	0.00	0.00	0.00	0.00	0.00	0.00	0.00	0.00
PIPELINE INSTALLATION	VESSELS - Pipeline Laying Vessel - Diesel VESSELS - Pipeline Burying - Diesel		0	0	0.00	0 0	0.00 0.00	0.00	0.00	0.00	0.00	0.00 0.00	0.00	0.00	0.00 0.00	0.00	0.00	0.00 0.00	0.00	0.00	0.00	0.00 0.00	0.00 0.00	0.00
	NVESSELS - Heavy Lift Vessel/Derrick Barge Diesel		0	0	0.00	0 0	0.00	0.00	0.00	0.00	0.00	0.00	0.00	0.00	0.00	0.00	0.00	0.00	0.00	0.00	0.00	0.00	0.00	0.00
PRODUCTION	RECIP.<600hp Diesel RECIP.>600hp Diesel		0	0	0.00	0 0	0.00 0.00	0.00 0.00	0.00	0.00	0.00	0.00		0.00		0.00	0.00	0.00	0.00	0.00	0.00		0.00	
	VESSELS - Shuttle Tankers		0	0	0.00	0 0	0.00	0.00	0.00	0.00	0.00	0.00	0.00	0.00	0.00	0.00	0.00	0.00	0.00	0.00	0.00	0.00	0.00	0.00
	VESSELS - Well Stimulation		0	0	0.00	0 0	0.00	0.00	0.00	0.00	0.00	0.00	0.00	0.00	0.00	0.00	0.00	0.00	0.00	0.00	0.00	0.00	0.00	0.00
	Natural Gas Turbine		0	0	0.00	0 0		0.00	0.00	0.00	0.00	0.00		0.00			0.00	0.00	0.00	0.00	0.00		0.00	
	Diesel Turbine		0	0	0.00	0 0	0.00	0.00	0.00	0.00	0.00	0.00	0.00	0.00		0.00	0.00	0.00	0.00	0.00	0.00	0.00	0.00	
	Dual Fuel Turbine		o o	0	0.00	0 0	0.00	0.00	0.00	0.00	0.00	0.00	0.00	0.00	0.00	0.00	0.00	0.00	0.00	0.00	0.00	0.00	0.00	0.00
	RECIP. 2 Cycle Lean Natural Gas		0	0	0.00	0 0		0.00	0.00	0.00	0.00	0.00		0.00			0.00	0.00	0.00	0.00	0.00		0.00	
	RECIP. 4 Cycle Lean Natural Gas		0	0	0.00	0 0		0.00	0.00	0.00	0.00	0.00		0.00			0.00	0.00	0.00	0.00	0.00		0.00	
	RECIP. 4 Cycle Rich Natural Gas		0	0	0.00	0 0		0.00	0.00	0.00	0.00	0.00		0.00			0.00	0.00	0.00	0.00	0.00		0.00	
	Diesel Boiler		0		0.00	0 0	0.00	0.00	0.00	0.00	0.00	0.00	0.00	0.00	0.00	0.00	0.00	0.00	0.00	0.00	0.00	0.00	0.00	0.00
	Natural Gas Heater/Boiler/Burner		ő	0	0.00	0 0	0.00	0.00	0.00	0.00	0.00	0.00	0.00	0.00	0.00	0.00	0.00	0.00	0.00	0.00	0.00	0.00	0.00	0.00
	MISC.		BPD	SCF/HR	COUNT	-		0.00	0.00	1	0.00			0.00		0.00	0.00	0.00			0.00	0.00	0.00	0.00
	STORAGE TANK				0	1 1						0.00						-			0.00			
	COMBUSTION FLARE - no smoke			0		0 0	0.00	0.00	0.00	0.00	0.00	0.00		0.00		0.00	0.00	0.00	0.00	0.00	0.00		0.00	
	COMBUSTION FLARE - light smoke			0		0 0	0.00	0.00	0.00	0.00	0.00	0.00		0.00		0.00	0.00	0.00	0.00	0.00	0.00		0.00	
	COMBUSTION FLARE - medium smoke			0		0 0	0.00	0.00	0.00	0.00	0.00	0.00		0.00		0.00	0.00	0.00	0.00	0.00	0.00		0.00	
	COMBUSTION FLARE - heavy smoke			Ö		0 0	0.00	0.00	0.00	0.00	0.00	0.00		0.00		0.00	0.00	0.00	0.00	0.00	0.00		0.00	
	COLD VENT			, in the second	0	1 1						0.00									0.00			
	FUGITIVES				500	24 365						0.25	_								1.10			
	GLYCOL DEHYDRATOR				0	1 1						0.00									0.00			
	WASTE INCINERATOR		0		U			0.00	0.00	0.00	0.00	0.00		0.00			0.00	0.00	0.00	0.00	0.00		0.00	
DRILLING		_	0			0 0	0.00	0.00	0.00	0.00	0.00	0.00	0.00	0.00	0.00	0.00	0.00				0.00	0.00	0.00	0.00
	Liquid Flaring		0	0		0 0							0.00		0.00			0.00	0.00	0.00		0.00		0.00
WELL TEST	COMBUSTION FLARE - no smoke			0		0 0	0.00	0.00	0.00	0.00	0.00	0.00		0.00		0.00	0.00	0.00	0.00	0.00	0.00		0.00	
	COMBUSTION FLARE - light smoke			0		0 0	0.00	0.00	0.00	0.00	0.00	0.00		0.00		0.00	0.00	0.00	0.00	0.00	0.00		0.00	
	COMBUSTION FLARE - medium smoke			0		0 0	0.00	0.00	0.00	0.00	0.00	0.00		0.00		0.00	0.00	0.00	0.00	0.00	0.00		0.00	
	COMBUSTION FLARE - heavy smoke			0		0 0	0.00	0.00	0.00	0.00	0.00	0.00		0.00		0.00	0.00	0.00	0.00	0.00	0.00		0.00	
ALASKA-SPECIFIC SOURCES	VESSELS		kW			HR/D D/YI																		
202	VESSELS - Ice Management Diesel		0			0 0	0.00 5.64	0.00 3.41	0.00 3.30	0.00	0.00 135.22	0.00 4.14	0.00	0.00	0.00 0.04	0.00 1.26	0.00 0.76	0.00 0.74	0.00 0.02	0.00 30.19	0.00 1.96	0.00	0.00 4.73	0.00 0.01
EXEMPTION	3 Facility Total Emissions						5.04	3.41	3.30	0.08	135.22	4.14	0.00	21.21	0.04	1.20	0.76	0.74	0.02	30.19	1.96	0.00	4./3	0.01
CALCULATION	DISTANCE FROM LAND IN MILES															179.82			179.82	179.82	179.82		10,465.05	
DDULING	5.4			—	0.00					0.00	0.00	0.00	0.00	0.00	0.00	0.00	0.00	0.00	0.00	0.00	0.00	0.00	0.00	0.00
DRILLING	VESSELS- Crew Diesel		0	0	0.00	0 0	0.00	0.00	0.00	0.00	0.00	0.00	0.00	0.00	0.00	0.00	0.00	0.00	0.00	0.00	0.00	0.00	0.00	0.00
	VESSELS - Supply Diesel	2 boats x 2065 hp	4130	212.47198	5099.33	24 100		1.76	1.71	0.04	69.81	2.01	0.00	10.95	0.02	3.50	2.11	2.05	0.05	83.77	2.41	0.00	13.14	0.02
DIDELINE	VESSELS - Tugs Diesel		8400	432.1464	10371.51	24 2	5.93	3.58	3.47	0.09	141.98	4.08	0.00	22.27	0.04	0.14	0.09	0.08	0.00	3.41	0.10	0.00	0.53	0.00
PIPELINE	VESSELS - Support Diesel, Laying		0	0	0.00	0 0	0.00	0.00	0.00	0.00	0.00	0.00	0.00	0.00	0.00	0.00	0.00	0.00	0.00	0.00	0.00	0.00	0.00	0.00
INSTALLATION	VESSELS - Support Diesel, Burying		0	0	0.00	0 0	0.00	0.00	0.00	0.00	0.00	0.00	0.00	0.00	0.00	0.00	0.00	0.00	0.00	0.00	0.00	0.00	0.00	0.00
	VESSELS - Crew Diesel		0	0	0.00	0 0	0.00	0.00	0.00	0.00	0.00	0.00	0.00	0.00	0.00	0.00	0.00	0.00	0.00	0.00	0.00	0.00	0.00	0.00
	VESSELS - Supply Diesel		0	0	0.00	0 0	0.00	0.00	0.00	0.00	0.00	0.00	0.00	0.00	0.00	0.00	0.00	0.00	0.00	0.00	0.00	0.00	0.00	0.00
FACILITY	VESSELS - Material Tug Diesel		0	0	0.00	0 0	0.00	0.00	0.00	0.00	0.00	0.00	0.00	0.00	0.00	0.00	0.00	0.00	0.00	0.00	0.00	0.00	0.00	0.00
INSTALLATION	VESSELS - Crew Diesel		0	0	0.00	0 0	0.00	0.00	0.00	0.00	0.00	0.00	0.00	0.00	0.00	0.00	0.00	0.00	0.00	0.00	0.00	0.00	0.00	0.00
DDODUOTION	VESSELS - Supply Diesel		0	0	0.00	0 0	0.00	0.00	0.00	0.00	0.00	0.00	0.00	0.00	0.00	0.00	0.00	0.00	0.00	0.00	0.00	0.00	0.00	0.00
PRODUCTION	VESSELS - Support Diesel		2065	106.23599	2549.66	24 76	1.46	0.88	0.85	0.02	34.90	1.00	0.00	5.47	0.01	1.33	0.80	0.78	0.02	31.83	0.92	0.00	4.99	0.01
ALASKA-SPECIFIC SOURCES	On-Ice Equipment			GAL/HR	GAL/D		1																	
	Man Camp - Operation (maximum people per day)	1	PEOPLE/DAY			1	1	1	1	1			l											
	VESSELS	1	kW			HR/D D/YI	1		İ	1 1		i i							Í					
	On-Ice – Loader			0	0.0	0 0	0.00	0.00	0.00	0.00	0.00	0.00		0.00	0.00	0.00	0.00	0.00	0.00	0.00	0.00		0.00	0.00
	On-Ice – Other Construction Equipment			Ó	0.0	0 0	0.00	0.00	0.00	0.00	0.00	0.00	_	0.00	0.00	0.00	0.00	0.00	0.00	0.00	0.00		0.00	0.00
	On-Ice – Other Survey Equipment			o o	0.0	0 0	0.00	0.00	0.00	0.00	0.00	0.00		0.00	0.00	0.00	0.00	0.00	0.00	0.00	0.00		0.00	0.00
	On-lice - Tractor			o o	0.0	0 0	0.00	0.00	0.00	0.00	0.00	0.00		0.00	0.00	0.00	0.00	0.00	0.00	0.00	0.00		0.00	0.00
	On-Ice – Truck (for gravel island)			0	0.0	0 0	0.00	0.00	0.00	0.00	0.00	0.00		0.00	0.00	0.00	0.00	0.00	0.00	0.00	0.00		0.00	0.00
	On-Ice – Truck (for surveys)			0	0.0	0 0	0.00	0.00	0.00	0.00	0.00	0.00		0.00	0.00	0.00	0.00	0.00	0.00	0.00	0.00		0.00	0.00
	Man Camp - Operation		0	3	0.0	0 0	0.00	0.00	0.00	0.00	0.00	0.00		0.00		0.00	0.00	0.00	0.00	0.00	0.00		0.00	0.00
	VESSELS - Hovercraft Diesel		0			0 0	0.00	0.00	0.00	0.00	0.00	0.00	0.00	0.00	0.00	0.00	0.00	0.00	0.00	0.00	0.00	0.00	0.00	0.00
202	3 Non-Facility Total Emissions		U			0	10.30	6.21	6.03	0.00	246.69	7.09		38.69		4.97	3.00		0.00	119.01	3.42	0.00	18.67	0.00
202.	O NOTE ACTIVE TOTAL CHIESSIONS						10.30	0.21	0.03	0.10	240.09	7.09	0.00	30.03	0.07	4.91	3.00	2.91	0.07	113.01	3.42	0.00	10.07	0.03

^{*} This AQR includes contingency drilling days each year for maintenance, workovers, sidetracks, recompletions, interventions and abandonment activities. Facility is within 100 km of Breton Sound, however contingency activity emissions will not occur for consecutive three years.

AIR EMISSIONS CALCULATIONS

COMPANY	AREA	BLOCK	LEASE	FACILITY	WELL	
Cantium, LLC	South Timbalie	23	OCS 00386	SJ Platform	SJ026	

Year		Facility Emitted Substance													
	TSP	PM10	PM2.5	SOx	NOx	voc	Pb	СО	NH3						
2022	1.24	0.79	0.77	0.02	27.88	2.24	0.00	7.52	0.01						
2023	1.26	0.76	0.74	0.02	30.19	1.96	0.00	4.73	0.01						
Allowable	179.82			179.82	179.82	179.82		10465.05							

ENTERPRISE 205 DAILY FUEL USAGE

2018 BBLS USED 6/1/2018 41 41 6/2/2018 20 61 6/3/2018 23 84 6/4/2018 39 123 6/5/2018 43 166 6/6/2018 26 192 6/7/2018 25 217 6/8/2018 29 246 6/9/2018 29 275 6/10/2018 38 313 6/11/2018 36 349 6/12/2018 28 377 6/13/2018 26 403 6/15/2018 27 430 6/15/2018 25 490 6/16/2018 25 490 6/19/2018 26 516 6/19/2018 26 516 6/19/2018 28 571 6/20/2018 35 606 6/20/2018 63 669 6/21/2018 36 705 6/22/2018 39 744 6/23/2018 34 778	DATE JUNE		
6/1/2018	2018	BBLS USED	ACCUMULATED
6/2/2018 20 61 6/3/2018 23 84 6/4/2018 39 123 6/5/2018 43 166 6/6/2018 26 192 6/7/2018 25 217 6/8/2018 29 246 6/9/2018 38 313 6/11/2018 36 349 6/12/2018 28 377 6/13/2018 27 430 6/15/2018 25 490 6/16/2018 25 490 6/17/2018 26 516 6/18/2018 27 543 6/18/2018 27 543 6/19/2018 28 571 6/19/2018 28 571 6/19/2018 35 606 6/19/2018 35 606 6/20/2018 35 606 6/20/2018 35 606 6/20/2018 35 606 6/20/2018 35 606 6/20/2018 35 606 6/20/2018 35 606 6/20/2018 35 606 6/20/2018 35 606 6/20/2018 35 606 6/20/2018 35 606 6/20/2018 35 606 6/20/2018 35 606 6/20/2018 36 705 6/22/2018 39 744 6/23/2018 34 778 6/24/2018 39 744 6/23/2018 34 835 6/26/2018 39 6/28/2018 39 6/28/2018 39 962			IOIAL
6/3/2018 23 84 6/4/2018 39 123 6/5/2018 43 166 6/6/2018 26 192 6/7/2018 25 217 6/8/2018 29 246 6/9/2018 38 313 6/11/2018 36 349 6/12/2018 28 377 6/13/2018 26 403 6/14/2018 27 430 6/15/2018 25 490 6/15/2018 26 516 6/16/2018 27 543 6/15/2018 26 516 6/18/2018 27 543 6/19/2018 28 571 6/19/2018 28 571 6/20/2018 35 606 6/20/2018 35 606 6/20/2018 35 606 6/20/2018 35 606 6/21/2018 36 705 6/22/2018 39 744 6/23/2018 34 778 6/24/2018 34 778 6/25/2018 34 835 6/26/2018 34 835 6/26/2018 38 863 6/27/2018 39 744 6/25/2018 39 744 6/25/2018 39 744 6/25/2018 39 744 6/27/2018 39 962	6/1/2018	41	41
6/4/2018 39 123 6/5/2018 43 166 6/6/2018 26 192 6/7/2018 25 217 6/8/2018 29 246 6/9/2018 38 313 6/11/2018 36 349 6/12/2018 28 377 6/13/2018 26 403 6/14/2018 27 430 6/15/2018 35 465 6/16/2018 25 490 6/17/2018 26 516 6/18/2018 27 543 6/18/2018 27 543 6/19/2018 28 571 6/19/2018 28 571 6/20/2018 35 606 6/20/2018 35 606 6/20/2018 35 606 6/20/2018 35 606 6/20/2018 35 606 6/21/2018 36 705 6/22/2018 39 744 6/23/2018 34 778 6/24/2018 23 801 6/25/2018 34 835 6/26/2018 35 606 6/27/2018 36 606 6/27/2018 37 900 6/28/2018 39 962	6/2/2018	20	61
6/5/2018	6/3/2018	23	84
6/6/2018 26 192 6/7/2018 25 217 6/8/2018 29 246 6/9/2018 29 275 6/10/2018 38 313 6/11/2018 36 349 6/12/2018 28 377 6/13/2018 26 403 6/14/2018 27 430 6/15/2018 35 465 6/16/2018 25 490 6/17/2018 26 516 6/18/2018 27 543 6/19/2018 28 571 6/19/2018 35 606 6/20/2018 35 606 6/20/2018 35 606 6/20/2018 35 606 6/20/2018 35 606 6/20/2018 35 606 6/22/2018 39 744 6/23/2018 34 778 6/24/2018 35 6/25/2018 34 778 6/24/2018 35 6/25/2018 34 835 6/26/2018 38 863 6/27/2018 39 900 6/28/2018 39 962	6/4/2018	39	123
6/7/2018 25 217 6/8/2018 29 246 6/9/2018 29 275 6/10/2018 38 313 6/11/2018 36 349 6/12/2018 28 377 6/13/2018 26 403 6/14/2018 27 430 6/15/2018 35 465 6/16/2018 25 490 6/17/2018 26 516 6/18/2018 27 543 6/19/2018 28 571 6/20/2018 35 606 6/21/2018 36 705 6/22/2018 39 744 6/25/2018 34 778 6/26/2018 28 863 6/27/2018 37 900 6/28/2018 32 932 6/29/2018 30 962	6/5/2018	43	166
6/8/2018 29 246 6/9/2018 29 275 6/10/2018 38 313 6/11/2018 36 349 6/12/2018 28 377 6/13/2018 26 403 6/14/2018 27 430 6/15/2018 35 465 6/16/2018 25 490 6/17/2018 26 516 6/18/2018 27 543 6/19/2018 28 571 6/20/2018 35 606 6/21/2018 36 705 6/22/2018 39 744 6/25/2018 34 778 6/26/2018 28 863 6/27/2018 37 900 6/28/2018 32 932 6/29/2018 30 962	6/6/2018	26	192
6/9/2018 29 275 6/10/2018 38 313 6/11/2018 36 349 6/12/2018 28 377 6/13/2018 26 403 6/14/2018 27 430 6/15/2018 35 465 6/16/2018 25 490 6/17/2018 26 516 6/18/2018 27 543 6/19/2018 28 571 6/20/2018 35 606 6/20/2018 35 606 6/21/2018 36 705 6/22/2018 39 744 6/23/2018 34 778 6/26/2018 28 863 6/27/2018 37 900 6/28/2018 32 932 6/29/2018 30 962	6/7/2018	25	217
6/10/2018 38 313 6/11/2018 36 349 6/12/2018 28 377 6/13/2018 26 403 6/14/2018 27 430 6/15/2018 35 465 6/16/2018 25 490 6/17/2018 26 516 6/18/2018 27 543 6/19/2018 28 571 6/20/2018 35 606 6/21/2018 36 705 6/22/2018 39 744 6/23/2018 34 778 6/26/2018 28 863 6/27/2018 37 900 6/28/2018 32 932 6/29/2018 30 962	6/8/2018	29	246
6/11/2018 36 349 6/12/2018 28 377 6/13/2018 26 403 6/14/2018 27 430 6/15/2018 35 465 6/16/2018 25 490 6/17/2018 26 516 6/18/2018 27 543 6/19/2018 28 571 6/20/2018 35 606 6/20/2018 35 606 6/21/2018 36 705 6/22/2018 39 744 6/23/2018 34 778 6/26/2018 28 863 6/27/2018 37 900 6/28/2018 32 932 6/29/2018 30 962	6/9/2018	29	275
6/12/2018 28 377 6/13/2018 26 403 6/14/2018 27 430 6/15/2018 35 465 6/16/2018 25 490 6/17/2018 26 516 6/18/2018 27 543 6/19/2018 28 571 6/20/2018 35 606 6/20/2018 63 669 6/21/2018 36 705 6/22/2018 39 744 6/23/2018 34 778 6/26/2018 28 863 6/27/2018 37 900 6/28/2018 32 932 6/29/2018 30 962	6/10/2018	38	313
6/13/2018 26 403 6/14/2018 27 430 6/15/2018 35 465 6/16/2018 25 490 6/17/2018 26 516 6/18/2018 27 543 6/19/2018 28 571 6/20/2018 35 606 6/20/2018 63 669 6/21/2018 36 705 6/22/2018 39 744 6/23/2018 34 778 6/24/2018 23 801 6/25/2018 34 835 6/26/2018 28 863 6/27/2018 37 900 6/28/2018 32 932 6/29/2018 30 962	6/11/2018	36	349
6/14/2018 27 430 6/15/2018 35 465 6/16/2018 25 490 6/17/2018 26 516 6/18/2018 27 543 6/19/2018 28 571 6/20/2018 35 606 6/20/2018 63 669 6/21/2018 36 705 6/22/2018 39 744 6/23/2018 34 778 6/24/2018 23 801 6/25/2018 34 835 6/26/2018 28 863 6/27/2018 37 900 6/28/2018 32 932 6/29/2018 30 962	6/12/2018	28	377
6/15/2018 35 465 6/16/2018 25 490 6/17/2018 26 516 6/18/2018 27 543 6/19/2018 28 571 6/20/2018 35 606 6/20/2018 63 669 6/21/2018 36 705 6/22/2018 39 744 6/23/2018 34 778 6/24/2018 23 801 6/25/2018 34 835 6/26/2018 28 863 6/27/2018 37 900 6/28/2018 32 932 6/29/2018 30 962	6/13/2018	26	403
6/16/2018 25 490 6/17/2018 26 516 6/18/2018 27 543 6/19/2018 28 571 6/20/2018 35 606 6/20/2018 63 669 6/21/2018 36 705 6/22/2018 39 744 6/23/2018 34 778 6/24/2018 23 801 6/25/2018 34 835 6/26/2018 28 863 6/27/2018 37 900 6/28/2018 32 932 6/29/2018 30 962	I		430
6/17/2018 26 516 6/18/2018 27 543 6/19/2018 28 571 6/20/2018 35 606 6/20/2018 63 669 6/21/2018 36 705 6/22/2018 39 744 6/23/2018 34 778 6/24/2018 23 801 6/25/2018 34 835 6/26/2018 28 863 6/27/2018 37 900 6/28/2018 32 932 6/29/2018 30 962	6/15/2018		465
6/18/2018 27 543 6/19/2018 28 571 6/20/2018 35 606 6/20/2018 63 669 6/21/2018 36 705 6/22/2018 39 744 6/23/2018 34 778 6/24/2018 23 801 6/25/2018 34 835 6/26/2018 28 863 6/27/2018 37 900 6/28/2018 32 932 6/29/2018 30 962	6/16/2018	25	490
6/19/2018 28 571 6/20/2018 35 606 6/20/2018 63 669 6/21/2018 36 705 6/22/2018 39 744 6/23/2018 34 778 6/24/2018 23 801 6/25/2018 34 835 6/26/2018 28 863 6/27/2018 37 900 6/28/2018 32 932 6/29/2018 30 962	I	26	516
6/20/2018 35 606 6/20/2018 63 669 6/21/2018 36 705 6/22/2018 39 744 6/23/2018 34 778 6/24/2018 23 801 6/25/2018 34 835 6/26/2018 28 863 6/27/2018 37 900 6/28/2018 32 932 6/29/2018 30 962	I	27	
6/20/2018 63 669 6/21/2018 36 705 6/22/2018 39 744 6/23/2018 34 778 6/24/2018 23 801 6/25/2018 34 835 6/26/2018 28 863 6/27/2018 37 900 6/28/2018 32 932 6/29/2018 30 962	1 -	28	
6/21/2018 36 705 6/22/2018 39 744 6/23/2018 34 778 6/24/2018 23 801 6/25/2018 34 835 6/26/2018 28 863 6/27/2018 37 900 6/28/2018 32 932 6/29/2018 30 962	I	35	
6/22/2018 39 744 6/23/2018 34 778 6/24/2018 23 801 6/25/2018 34 835 6/26/2018 28 863 6/27/2018 37 900 6/28/2018 32 932 6/29/2018 30 962	1	63	669
6/23/2018 34 778 6/24/2018 23 801 6/25/2018 34 835 6/26/2018 28 863 6/27/2018 37 900 6/28/2018 32 932 6/29/2018 30 962	1 -		
6/24/2018 23 801 6/25/2018 34 835 6/26/2018 28 863 6/27/2018 37 900 6/28/2018 32 932 6/29/2018 30 962			
6/25/2018 34 835 6/26/2018 28 863 6/27/2018 37 900 6/28/2018 32 932 6/29/2018 30 962	I		
6/26/2018 28 863 6/27/2018 37 900 6/28/2018 32 932 6/29/2018 30 962		_	801
6/27/2018 37 900 6/28/2018 32 932 6/29/2018 30 962	I	_	
6/28/2018 32 932 6/29/2018 30 962	I	_	
6/29/2018 30 962	I		
· ·		-	
962	6/29/2018	30	
		L	962

DATE JULY		
2018	BBLS USED	ACCUMULATED
		TOTAL
7/1/2018	34	34
7/2/2018	34	68
7/3/2018	37	105
7/4/2018	32	137
7/5/2018	29	166
7/6/2018	22	188
7/7/2018	24	212
7/8/2018	34	246
7/9/2018	39	285
7/10/2018	31	316
7/11/2018	27	343
7/12/2018	36	379
7/13/2018	42	421
7/14/2018	44	465
7/15/2018	46	511
7/16/2018	48	559
7/17/2018	40	599
7/18/2018	32	631
7/19/2018	36	667
7/20/2018	46	713
7/21/2018	40	753
7/22/2018	39	792
7/23/2018	48	840
7/24/2018	31	871
7/25/2018	21	892
7/26/2018	21	913
7/27/2018	37	950
7/28/2018	23	973
7/29/2018	45	1018
7/30/2018	37	1055
7/31/2018	23	1078
		1078

DATE		
AUGUST	BBLS	ACCUMULATED
2018	USED	TOTAL
8/1/2018	32	32
8/2/2018	29	61
8/3/2018	19	80
8/4/2018	18	98
8/5/2018	20	118
8/6/2018	22	140
8/7/2018	22	162
8/8/2018	24	186
8/9/2018	38	224
8/10/2018	38	262
8/11/2018	33	295
8/12/2018	34	329
8/13/2018	33	362
8/14/2018	31	393
8/15/2018	33	426
8/16/2018	28	454
8/17/2018	27	481
8/18/2018	27	508
8/19/2018	36	544
8/20/2018	36	580
8/21/2018	27	607
8/22/2018	18	625
8/23/2018	36	661
8/24/2018	28	689
8/25/2018	27	716
8/26/2018	44	760
8/27/2018	18	778
8/28/2018	59	837
8/29/2018	32	869
8/30/2018	27	896
8/31/2018	28	924
		924

DATE SEPT		
2018	BBLS USED	ACCUMULATED TOTAL
		TOTAL
9/1/2018	32	32
9/2/2018	32	64
9/3/2018	32	96
9/4/2018	33	129
9/5/2018	32	161
9/6/2018	32	193
9/7/2018	31	224
9/8/2018	31	255
9/9/2018	32	287
9/10/2018	32	319
9/11/2018	32	351
9/12/2018	32	383
9/13/2018	55	438
9/14/2018	31	469
9/15/2018	83	552
9/16/2018	27	579
9/17/2018	18	597
9/18/2018	39	636
9/19/2018	29	665
9/20/2018	37	702
9/21/2018	27	729
9/22/2018	32	761
9/23/2018	41	802
9/24/2018	35	837
9/25/2018	33	870
9/26/2018	32	902
9/27/2018	32	934
9/28/2018	32	966
9/29/2018	32	998
9/30/2018	44_	1042
		1042

DATE OCT		
2018	BBLS USED	ACCUMULATED TOTAL
10/1/2018	58	58
10/2/2018	52	110
10/3/2018	62	172
10/4/2018	52	224
10/5/2018	54	278
10/6/2018	55	333
10/7/2018	52	385
10/8/2018	55	440
10/9/2018	38	478
10/10/2018	48	526
10/11/2018	55	581
10/12/2018	54	635
10/13/2018	55	690
10/14/2018	55	745
10/15/2018	39	784
10/16/2018	35	819
10/17/2018	40	859
10/18/2018	40	899
10/19/2018	40	939
10/20/2018	43	982
10/21/2018	37	1019
10/22/2018	32	1051
10/23/2018	32	1083
10/24/2018	36	1119
10/25/2018	23	1142
10/26/2018	22	1164
10/27/2018	53	1217
10/28/2018	22	1239
10/29/2018	23	1262
10/30/2018	22_	1284
10/31/2018	22	1306

SECTION 9 OIL SPILL INFORMATION

9.1 OIL SPILL RESPONSE PLANNING

All the proposed activities and facilities in this DOCD will be covered by the Oil Spill Response Plan (OSRP) filed by Cantium, LLC (Company No. 03481) dated September 2019 and approved on March 27, 2020 (OSRP Control No. O-1011).

9.2 SPILL RESPONSE SITES

Primary Response Equipment Location	Preplanned Staging Location
Houma, LA	Houma, LA
Venice, LA	Venice, LA
Harvey, LA	Harvey, LA

9.3 OSRO INFORMATION

Cantium's primary equipment provider is Clean Gulf Associates. Clean Gulf Associates Services (CGAS) will provide closest available personnel, as well as a CGAS supervisor to operate the equipment.

9.4 WORST-CASE DISCHARGE SCENARIO DETERMINATION

Category	Dril	ling	Produ	ction
	Regional OSRP WCD	DOCD WCD	Regional OSRP WCD	DOCD WCD
Type of Activity	<10 Miles Drilling	<10 Miles Drilling	<10 Miles Production	<10 Miles Production
Facility location (Area/Block)	BM2	ST23	ST24	ST23
Facility designation	CG072	S001	CM003	SJ026
Distance to nearest shoreline (miles)	5.1	5.4	6.8	5.4
Storage tanks & flowlines (bbl)	0	0	0	0
Lease term pipelines (bbl)	0	0	0	0
Uncontrolled blowout (bbl)	42,509	42,509	9,400	4,905
Total Volume (bbl)	42,509	42,509	9,400	4,905
Type of oil(s) (crude, condensate, diesel)	Crude	Crude	Crude	Crude
API gravity	27°	27°	27°	27°

The Drilling Worst Case Discharge Assumptions and Calculations were submitted and approved on October 2, 2015 under DOCD Control No. R-6370 for South Timbalier Block 23 (SL) / 24 (BHL), Well No. S001.

The WCD for Well No. SJ026 is calculated to be 1,211 bbls/day which does not supersede the current WCD volume of 42,509 bbls/day for South Timbalier Block 23 (SL) / 24 (BHL), Well No. S001.

Since Cantium, LLC has the capability to respond to the worst-case spill scenario included in our Regional OSRP approved on March 27, 2020, and since the worst-case scenario determined for our DOCD does not replace the worst-case scenario in our Regional OSRP, Cantium, LLC hereby certifies that Cantium, LLC has the capability to respond, to the maximum extent practicable, to a worst-case discharge, or a substantial threat of such a discharge, resulting from the activities proposed in this DOCD.

9.5 OIL SPILL RESPONSE DISCUSSION

The Oil Spill Response Discussion is included as Attachment 9-A.

9.6 MODELING REPORT

Modeling reports are not required for the activities proposed in this plan.

Attachment 9-A

SPILL RESPONSE DISCUSSION

For the purpose of NEPA and Coastal Zone Management Act analysis, the largest spill volume originating from the proposed activity would be a well blowout during drilling operations, estimated to be 42,509 barrels of crude oil with an API gravity of 27°.

Land Segment and Resource Identification

Trajectories of a spill and the probability of it impacting a land segment have been projected utilizing information in the BOEM Oil Spill Risk Analysis Model (OSRAM) for the Central and Western Gulf of Mexico available on the BOEM website. The results are shown in **Figure 1.** The BOEM OSRAM identifies a 13% probability of impact to the shorelines of Terrebonne and/or Lafourche Parish, Louisiana within 3 days. Terrebonne Parish includes the eastern portion of Atchafalaya National Wildlife Refuge across to Timbalier Bay. The Terrebonne parish also includes the area along the Gulf Coast including Caillou Bay, Isles Dernieres and Terrebonne Bay. The entire parish is classified as an EPA National Estuary. This area is primarily marshland, broken up by numerous small bays and freshwater lakes. Lafourche Parish includes Timbalier Bay and Bayou Lafourche east to Bay Tambour and Caminada Bay. The Timbalier Bay area contains rookeries, mangroves, oyster beds and finfish and shellfish nursery grounds. Seven rookeries are located northwest of Grand Isle in Bay Tambour and Caminada Bay. Open beaches are located along the Gulf Coast. This area is a part of the Barataria Basin, a unique fishery habitat which has shallow estuarine waters, sandbars, small barrier and coastal islands and wetlands. This area is also a nesting ground for the brown pelican, an endangered species.

Response

Cantium will make every effort to respond to the Worst Case Discharge as effectively as practicable. A description of the response equipment under contract to contain and recover the Worst Case Discharge is shown in **Figure 2.**

Using the estimated chemical and physical characteristics of crude oil, an ADIOS weathering model was run on a similar product from the ADIOS oil database. The results indicate 20% or approximately 7,652 barrels of crude oil would be evaporated/dispersed within 24 hours, with approximately 34,857 barrels remaining.

Natural Weathering Data: ST 23, Well No. S001	Barrels of Oil
WCD Volume	42,509
Less 20% natural evaporation/dispersion	7,652
Remaining volume	34,857

Figure 2 outlines equipment, personnel, materials and support vessels as well as temporary storage equipment available to respond to the worst case discharge. The volume accounts for the amount remaining after evaporation/dispersion at 24 hours. The list estimates individual times needed for procurement, load out, travel time to the site and deployment. **Figure 2** also indicates how operations will be supported.

Cantium's Oil Spill Response Plan includes alternative response technologies such as dispersants and in-situ burn. Strategies will be decided by Unified Command based on an operations safety analysis, the size of the spill, weather and potential impacts. If aerial dispersants are utilized, 8 sorties (9,600 gallons) from two of the DC-3 aircrafts and 4 sorties (8,000 gallons) from the Basler aircraft would provide a daily dispersant capability of 7,540 barrels. If the conditions are favorable for in-situ burning, the proper approvals have been obtained and the proper planning is in place, in-situ burning of oil may be attempted. Slick containment boom would be immediately called out and on-scene as soon as possible. Offshore response strategies may include attempting to skim utilizing CGA spill response equipment, with a total derated skimming capacity of 134,808 barrels. Temporary storage associated with skimming equipment equals 5,098 barrels. If additional storage is needed, various storage barges with a total capacity 141,000 bbls may be mobilized and centrally located to provide temporary storage and minimize off-loading time. Safety is first priority. Air monitoring will be accomplished and operations deemed safe prior to any containment/skimming attempts.

If the spill went unabated, shoreline impact in Terrebonne and/or Lafourche Parish, Louisiana would depend upon existing environmental conditions. Shoreline protection would include the use of CGA's near shore and shallow water skimmers with a totaled derated skimming capacity of 57,759 barrels. Temporary storage associated with skimming equipment equals 1,152 barrels. If additional storage is needed, various storage barges with a total capacity 60,000 bbls may be mobilized and centrally located to provide temporary storage and minimize off-loading time. Onshore response may include the deployment of shoreline boom on beach areas, or protection and sorbent boom on vegetated areas. Letters of Intent from AMPOL and OMI Environmental will ensure access to 164,600 feet of 18" shoreline protection boom. Figure 2 outlines individual times needed for procurement, load out, travel time to the site and deployment. Strategies would be based upon surveillance and real time trajectories that depict areas of potential impact given actual sea and weather conditions. Applicable Area Contingency Plans (ACPs), Geographic Response Plans (GRPs), and Unified Command (UC) will be consulted to ensure that environmental and special economic resources are correctly identified and prioritized to ensure optimal protection. Shoreline protection strategies depict the protection response modes applicable for oil spill clean-up operations. As a secondary resource, the State of Louisiana Initial Oil Spill Response Plan will be consulted as appropriate to provide detailed shoreline protection strategies and describe necessary action to keep the oil spill from entering Louisiana's coastal wetlands. The UC should take into consideration all appropriate items detailed in Tactics discussion of this Appendix. The UC and their personnel have the option to modify the deployment and operation of equipment to allow for a more effective response to site-specific circumstances. Cantium's contract Spill Management Team has access to the applicable ACP(s) and GRP(s).

Based on the anticipated worst case discharge scenario, Cantium can be onsite with contracted oil spill recovery equipment with adequate response capacity to contain and recover surface hydrocarbons, and prevent land impact, to the maximum extent practicable, within an estimated 60 hours (based on the equipment's Effective Daily Recovery Capacity (EDRC)).

Initial Response Considerations

Actual actions taken during an oil spill response will be based on many factors to include but not be limited to:

- Safety
- Weather
- Equipment and materials availability
- Ocean currents and tides
- Location of the spill
- Product spilled
- Amount spilled
- Environmental risk assessments
- Trajectory and product analysis
- Well status, i.e., shut in or continual release

Cantium will take action to provide a safe, aggressive response to contain and recover as much of the spilled oil as quickly as it is safe to do so. In an effort to protect the environment, response actions will be designed to provide an "in-depth" protection strategy meant to recover as much oil as possible as far from environmentally sensitive areas as possible. Safety will take precedence over all other considerations during these operations.

Coordination of response assets will be supervised by the designation of a SIMOPS group as necessary for close quarter vessel response activities. Most often, this group will be used during source control events that require a significant number of large vessels operating independently to complete a common objective, in close coordination and support of each other. This group must also monitor the subsurface activities of each vessel (ROV, dispersant application, well control support, etc.). The SIMOPS group leader reports to the Source Control Section Chief.

In addition, these activities will be monitored by the spill management team (SMT) and Unified Command via a structured Common Operating Picture (COP) established to track resource and slick movement in real time.

Upon notification of a spill, the following actions will be taken:

- Information will be confirmed
- An assessment will be made and initial objectives set
- OSROs and appropriate agencies will be notified
- ICS 201, Initial Report Form completed
- Initial Safety plan will be written and published
- Unified Command will be established
 - Overall safety plan developed to reflect the operational situation and coordinated objectives
 - o Areas of responsibility established for Source Control and each surface operational site
 - o On-site command and control established

Offshore Response Actions

Equipment Deployment

Surveillance

- Surveillance Aircraft: within two hours of QI notification, or at first light
- Provide trained observer to provide on site status reports
- Provide command and control platform at the site if needed
- Continual surveillance of oil movement by remote sensing systems, aerial photography and visual confirmation
- Continual monitoring of vessel assets using vessel monitoring systems

Dispersant application assets

- Put ASI on standby
- With the FOSC, conduct analysis to determine appropriateness of dispersant application (refer to Section 18)
- Gain FOSC approval for use of dispersants on the surface
- Deploy aircraft in accordance with a plan developed for the actual situation
- Coordinate movement of dispersants, aircraft, and support equipment and personnel
- Confirm dispersant availability for current and long range operations
- Start ordering dispersant stocks required for expected operations

Containment boom

- Call out early and expedite deployment to be on scene ASAP
- Ensure boom handling and mooring equipment is deployed with boom
- Provide continuing reports to vessels to expedite their arrival at sites that will provide for their most effective containment
- Use Vessels of Opportunity (VOO) to deploy and maintain boom

Oceangoing Boom Barge

- Containment at the source
- Increased/enhanced skimmer encounter rate
- Protection booming

In-situ Burn assets

- Determine appropriateness of in-situ burn operation in coordination with the FOSC and affected SOSC
- Determine availability of fire boom and selected ignition systems
- Start ordering fire boom stocks required for expected operations
- Contact boom manufacturer to provide training & tech support for operations, if required
- Determine assets to perform on water operation
- Build operations into safety plan
- Conduct operations in accordance with an approved plan
- Initial test burn to ensure effectiveness

Dedicated off-shore skimming systems

General

- Deployed to the highest concentration of oil
- Assets deployed at safe distance from aerial dispersant and in-situ burn operations

CGA HOSS Barge

- Use in areas with heaviest oil concentrations
- Consider for use in areas of known debris (seaweed, and other floating materials)

CGA 95' Fast Response Vessels (FRVs)

- Designed to be a first vessel on scene
- Capable of maintaining the initial Command and Control function for on water recovery operations
- 24 hour oil spill detection capability
- Highly mobile and efficient skimming capability
- Use as far off-shore as safely possible

CGA FRUs

- To the area of the thickest oil
- Use as far off-shore as allowed
- VOOs 140' 180' in length
- VOOs with minimum of 18' x 38' or 23' x 50' of optimum deck space
- VOOs in shallow water should have a draft of <10 feet when fully loaded

T&T Koseq Skimming Systems

- To the area of the thickest oil
- Use as far off-shore as allowed
- VOOs with a minimum of 2,000 bbls storage capacity
- VOOs at least 200' in length
- VOOs with deck space of 100' x 40' to provide space for arms, tanks, and crane
- VOOs for shallow water should be deck barges with a draft of <10 feet when fully loaded

Storage Vessels

- Establish availability of CGA contracted assets (See Appendix E)
- Early call out (to allow for tug boat acquisition and deployment speeds)
- Phase mobilization to allow storage vessels to arrive at the same time as skimming systems
- Position as closely as possible to skimming assets to minimize offloading time

Vessels of Opportunity (VOO)

- Use Cantium's contracted resources as applicable
- Industry vessels are ideal for deployment of Vessel of Opportunity Skimming Systems (VOSS)
- Acquire additional resources as needed
- Consider use of local assets, i.e. fishing and pleasure craft for ISB operations or boom tending
- Expect mission specific and safety training to be required
- Plan with the US Coast Guard for vessel inspections
- Place VOOs in Division or Groups as needed
- Use organic on-board storage if appropriate
- Maximize non-organic storage appropriate to vessel limitations
- Decant as appropriate after approval to do so has been granted
- Assign bulk storage barges to each Division/Group
- Position bulk storage barges as close to skimming units as possible
- Utilize large skimming vessel (e.g. barges) storage for smaller vessel offloading
- Maximize skimming area (swath) to the optimum width given sea conditions and available equipment
- Maximize use of oleophilic skimmers in all operations, but especially offshore
- Nearshore, use shallow water barges and shuttle to skimming units to minimize offloading time
- Plan and equip to use all offloading capabilities of the storage vessel to minimize offloading time

Adverse Weather Operations:

In adverse weather, when seas are ≥ 3 feet, the use of larger recovery and storage vessels, oleophilic skimmers, and large offshore boom will be maximized. KOSEQ Arm systems are built for rough conditions, and they should be used until their operational limit (9.8' seas) is met. Safety will be the overriding factor in all operations and will cease at the order of the Unified Command, vessel captain, or in an emergency, "stop work" may be directed by any crew member.

Surface Oil Recovery Considerations and Tactics (Offshore and Near-shore Operations)

Maximization of skimmer-oil encounter rate

- Place barges in skimming task forces, groups, etc., to reduce recovered oil offloading time
- Place barges alongside skimming systems for immediate offloading of recovered oil when practicable
- Use two vessels, each with heavy sea boom, in an open-ended "V" configuration to funnel surface oil into a trailing skimming unit's organic, V-shaped boom and skimmer (see page 7, CGA Equipment Guide Book and Tactic Manual (CGATM)

- Use secondary vessels and heavy sea boom to widen boom swath beyond normal skimming system limits (see page 15, CGATM)
- Consider night-time operations, first considering safety issues
- Utilize all available advanced technology systems (IR, X-Band Radar, etc.) to determine the location of, and move to, recoverable oil
- Confirm the presence of recoverable oil prior to moving to a new location

Maximize skimmer system efficiency

- Place weir skimming systems in areas of calm seas and thick oil
- Maximize the use of oleophilic skimming systems in heavier seas
- Place less mobile, high EDRC skimming systems (e.g. HOSS Barge) in the largest pockets of the heaviest oil
- Maximize onboard recovered oil storage for vessels.
- Obtain authorization for decanting of recovered water as soon as possible
- Use smaller, more agile skimming systems to recover streamers of oil normally found farther from the source. Place recovered oil barges nearby

Recovered Oil Storage

- Smaller barges in larger quantities will increase flexibility for multi-location skimming operations
- Place barges in skimming task forces, groups, etc., to reduce recovered oil offloading time
- Procure and deploy the maximum number of portable tanks to support Vessel of Opportunity Skimming Systems if onboard storage is not available
- Maximize use of the organic recovered oil storage capacity of the skimming vessel

Command, Control, and Communications (C³)

- Publish, implement, and fully test an appropriate communications plan
- Design an operational scheme, maintaining a manageable span of control
- Designate and mark C³ vessels for easy aerial identification
- Designate and employ C³ aircraft for task forces, groups, etc.
- Use reconnaissance air craft and Rapid Response Teams (RAT) to confirm the presence of recoverable oil

On Water Recovery Group

When the first skimming vessel arrives on scene, a complete site assessment will be conducted before recovery operations begin. Once it is confirmed that the air monitoring readings for O2, LEL, H2S, CO, VOC, and Benzene are all within the permissible limits, oil recovery operations may begin.

As skimming vessels arrive, they will be organized to work in areas that allow for the most efficient vessel operation and free vessel movement in the recovery of oil. Vessel groups will vary in structure as determined by the Operations Section of the Unified Command, but will generally consist, at a minimum, of the following dedicated assets:

- 3 to 5 Offshore skimming vessels (recovery)
- 1 Tank barge (temporary storage)
- 1 Air asset (tactical direction)
- 2 Support vessels (crew/utility for supply)
- 6 to 10 Boom vessels (enhanced booming)

Example (Note: Actual organization of TFs will be dependent on several factors including, asset availability, weather, spilled oil migration, currents, etc.)

The 95' FRV Breton Island out of Venice arrives on scene and conducts an initial site assessment. Air monitoring levels are acceptable and no other visual threats have been observed. The area is cleared for safe skimming operations. The Breton Island assumes command and control (CoC) of on-water recovery operations until a dedicated non-skimming vessel arrives to relieve it of those duties.

A second 95' FRV arrives and begins recovery operations alongside the Breton Island. Several more vessels begin to arrive, including a third 95' FRV out of Galveston, the HOSS Barge (High Volume Open Sea Skimming System) out of Harvey, a boom barge (CGA 300) with 25,000' of 42" auto boom out of Leeville, and 9 Fast Response Units (FRUs) from the load-out location at C-Port in Port Fourchon.

As these vessels set up and begin skimming, they are grouped into task forces (TFs) as directed by the Operations Section of the Unified Command located at the command post.

Initial set-up and potential actions:

- A 1,000 meter safety zone has been established around the incident location for vessels involved in Source Control
- The HOSS Barge is positioned facing the incident location just outside of this safety zone or at the point where the freshest oil is reaching the surface
- The HOSS Barge engages its Oil Spill Detection (OSD) system to locate the heaviest oil and maintains that ability for 24-hour operations

- The HOSS Barge deploys 1,320' of 67" Sea Sentry boom on each side, creating a swath width of 800'
- The Breton Island and H.I. Rich skim nearby, utilizing the same OSD systems as the HOSS Barge to locate and recover oil
- Two FRUs join this group and it becomes TF1
- The remaining 7 FRUs are split into a 2 and 3 vessel task force numbered TF2 and TF3
- A 95' FRV is placed in each TF
- The boom barge (CGA 300) is positioned nearby and begins deploying auto boom in sections between two utility vessels (1,000' to 3,000' of boom, depending on conditions) with chain-link gates in the middle to funnel oil to the skimmers
- The initial boom support vessels position in front of TF2 and TF3
- A 100,000+ barrel offshore tank barge is placed with each task force as necessary to facilitate the immediate offload of skimming vessels

The initial task forces (36 hours in) may be structured as follows:

TF 1

- 1 − 95' FRV
- 1 HOSS Barge with 3 tugs
- 2 FRUs
- 1 100,000+ barrel tank barge and associated tug(s)
- 1 Dedicated air asset for tactical direction
- 8-500' sections of auto boom with gates
- 8 Boom-towing vessels
- 2 Support vessels (crew/utility)

TF 2

- 1 − 95' FRV
- 4 FRUs
- 1 100,000+ barrel tank barge and associated tug(s)
- 1 Dedicated air asset for tactical direction
- 10-500' sections of auto boom with gates
- 10 Boom-towing vessels
- 2 Support vessels (crew/utility)

TF 3

- 1 − 95' FRV
- 3 FRUs
- 1 100,000+ barrel tank barge and associated tug(s)
- 1 Dedicated air asset for tactical direction
- 8-500' sections of auto boom with gates
- 8 Boom-towing vessels
- 2 Support vessels (crew/utility)

Offshore skimming equipment continues to arrive in accordance with the ETA data listed in figure H.3a; this equipment includes 2 AquaGuard skimmers and 11 sets of Koseq Rigid Skimming Arms. These high volume heavy weather capable systems will be divided into functional groups and assigned to specific areas by the Operations Section of the Unified Command.

At this point of the response, the additional TFs may assume the following configurations:

TF 4

- 2 Sets of Koseq Rigid Skimming Arms w/ associated 200'+ PIDVs
- 1 AquaGuard Skimmer
- 1 100,000+ barrel tank barge and associated tug(s)
- 1 Dedicated air asset for tactical direction
- 2 Support vessels (crew/utility)
- 6-500' sections of auto boom with gates
- 6 Boom-towing vessels

TF 5

- 3 Sets of Koseq Rigid Skimming Arms w/ associated 200'+ PIDVs
- 1 AquaGuard Skimmer
- 1 100,000+ barrel tank barge and associated tug(s)
- 1 Dedicated air asset for tactical direction
- 2 Support vessels (crew/utility)
- 8-500' sections of auto boom with gates
- 8 Boom-towing vessels

TF 6

- 3 Sets of Koseq Rigid Skimming Arms w/ associated 200'+ PIDVs
- 1 100,000+ barrel tank barge and associated tug(s)
- 1 Dedicated air asset for tactical direction
- 2 Support vessels (crew/utility)
- 6-500' sections of auto boom with gates
- 6 Boom-towing vessels

TF 7

- 3 Sets of Koseq Rigid Skimming Arms w/ associated 200'+ PIDVs
- 1 100,000 +barrel tank barge and associated tug(s)
- 1 Dedicated air asset for tactical direction
- 2 Support vessels (crew/utility)
- 6-500' sections of auto boom with gates
- 6 Boom-towing vessels

CGA Minimum Acceptable Capabilities for Vessels of Opportunity (VOO)

Minimum acceptable capabilities of Petroleum Industry Designed Vessels (PIDV) for conducting Vessel of Opportunity (VOO) skimming operations are shown in the table below. PIDVs are "purpose-built" to provide normal support to offshore oil and gas operators. They include but are not limited to utility boats, offshore supply vessels, etc. They become VOOs when tasked with oil spill response duties.

Capability	FRU	KOSEQ	AquaGuard
Type of Vessel	Utility Boat	Offshore Supply Vessel	Utility Boat
Operating parameters			
Sea State	3-5 ft max	9.8 ft max	3-5 ft max
Skimming speed	≤1 kt	≤3 kts	≤1 kt
Vessel size			
Minimum Length	100 ft	200 ft	100 ft
Deck space for:	18x32 ft	100x40 ft	18x32 ft
Communication Assets	Marine Band Radio	Marine Band Radio	Marine Band Radio

Tactical use of Vessels of Opportunity (VOO): Cantium will take all possible measures to maximize the oil-to-skimmer encounter rate of all skimming systems, to include VOOs, as discussed in this section. VOOs will normally be placed within an On-water recovery unit as shown in figures below.

Skimming Operations: PIDVs are the preferred VOO skimming platform. OSROs are more versed in operating on these platforms and the vessels are generally large enough with crews more likely versed in spill response operations. They also have a greater possibility of having on-board storage capacity and the most likely vessels to be under contract, and therefore more readily available to the operator. These vessels would normally be assigned to an on-water recovery group/division (see figure below) and outfitted with a VOSS suited for their size and capabilities. Specific tactics used for skimming operations would be dependent upon many parameters which include, but are not limited to, safety concerns, weather, type VOSS on board, product being recovered, and area of oil coverage. Planners would deploy these assets with the objective of safely maximizing oil- to-skimmer encounter rate by taking actions to minimize non-skimming time and maximizing boom swath. Specific tactical configurations are shown in figures below.

The Fast Response Unit (FRU): A self-contained, skid based, skimming system that is deployed from the right side of a vessel of opportunity (VOO). An outrigger holds a 75' long section of air inflatable boom in place that directs oil to an apex for recovery via a Foilex 250 weir skimmer. The outrigger creates roughly a 40' swath width dependent on the VOO beam. The lip of the collection bowl on the skimmer is placed as close to the oil and water interface as possible to maximize oil recovery and minimize water retention. The skimmer then pumps all fluids recovered to the storage tank where it is allowed to settle, and with the approval of the Coast Guard, the water is decanted from the bottom of the tank back into the water ahead of the containment boom to be recycled through the system. Once the tank is full of as much pure recovered oil as possible it is offloaded to a storage barge for disposal in accordance with an approved disposal plan. A second 100 barrel storage tank can be added if the appropriate amount of deck space is available to use as secondary storage.

Tactical Overview

Mechanical Recovery – The FRU is designed to provide fast response skimming capability in the offshore and nearshore environment in a stationary or advancing mode. It provides a rated daily recovery capacity of 4,100 barrels. An additional boom reel with 440' of offshore boom can be deployed along with the FRU, and a second support vessel for boom towing, to extend the swath width when attached to the end of the fixed boom. The range and sustainability offshore is dependent on the VOO that the unit is placed on, but generally these can stay offshore for extended periods. The FRU works well independently or assigned with other on-water recovery assets in a task force. In either case, it is most effective when a designated aircraft is assigned to provide tactical direction to ensure the best placement in recoverable oil.

Maximum Sea Conditions – Under most circumstances the FRU can maintain standard oil spill recovery operations in 2' to 4' seas. Ultimately, the Coast Guard licensed Captain in charge of the VOO (with input from the CGAS Supervisor assigned) will be responsible to determine when the sea conditions have surpassed the vessel's safe operating capabilities.

Possible Task Force Configuration (Multiple VOOs can be deployed in a task force)

- 1 VOO (100' to 165' Utility or Supply Vessel)
- 1 Boom reel w/support vessel for towing
- 1 Tank barge (offshore) for temporary storage
- 1 Utility/Crewboat (supply)
- 1 Designated spotter aircraft



The VOSS (yellow) is being deployed and connected to an out-rigged arm. This is suitable for collection in both large pockets of oil and for recovery of streaming oil. The oil-to-skimmer encounter rate is limited by the length of the arm. Skimming pace is ≤ 1 knot.



Through the use of an additional VOO, and using extended sea boom, the swath of the VOSS is increased therefore maximizing the oil-to-skimmer encounter rate. Skimming pace is ≤ 1 knot.

The Koseq Rigid Sweeping Arm: A skimming system deployed on a vessel of opportunity. It requires a large Offshore or Platform Supply Vessel (OSV/PSV), greater than 200' with at least 100' x 50' of free deck space. On each side of the vessel, a 50' long rigid framed Arm is deployed that consists of pontoon chambers to provide buoyancy, a smooth nylon face, and a hydraulically adjustable mounted weir skimmer. The Arm floats independently of the vessel and is attached by a tow bridle and a lead line. The movement of the vessel forward draws the rubber end seal of the arm against the hull to create a collection point for free oil directed to the weir by the Arm face. The collection weir is adjusted to keep the lip as close to the oil water interface as possible to maximize oil recovery while attempting to minimize excess water collection. A transfer pump (combination of positive displacement, screw type and centrifuge suited for highly viscous oils) pump the recovered liquid to portable tanks and/or dedicated fixed storage tanks onboard the vessel. After being allowed to sit and separate, with approval from the Coast Guard, the water can be decanted (pumped off) in front of the collection arm to be reprocessed through the system. Once full with as much pure recovered oil as possible, the oil is transferred to a temporary storage barge where it can be disposed of in accordance with an approved disposal plan.

Tactical Overview

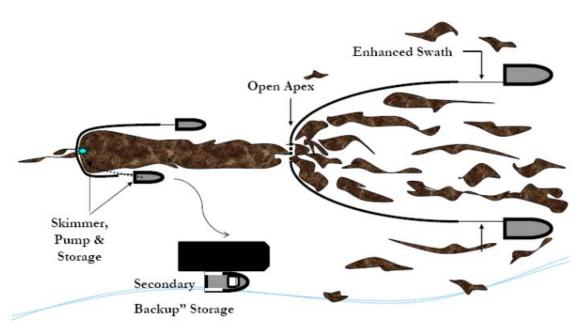
Mechanical Recovery – Deployed on large vessels of opportunity (VOO) the Koseq Rigid Sweeping Arms are high volume surge capacity deployed to increase recovery capacity at the source of a large oil spill in the offshore and outer nearshore environment of the Gulf of Mexico. They are highly mobile and sustainable in rougher sea conditions than normal skimming vessels (9.8' seas). The large Offshore Supply Vessels (OSV) required to deploy the Arms are able to remain on scene for extended periods, even when sea conditions pick up. Temporary storage on deck in portable tanks usually provides between 1,000 and 3,000 bbls. In most cases, the OSV will be able to pump 20% of its deadweight into the liquid mud tanks in accordance with the vessels Certificate of Inspection (COI). All storage can be offloaded utilizing the vessels liquid transfer system.

Maximum Sea Conditions - Under most circumstances the larger OSVs are capable of remaining on scene well past the Skimming Arms maximum sea state of 9.8'. Ultimately it will be the decision of the VOO Captain, with input from the T&T Supervisor onboard, to determine when the sea conditions have exceeded the safe operating conditions of the vessel.

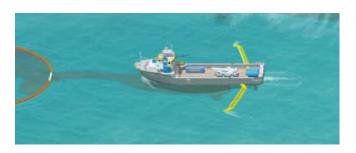
Command and Control – The large OSVs in many cases have state of the art communication and electronic systems, as well as the accommodations to support the function of directing all skimming operations offshore and reporting back to the command post.

Possible Task Force Configuration (Multiple Koseq VOOs can be deployed in a task force)

- 1 > 200' Offshore Supply Vessels (OSV) with set of Koseg Arms
- 2 to 4 portable storage tanks (500 bbl)
- 1 Modular Crane Pedestal System set (MCPS) or 30 cherry picker (crane) for deployment
- 1 Tank barge (offshore) for temporary storage
- 1 Utility/Crewboat (supply)
- 1 Designated spotter aircraft
- 4 Personnel (4 T&T OSRO)



Scattered oil is "caught" by two VOO and collected at the apex of the towed sea boom. The oil moves thought a "gate" at that apex, forming a larger stream of oil which moves into the boom of the skimming vessel. Operations are paced at >1. A recovered oil barge stationed nearby to minimize time taken to offload recovered oil.





This is a depiction of the same operation as above but using KOSEQ Arms. In this configuration, the collecting boom speed dictates the operational pace at ≥ 1 knot to minimize entrainment of the oil.

Clean Gulf Associates (CGA) Procedure for Accessing Member-Contracted and other Vessels of Opportunity (VOOs) for Spill Response

- CGA has procedures in place for CGA member companies to acquire vessels of opportunity (VOOs) from an existing CGA member's contracted fleet or other sources for the deployment of CGA portable skimming equipment including Koseq Arms, Fast Response Units (FRUs) and any other portable skimming system(s) deemed appropriate for the response for a potential or actual oil spill, WCD oil spill or a Spill of National Significance (SONS).
- CGA uses Port Vision, a web-based vessel and terminal interface that empowers CGA to track vessels through Automatic Identification System (AIS) and terminal activities using a Geographic Information System (GIS). It provides live AIS/GIS views of waterways showing current vessel positions, terminals, created vessel fleets, and points-of-interest. Through this system, CGA has the ability to get instant snapshots of the location and status of all vessels contracted to CGA members, day or night, from any web-enabled PC.

Near Shore Response Actions

Timing

- Put near shore assets on standby and deployment in accordance with planning based on the actual situation, actual trajectories and oil budgets
- VOO identification and training in advance of spill nearing shoreline if possible
- Outfitting of VOOs for specific missions
- Deployment of assets based on actual movement of oil

Considerations

- Water depth, vessel draft
- Shoreline gradient
- State of the oil
- Use of VOOs
- Distance of surf zone from shoreline

Surveillance

- Provide trained observer to direct skimming operations
- Continual surveillance of oil movement by remote sensing systems, aerial photography and visual confirmation
- Continual monitoring of vessel assets

Dispersant Use

- Generally will not be approved within 3 miles of shore or with less than 10 meters of water depth
- Approval would be at Regional Response Team level (Region 6)

Dedicated Near Shore skimming systems

- FRVs
- Egmopol and Marco SWS
- Operate with aerial spotter directing systems to observed oil slicks

VOO

- Use Cantium's contracted resources as applicable
- Industry vessel are usually best for deployment of Vessel of Opportunity Skimming Systems (VOSS)
- Acquire additional resources as needed
- Consider use of local assets, i.e. fishing and pleasure craft
- Expect mission specific and safety training to be required
- Plan with the US Coast Guard for vessel inspections
- Operate with aerial spotter directing systems to oil patches

Shoreline Protection Operations

Response Planning Considerations

- Review appropriate Area Contingency Plan(s)
- Locate and review appropriate Geographic Response and Site Specific Plans
- Refer to appropriate Environmentally Sensitive Area Maps
- Capability for continual analysis of trajectories run periodically during the response
- Environmental risk assessments (ERA) to determine priorities for area protection
- Time to acquire personnel and equipment and their availability
- Refer to the State of Louisiana Initial Oil Spill Response Plan, Deep Water Horizon, dated 2 May 2010, as a secondary reference
- Aerial surveillance of oil movement
- Pre-impact beach cleaning and debris removal
- Shoreline Cleanup Assessment Team (SCAT) operations and reporting procedures
- Boom type, size and length requirements and availability
- Possibility of need for In-situ burning in near shore areas
- Current wildlife situation, especially status of migratory birds and endangered species in the area
- Check for Archeological sites and arrange assistance for the appropriate state agency when planning operations the may impact these areas

Placement of boom

- Position boom in accordance with the information gained from references listed above and based on the actual situation
- Determine areas of natural collection and develop booming strategies to move oil into those areas
- Assess timing of boom placement based on the most current trajectory analysis and the availability of each type of boom needed. Determine an overall booming priority and conduct booming operations accordingly. Consider:
 - o Trajectories
 - Weather forecast
 - Oil Impact forecast
 - Verified spill movement
 - o Boom, manpower and vessel (shallow draft) availability
 - o Near shore boom and support material, (stakes, anchors, line)

Beach Preparation - Considerations and Actions

- Use of a 10 mile go/no go line to determine timing of beach cleaning
- SCAT reports and recommendations
- Determination of archeological sites and gaining authority to enter
- Monitoring of tide tables and weather to determine extent of high tides
- Pre cleaning of beaches by moving waste above high tide lines to minimize waste
- Determination of logistical requirements and arranging of waste removal and disposal

- Staging of equipment and housing of response personnel as close to the job site as possible to maximize on-site work time
- Boom tending, repair, replacement and security (use of local assets may be advantageous)
- Constant awareness of weather and oil movement for resource re-deployment as necessary
- Earthen berms and shoreline protection boom may be considered to protect sensitive inland areas
- Requisitioning of earth moving equipment
- Plan for efficient and safe use of personnel, ensuring:
 - o A continual supply of the proper Personal Protective Equipment
 - o Heating or cooling areas when needed
 - o Medical coverage
 - o Command and control systems (i.e. communications)
 - o Personnel accountability measures
- Remediation requirements, i.e., replacement of sands, rip rap, etc.
- Availability of surface washing agents and associated protocol requirements for their use (see National Contingency Plan Product Schedule for list of possible agents)
- Discussions with all stakeholders, i.e., land owners, refuge/park managers, and others as appropriate, covering the following:
 - Access to areas
 - o Possible response measures and impact of property and ongoing operations
 - o Determination of any specific safety concerns
 - o Any special requirements or prohibitions
 - o Area security requirements
 - o Handling of waste
 - o Remediation expectations
 - Vehicle traffic control
 - o Domestic animal safety concerns
 - o Wildlife or exotic game concerns/issues

Inland and Coastal Marsh Protection and Response Considerations and Actions

- All considered response methods will be weighed against the possible damage they may do to the marsh. Methods will be approved by the Unified Command only after
 - discussions with local Stakeholder, as identified above.

 o In-situ burn may be considered when marshes have been impacted
 - Passive clean up of marshes should considered and appropriate stocks of sorbent boom
- and/or sweep obtained.
- Response personnel must be briefed on methods to traverse the marsh, i.e.,
 - o use of appropriate vessel
 - o use of temporary walkways or road ways
- Discuss and gain approval prior cutting or moving vessels through vegetation
- Discuss use of vessels that may disturb wildlife, i.e, airboats
- Safe movement of vessels through narrow cuts and blind curves

- Consider the possibility that no response in a marsh may be best
- In the deployment of any response asset, actions will be taken to ensure the safest, most efficient operations possible. This includes, but is not limited to:
 - o Placement of recovered oil or waste storage as near to vessels or beach cleanup crews as possible.
 - o Planning for stockage of high use items for expeditious replacement
 - o Housing of personnel as close to the work site as possible to minimize travel time
 - o Use of shallow water craft
 - o Use of communication systems appropriate ensure command and control of assets
 - o Use of appropriate boom in areas that I can offer effective protection
 - o Planning of waste collection and removal to maximize cleanup efficiency
- Consideration or on-site remediation of contaminated soils to minimize replacement operations and impact on the area

Decanting Strategy

Recovered oil and water mixtures will typically separate into distinct phases when left in a quiescent state. When separation occurs, the relatively clean water phase can be siphoned or decanted back to the recovery point with minimal, if any, impact. Decanting therefore increases the effective on-site oil storage capacity and equipment operating time. FOSC/SOSC approval will be requested prior to decanting operations. This practice is routinely used for oil spill recovery.

CGA Equipment Limitations

The capability for any spill response equipment, whether a dedicated or portable system, to operate in differing weather conditions will be directly in relation to the capabilities of the vessel the system in placed on. Most importantly, however, the decision to operate will be based on the judgment of the Unified Command and/or the Captain of the vessel, who will ultimately have the final say in terminating operations. Skimming equipment listed below may have operational limits which exceed those safety thresholds. As was seen in the Deepwater Horizon (DWH) oil spill response, vessel skimming operations ceased when seas reached 5-6 feet and vessels were often recalled to port when those conditions were exceeded. Systems below are some of the most up-to-date systems available and were employed during the DWH spill.

Boom	3 foot seas, 20 knot winds
Dispersants	Winds more than 25 knots
	Visibility less than 3 nautical miles
	Ceiling less than 1,000 feet.
FRU	8 foot seas
HOSS Barge/OSRB	8 foot seas
Koseq Arms	8 foot seas
OSRV	4 foot seas

Environmental Conditions in the GOM

Louisiana is situated between the easterly and westerly wind belts, and therefore, experiences westerly winds during the winter and easterly winds in the summer. Average wind speed is generally 14-15 mph along the coast. Wave heights average 4 and 5 feet. However, during hurricane season, Louisiana has recorded wave heights ranging from 40 to 50 feet high and winds reaching speeds of 100 mph. Because much of southern Louisiana lies below sea level, flooding is prominent.

Surface water temperature ranges between 70 and 80°F during the summer months. During the winter, the average temperature will range from 50 and 60°F.

The Atlantic and Gulf of Mexico hurricane season is officially from 1 June to 30 November. 97% of all tropical activity occurs within this window. The Atlantic basin shows a very peaked season from August through October, with 78% of the tropical storm days, 87% of the minor (Saffir-Simpson Scale categories 1 and 2) hurricane days, and 96% of the major (Saffir-Simpson categories 3, 4 and 5) hurricane days occurring then. Maximum activity is in early to mid September. Once in a few years there may be a hurricane occurring "out of season" - primarily in May or December. Globally, September is the most active month and May is the least active month.

FIGURE 1 TRAJECTORY BY LAND SEGMENT

Trajectory of a spill and the probability of it impacting a land segment have been projected utilizing Cantium's WCD and information in the BOEM Oil Spill Risk Analysis Model (OSRAM) for the Central and Western Gulf of Mexico available on the BOEM website using 3, 10, and 30 day impact. The results are tabulated below.

Area/Block	OCS-G	Launch Area	Land Segment and/or Resource	Conditional Probability (%)
Sidetrack, complete, produce 1 well (CM-3) ST 23, Well No. S001	00386	C37	Terrebone, LA Lafourche, LA Jefferson, LA Plaquemines, LA	13 13 2 4
5.4 miles from shore			Cameron, LA Vermilion, LA Iberia, LA Terrebonne, LA Lafourche, LA Jefferson, LA Plaquemines, LA	1 2 1 18 15 3 9
			Matagorda, TX Brazoria, TX Galveston, TX Jefferson, TX Cameron, LA Vermilion, LA Iberia, La Terrebonne, LA Lafourche, LA Jefferson, LA Plaquemines, LA	1 1 1 1 6 4 1 20 16 4 10

WCD Scenario- <u>BASED ON WELL BLOWOUT DURING DRILLING OPERATIONS</u> (5.4 miles from shore)

34,857 bbls of crude oil (Volume considering natural weathering) API Gravity 27°

FIGURE 2 – Equipment Response Time to ST 23, Well No. S001

Dispersants/Surveillance

Dispersant/Surveillance	Dispersant Capacity (gal)	Persons Req.	From	Hrs to Procure	Hrs to Loadout	Travel to site	Total Hrs
			ASI				
Basler 67T	2000	2	Houma	2	2	0.3	4.3
DC 3	1200	2	Houma	2	2	0.3	4.3
DC 3	1200	2	Houma	2	2	0.3	4.3
Aero Commander	NA	2	Houma	2	2	0.3	4.3

Offshore Response

Offshore Equipment Pre-Determined Staging	EDRC	Storage Capacity	voo	Persons Required	From	Hrs to Procure	Hrs to Loadout	Hrs to GOM	Travel to Spill Site	Hrs to Deploy	Total Hrs
				C	GA						
HOSS Barge	76285	4000	3 Tugs	12	Harvey	6	0	12	4	2	24
95' FRV	22885	249	NA	6	Leeville	2	0	2	1	1	6
95' FRV	22885	249	NA	6	Venice	2	0	3	2.5	1	8.5
Boom Barge (CGA-300) 42" Auto Boom (25000')	NA	NA	1 Tug 50 Crew	4 (Barge) 2 (Per Crew)	Leeville	8	0	4	2	2	16
		Ente	erprise Marin	e Services LLC (A	vailable through	n contract wit	h CGA)				
CTCo 2603	NA	25000	1 Tug	6	Amelia	31	12	6	10	1	60
CTCo 2607	NA	23000	1 Tug	6	Amelia	31	12	6	10	1	60
CTCo 2608	NA	23000	1 Tug	6	Amelia	31	12	6	10	1	60
CTCo 2609	NA	23000	1 Tug	6	Amelia	31	12	6	10	1	60
CTCo 5001	NA	47000	1 Tug	6	Amelia	31	12	6	10	1	60

Staging Area: Fourchon

Offshore Equipment With Staging	EDRC	Storage Capacity	voo	Persons Req.	From	Hrs to Procure	Hrs to Loadout	Travel to Staging	Travel to Site	Hrs to Deploy	Total Hrs
					CGA						
FRU (1) + 100 bbl Tank (2)	4251	200	1 Utility	6	Morgan City	2	6	3	1	1	13
FRU (2) + 100 bbl Tank (4)	8502	400	2 Utility	12	Leeville	2	6	2	1	1	12
Hydro-Fire Boom	NA	NA	8 Utility	40	Harvey	0	24	3	1	6	34

Nearshore Response

Nearshore Equipment Pre-determined Staging	EDRC	Storage Capacity	voo	Persons Required	From	Hrs to Procure	Hrs to Loadout	Hrs to GOM	Travel to Spill Site	Hrs to Deploy	Total Hrs
	CGA										
Mid-Ship SWS	22885	249	NA	4	Venice	2	0	N/A	48	1	51
46' FRV	15257	65	NA	4	Venice	2	0	2	2	1	7
		En	terprise Mari	ne Services L	LC (Available through	contract with	n CGA)				
CTCo 2604	NA	20000	1 Tug	6	Amelia	25	12	6	16	1	60
CTCo 2605	NA	20000	1 Tug	6	Amelia	25	12	6	16	1	60
CTCo 2606	NA	20000	1 Tug	6	Amelia	25	12	6	16	1	60

Staging Area: Venice

Nearshore Equipment With Staging	EDRC	Storage Capacity	voo	Persons Req.	From	Hrs to Procure	Hrs to Load Out	Travel to Staging	Travel to Deployment	Hrs to Deploy	Total Hrs
					CGA						
SWS Egmopol	1810	100	NA	3	Galveston	2	2	13	2	1	20
SWS Egmopol	1810	100	NA	3	Morgan City	2	2	4.5	2	1	11.5
SWS Marco	3588	20	NA	3	Lake Charles	2	2	8	2	1	15
SWS Marco	3588	34	NA	3	Leeville	2	2	4.5	2	1	11.5
SWS Marco	3588	34	NA	3	Venice	2	2	2	2	1	7
Foilex Skim Package (TDS 150)	1131	50	1 Utility	3	Lake Charles	4	12	8	2	2	28
Foilex Skim Package (TDS 150)	1131	50	1 Utility	3	Galveston	4	12	13	2	2	33
Foilex Skim Package (TDS 150)	1131	50	1 Utility	3	Harvey	4	12	2	2	2	22
4 Drum Skimmer (Magnum 100)	680	100	1 Crew	3	Lake Charles	2	2	8	2	1	15
4 Drum Skimmer (Magnum 100)	680	100	1 Crew	3	Harvey	2	2	2	2	1	9
2 Drum Skimmer (TDS 118)	240	100	1 Crew	3	Lake Charles	2	2	8	2	1	15
2 Drum Skimmer (TDS 118)	240	100	1 Crew	3	Harvey	2	2	2	2	1	9

Shoreline Protection

Staging Area: Venice

Shoreline Protection Boom	voo	Persons Req.	Storage/Warehouse Location	Hrs to Procure	Hrs to Loadout	Travel to Staging	Travel to Deployment Site	Hrs to Deploy	Total Hrs
	AMPOL (available through Letter of Intent)								
34,050' 18" Boom	13 Crew	26	New Iberia, LA	2	2	4.1	2	12	22.1
12,850' 18" Boom	7 Crew	14	Chalmette, LA	2	2	3	2	6	15
900' 18" Boom	1 Crew	2	Morgan City, LA	2	2	3	2	2	11
30,000' 18" Boom	13 Crew	26	Harvey, LA	2	2	3	2	12	21
1,700' 18" Boom	2 Crew	4	Venice, LA	2	2	5	2	2	13
14,750' 18" Boom	7 Crew	14	Port Arthur, TX	2	2	9	2	6	21
			OMI Environmental	(available thro	ugh Letter of	Intent)			
12,500' 18" Boom	6 Crew	12	New Iberia, LA	1	1	4	2	3	11
6,400' 18" Boom	3 Crew	6	Houston, TX	1	1	11	2	3	18
3,500' 18" Boom	2 Crew	4	Port Arthur, TX	1	1	9	2	3	16
4,000' 18" Boom	2 Crew	4	Longview, TX	1	1	13	2	3	20
4,850' 18" Boom	2 Crew	4	Belle Chasse, LA	1	1	3	2	3	10
8,000' 18" Boom	3 Crew	6	Port Allen, LA	1	1	5	2	3	12
2,000' 18" Boom	1 Crew	2	Houma, LA	1	1	2	2	3	9
2,500' 18" Boom	1 Crew	2	Morgan City, LA	1	1	3	2	3	10
1,600' 18" Boom	1 Crew	2	Gonzalez, LA	1	1	4	2	3	11
1,900' 18" Boom	1 Crew	2	St. James, LA	1	1	3	2	3	10
2,000' 18" Boom	1 Crew	2	Galliano, LA	1	1	1	2	3	8
1,000' 18" Boom	1 Crew	2	St. Rose, LA	1	1	3	2	3	10
1,000' 18" Boom	1 Crew	2	Hackberry, LA	1	1	8	2	3	15
5,800' 18" Boom	3 Crew	6	Venice, LA	1	1	5	2	3	12
13,300' 18" Boom	6 Crew	12	Harvey, LA	1	1	3	2	3	10

Wildlife Response	EDRC	Storage Capacity	voo	Persons Req.	From	Hrs to Procure	Hrs to Loadout	Travel to Staging	Travel to Deployment	Hrs to Deploy	Total Hrs
					CGA	=					
Wildlife Support Trailer	NA	NA	NA	2	Harvey	2	2	2	1	2	9
Bird Scare Guns (24)	NA	NA	NA	2	Harvey	2	2	2	1	2	9
Bird Scare Guns (12)	NA	NA	NA	2	Galveston	2	2	13	1	2	20
Bird Scare Guns (12)	NA	NA	NA	2	Aransas Pass	2	2	18	1	2	25
Bird Scare Guns (48)	NA	NA	NA	2	Lake Charles	2	2	8	1	2	15
Bird Scare Guns (24)	NA	NA	NA	2	Leeville	2	2	4.4	1	2	11.4

Response Asset	Total
Offshore EDRC	134,808
Offshore Recovered Oil Capacity	146,098
Nearshore / Shallow Water EDRC	57,759
Nearshore / Shallow Water Recovered Oil Capacity	61,152

SECTION 10 ENVIRONMENTAL MONITORING INFORMATION

10.1 MONITORING SYSTEMS

Cantium will utilize a mat style Jack-up rig to drill the wells associated with this plan and it's very atypical for marine life to become entangled or entrapped in this style of structure. As a precaution, lines extending into the water will be minimized. Any hoses extending to the water's surface will be configured to minimize the chances of entanglement by marine life. As part of daily pollutions observations, our HSE representative will be trained to look for entangled marine life and take appropriate action.

Cantium will monitor beyond the 157m zone noted in the 2020 Biological Opinion for marine life both before and during the proposed pile driving operations, if applicable; however, Cantium is only expecting to monitor within the 157m zone for pile driving activities. The peak sound level during pile-driving will be below the limit for temporary and permanent hearing loss noted in Table 72 of the 2020 Biological Opinion. Cantium will utilize soft start techniques when initiating pile driving.

10.2 INCIDENTAL TAKES

There is no reason to believe that any of the endangered species or marine mammals as listed in the Endangered Species Act (ESA) will be "taken" as a result of the operations proposed under this plan.

It has been documented that the use of explosives and/or seismic devices can affect marine life. Operations proposed in this plan will not be utilizing either of these devices.

Cantium will adhere to the requirements as set forth in the following documents, as applicable, to avoid or minimize impacts to any of the species listed in the ESA as a result of the operations conducted herein:

- Appendices to the Biological Opinion on the Federally Regulated Oil and Gas Program in the Gulf of Mexico issued on March 13, 2020
 - Appendix A: "Seismic Survey Mitigation and Protected Species Observer Protocols"
 - Appendix B: "Marine Trash and Debris Awareness and Elimination Survey Protocols"
 - Appendix C: "Vessel Strike Avoidance and Injured/Dead Aquatic Protected Species Reporting Protocols"
 - Appendix J: "Sea Turtle Handling and Resuscitation Guidelines"

10.3 FLOWER GARDEN BANKS NATIONAL MARINE SANCTUARY

South Timbalier Block 23 is not located in the Flower Garden Banks National Marine Sanctuary; therefore, relevant information is not required in this DOCD.

SECTION 11 LEASE STIPULATIONS INFORMATION

Development activities are subject to the following stipulations attached to Leases OCS 00386 / OCS 00370, South Timbalier Block 23 / Bay Marchand Block 3.

11.1 MARINE PROTECTED SPECIES

In accordance with the Federal Endangered Species Act and the Marine Mammal Protection Act, Cantium will:

- (a) Collect and remove flotsam resulting from activities related to exploration, development, and production of this lease;
- (b) Post signs in prominent places on all vessels and platforms used as a result of activities related to exploration, development, and production of this lease detailing the reasons (legal and ecological) why release of debris must be eliminated;
- (c) Observe for marine mammals and sea turtles while on vessels, reduce vessel speed to 10 knots or less when assemblages of cetaceans are observed, and maintain a distance of 90 meters or greater from whales, and a distance of 45 meters or greater from small cetaceans and sea turtles;
- (d) Employ mitigation measures prescribed by BOEM/BSEE or the National Marine Fisheries Service (NMFS) for all seismic surveys, including the use of an "exclusion zone" based upon the appropriate water depth, ramp-up and shutdown procedures, visual monitoring, and reporting;
- (e) Identify important habitats, including designated critical habitat, used by listed species (e.g., sea turtle nesting beaches, piping plover critical habitat), in oil spill contingency planning and require the strategic placement of spill cleanup equipment to be used only by personnel trained in less-intrusive cleanup techniques on beaches and bay shores; and
- (f) Immediately report all sightings and locations of injured or dead protected species (e.g., marine mammals and sea turtles) to the appropriate stranding network. If oil and gas industry activity is responsible for the injured or dead animal (e.g., because of a vessel strike), the responsible parties should remain available to assist the stranding network. If the injury or death was caused by a collision with the lessee's vessel, the lessee must notify BOEM within 24 hours of the strike.

BOEM and BSEE issue Notices to Lessees (NTLs), which more fully describe measures implemented in support of the above-mentioned implementing statutes and regulations, as well as measures identified by the U.S. Fish and Wildlife Service and NMFS arising from, among others, conservation recommendations, rulemakings pursuant to the MMPA, or consultation. The lessee and its operators, personnel, and subcontractors, while undertaking activities authorized under this lease, must implement and comply with the specific mitigation measures outlined in NTL No. 2016-BOEM-G01, "Vessel Strike Avoidance and Injured/Dead Protected

Cantium, LLC

Section 11 – Pg. 19 of 28

Species Reporting;" NTL No. 2016-BOEM-G02, "Implementation of Seismic Survey Mitigation Measures and Protected Species Observer Program;" and NTL No. 2015-BSEE-G03, "Marine Trash and Debris Awareness and Elimination." At the lessee's option, the lessee, its operators, personnel, and contractors may comply with the most current measures to protect species in place at the time an activity is undertaken under this lease, including but not limited to new or updated versions of the NTLs identified in this paragraph. The lessee and its operators, personnel, and subcontractors will be required to comply with the mitigation measures, identified in the above referenced NTLs, and additional measures in the conditions of approvals for their plans or permits.

11.2 SPECIAL CONDITION 8(g) AREA

South Timbalier Block 23 is located within the boundary of the "8(g) Zone" established for joint review by the designated state agency for comments on the proposed activity to determine if the activities impact a common reservoir overlying state and federal acreage. Therefore, Cantium will submit the required surface and bottomhole location information to the Louisiana Governor's Office in order to make this determination.

SECTION 12 ENVIRONMENTAL MITIGATION MEASURES INFORMATION

12.1 MEASURES TAKEN TO AVOID, MINIMIZE, AND MITIGATE IMPACTS

Cantium will adhere to the requirements as set forth in the following documents, as applicable, to avoid or minimize impacts to any marine and coastal environments and habitats, biota, and threatened and endangered species:

- Appendices to the Biological Opinion on the Federally Regulated Oil and Gas Program in the Gulf of Mexico issued on March 13, 2020
 - Appendix A: "Seismic Survey Mitigation and Protected Species Observer Protocols"
 - o Appendix B: "Marine Trash and Debris Awareness and Elimination Survey Protocols"
 - Appendix C: "Vessel Strike Avoidance and Injured/Dead Aquatic Protected Species Reporting Protocols"
 - Appendix J: "Sea Turtle Handling and Resuscitation Guidelines"

Cantium will utilize a mat style Jack-up rig to drill the wells associated with this plan and it's very atypical for marine life to become entangled or entrapped in this style of structure. As a precaution, lines extending into the water will be minimized. Any hoses extending to the water's surface will be configured to minimize the chances of entanglement by marine life. As part of daily pollutions observations, our HSE representative will be trained to look for entangled marine life and take appropriate action.

Cantium will monitor beyond the 157m zone noted in the 2020 Biological Opinion for marine life both before and during the proposed pile driving operations, if applicable; however, Cantium is only expecting to monitor within the 157m zone for pile driving activities. The peak sound level during pile-driving will be below the limit for temporary and permanent hearing loss noted in Table 72 of the 2020 Biological Opinion. Cantium will utilize soft start techniques when initiating pile driving.

12.2 INCIDENTAL TAKES

Cantium will adhere to the requirements set forth in the following documents, as applicable, to avoid or minimize impacts to any of the species listed in the Endangered Species Act (ESA) as a result of the operations conducted herein:

- Appendices to the Biological Opinion on the Federally Regulated Oil and Gas Program in the Gulf of Mexico issued on March 13, 2020
 - Appendix A: "Seismic Survey Mitigation and Protected Species Observer Protocols"
 - o Appendix B: "Marine Trash and Debris Awareness and Elimination Survey Protocols"
 - Appendix C: "Vessel Strike Avoidance and Injured/Dead Aquatic Protected Species Reporting Protocols"
 - o Appendix J: "Sea Turtle Handling and Resuscitation Guidelines"



SECTION 13 RELATED FACILITIES AND OPERATIONS INFORMATION

13.1 RELATED OCS FACILITIES AND OPERATIONS

The subject well will be produced from existing Platform SJ. A 6-inch oil lease term pipeline (Segment No. 11602) approximately 8,516 feet in length is installed to transport produced oil from Platform SJ to Platform S in South Timbalier Block 23.

13.2 TRANSPORTATION SYSTEM

Hydrocarbon production will be transported as described above.

13.3 PRODUCED LIQUID HYDROCARBONS TRANSPORTATION VESSELS

There will not be any transfers of liquid hydrocarbons other than via pipeline.

SECTION 14 SUPPORT VESSELS AND AIRCRAFT INFORMATION

14.1 GENERAL

The most practical, direct route from the shorebase as permitted by weather and traffic conditions will be utilized. The drilling unit, vessels, crew boats and supply boats associated with the operations proposed in this plan will not transit the Bryde's whale area. Information regarding the vessels and aircraft to be used to support the proposed activities is provided in the table below.

Туре	Maximum Fuel Tank Capacity	Maximum Number in Area at Any Time (drlg / prod)	Trip Frequency or Duration (drlg / prod)
Tug boat	59,548 gal	2/0	2 total / 0
Supply boat	7,240 gal	2/1	7 per week / 2 per week
Helicopter	560 gal	As required	As required

14.2 DIESEL OIL SUPPLY VESSELS

Information regarding vessels to be used to supply diesel oil for fuel and other purposes is provided in the table below.

Size of Fuel Supply	Capacity of Fuel	Frequency of Fuel	Route Fuel Supply
Vessel (ft)	Supply Vessel	Transfers	Vessel Will Take
180'	1,500 bbls	weekly	Shortest route from Shorebase to block

14.3 DRILLING FLUID TRANSPORTATION

Drilling fluid transportation information is not required to be submitted with this plan.

14.4 SOLID AND LIQUID WASTE TRANSPORTATION

A table, "Wastes You Will Transport and/or Dispose of Onshore," is included as **Attachment 14-A.**

14.5 VICINITY MAP

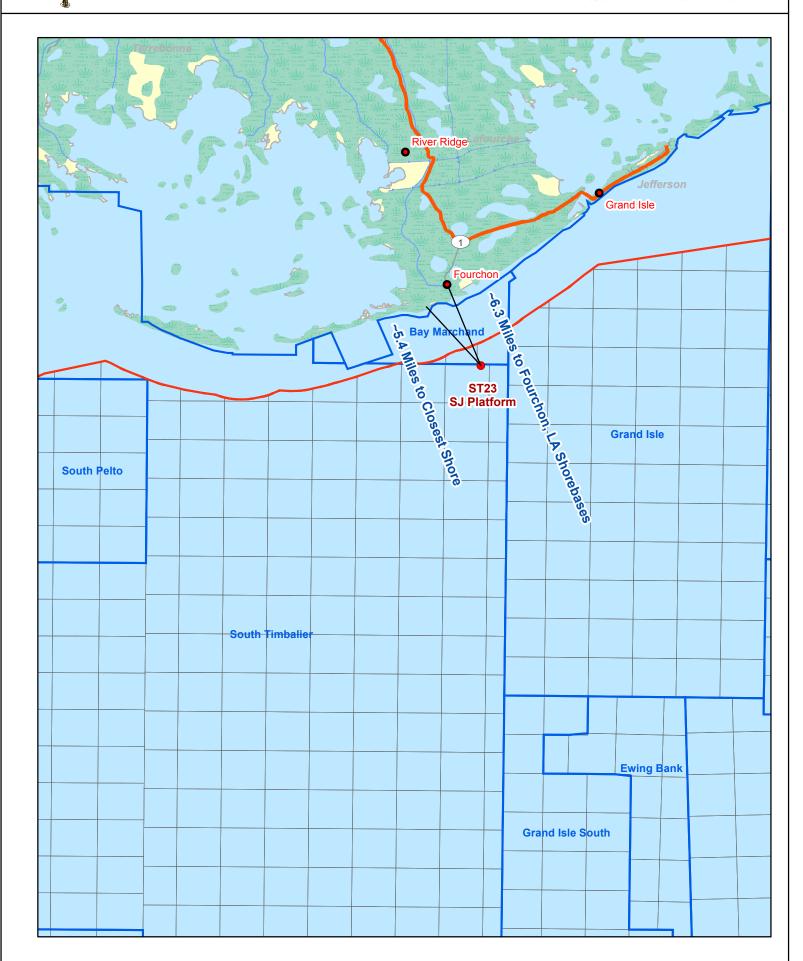
A vicinity map showing the location of the activities proposed herein relative to the shoreline with the distance of the proposed activities from the shoreline and the primary routes of the support vessels and aircraft that will be used when traveling between the onshore support facilities and the platform is included as **Attachment 14-B**.

Attachment 14-A WASTE AND SURPLUS ESTIMATED TO BE TRANSPORTED AND/OR DISPOSED OF ONSHORE

Projected generated waste		Solid and Liquid Wastes transportation	Waste Disposal			
Type of Waste	Composition	Transport Method	Name/Location of Facility	Amount	Disposal Method	
drilling occur ? If yes, fill in the muds a	nd cuttings.					
Water-based drilling fluid or mud	NA				1	
Synthetic-based drilling fluid or mud	NA					
Oil-based drilling fluid or mud	NA					
Cuttings wetted with water-based fluid	NA					
Cuttings wetted with synthetic-based fluid	NA			_		
Cuttings wetted with oil-based fluids	NA					
you produce hydrocarbons? If yes fill in	for produced sand.					
Produced sand	NA					
you have additional wastes that are not not not not not appropriate rows.						
Trash and debris	Plastic, paper, aluminum	barged in a storage bin	WM, Fourchon, LA	15,000 lbs/well	Recycled or Land fi	
Used oil	Oil	barged in 55 gal drums	EcoServices, LLC, Fourchon, LA	30 drums/well	Recycled	
Wash water	Water	Below deck storage tanks on offshore support vessels	EcoServices, LLC, Fourchon, LA	2,500 bbls/well	Disposal	
Chemical product wastes	Misc.	barged in a storage bin	EcoServices, LLC, Fourchon, LA	1,000 lbs/well	Disposal	

Vicinity Map South Timbalier 23

Cantium, LLC



SECTION 15 ONSHORE SUPPORT FACILITIES INFORMATION

15.1 GENERAL

The onshore facilities to be used to provide supply and service support for the proposed activities are provided in the table below.

Name	Location	Existing/New/Modified
Fourchon C-Port-1	Fourchon, Louisiana	Existing
PHI Helicopters	Fourchon, Louisiana	Existing

15.2 SUPPORT BASE CONSTRUCTION OR EXPANSION

There will be no new construction of an onshore support base, nor will Cantium expand the existing shorebase as a result of the operations proposed in this DOCD.

15.3 SUPPORT BASE CONSTRUCTION OR EXPANSION TIMETABLE

A support base construction or expansion timetable is not required for the activities proposed in this plan.

15.4 WASTE DISPOSAL

A table, "Wastes You Will Transport and/or Dispose of Onshore," is included as **Attachment 14- A.**

SECTION 16 COASTAL ZONE MANAGEMENT (CZM) INFORMATION

Coastal Zone Management certification is not required for activities proposed in this plan.

SECTION 17 ENVIRONMENTAL IMPACT ANALYSIS (EIA)

The Environmental	impact Analysis	s is included as	Attachment 17-A.

Cantium, LLC (Cantium)

Supplemental Development Operations Coordination Document South Timbalier Block 23 OCS-G 00386

(A) IMPACT PRODUCING FACTORS

ENVIRONMENTAL IMPACT ANALYSIS WORKSHEET

Environment Resources	Impact Producing Factors (IPFs) Categories and Examples Refer to recent GOM OCS Lease Sale EIS for a more complete list of IPFs									
	Emissions (air, noise, light, etc.)	Effluents (muds, cutting, other discharges to the water column or seafloor)	Physical disturbances to the seafloor (rig or anchor emplacements, etc.)	Wastes sent to shore for treatment or disposal	Accidents (e.g., oil spills, chemical spills, H ₂ S releases)	Discarded Trash & Debris				
Site-specific at Offshore Location										
Designated topographic features		(1)	(1)		(1)					
Pinnacle Trend area live bottoms		(2)	(2)		(2)					
Eastern Gulf live bottoms		(3)	(3)		(3)					
Benthic communities			(4)							
Water quality		X	X		X					
Fisheries		X	X		X					
Marine Mammals	X(8)	X			X(8)	X				
Sea Turtles	X(8)	X			X(8)	X				
Air quality	X(9)									
Shipwreck sites (known or potential)			(7)							
Prehistoric archaeological sites			(7)							
Vicinity of Offshore Location		l.								
Essential fish habitat		X	X		X(6)					
Marine and pelagic birds	X				X	X				
Public health and safety					(5)					
Coastal and Onshore										
Beaches					X(6)	X				
Wetlands					X(6)					
Shore birds and coastal nesting birds					X(6)	X				
Coastal wildlife refuges					X					
Wilderness areas					X					

Footnotes for Environmental Impact Analysis Matrix

- 1) Activities that may affect a marine sanctuary or topographic feature. Specifically, if the well or platform site or any anchors will be on the seafloor within the:
 - o 4-mile zone of the Flower Garden Banks, or the 3-mile zone of Stetson Bank;
 - o 1000-meter, 1-mile or 3-mile zone of any topographic feature (submarine bank) protected by the Topographic Features Stipulation attached to an OCS lease;
 - o Essential Fish Habitat (EFH) criteria of 500 feet. from any no-activity zone; or
 - Proximity of any submarine bank (500 foot buffer zone) with relief greater than two meters that is not protected by the Topographic Features Stipulation attached to an OCS lease.
- 2) Activities with any bottom disturbance within an OCS lease block protected through the Live Bottom (Pinnacle Trend) Stipulation attached to an OCS lease.
- 3) Activities within any Eastern Gulf OCS block where seafloor habitats are protected by the Live Bottom (Low-Relief) Stipulation attached to an OCS lease.
- 4) Activities on blocks designated by the BOEM as being in water depths 300 meters or greater.
- 5) Exploration or production activities where H₂S concentrations greater than 500 ppm might be encountered.
- 6) All activities that could result in an accidental spill of produced liquid hydrocarbons or diesel fuel that you determine would impact these environmental resources. If the proposed action is located a sufficient distance from a resource that no impact would occur, the EIA can note that in a sentence or two.
- 7) All activities that involve seafloor disturbances, including anchor emplacements, in any OCS block designated by the BOEM as having high-probability for the occurrence of shipwrecks or prehistoric sites, including such blocks that will be affected that are adjacent to the lease block in which your planned activity will occur. If the proposed activities are located a sufficient distance from a shipwreck or a prehistoric site that no impact would occur, the EIA can note that in a sentence or two.
- 8) All activities that you determine might have an adverse effect on endangered or threatened marine mammals or sea turtles or their critical habitats.
- 9) Production activities that involve transportation of produced fluids to shore using shuttle tankers or barges.

TABLE 1: THREATENED AND ENDANGERED SPECIES, CRITICAL HABITAT, AND MARINE MAMMAL INFORMATION

The federally listed endangered and threatened species potentially occurring in the lease area and along the Gulf Coast are provided in the table below

Species	Scientific Name	Status	Potential Presence		Critical Habitat Designated in the	Gulf of Mexico Range	
			Lease Area	Coastal	Gulf of Mexico		
Marine Mammals							
Manatee, West Indian	Trichechus manatus latirostris	T		X	Florida (peninsular)	Coastal Louisiana, Mississippi, Alabama, and Florida	
Whale, Blue	Balaenoptera masculus	Е	\mathbf{X}^*		None	GOM	
Whale, Bryde's	Balaenoptera edeni	Е	X		None	Eastern GOM	
Whale, Fin	Balaenoptera physalus	Е	\mathbf{X}^*		None	GOM	
Whale, Humpback	Megaptera novaeangliae	Е	\mathbf{X}^*		None	GOM	
Whale, North Atlantic Right	Eubalaena glacialis	Е	X^*		None	GOM	
Whale, Sei	Balaenopiera borealis	Е	\mathbf{X}^*		None	GOM	
Whale, Sperm	Physeter catodon (=macrocephalus)	Е	X		None	GOM	
Terrestrial Mammals							
Mouse, Beach (Alabama, Choctawatchee, Perdido Key, St. Andrew)	Peromyscus polionotus	E	-	X	Alabama, Florida (panhandle) beaches	Alabama, Florida (panhandle) beaches	
Birds						1	
Plover, Piping	Charadrius melodus	T	-	X	Coastal Texas, Louisiana, Mississippi, Alabama and Florida (panhandle)	Coastal GOM	
Crane, Whooping	Grus Americana	Е	-	X	Coastal Texas	Coastal Texas and Louisiana	
Crane, Mississippi sandhill	Grus canadensis pulla	Е	-	X	Coastal Mississippi	Coastal Mississippi	
Curlew, Eskimo	Numenius borealis	Е	-	X	none	Coastal Texas	
Falcon, Northern Aplomado	Falco femoralis septentrionalis	Е	-	X	none	Coastal Texas	
Knot, Red	Calidris canutus rufa	T	-	X	None	Coastal GOM	
Stork, Wood	Mycteria americana	T	-	X	None	Coastal Alabama and Florida	

Species	Scientific Name	Status	Potential Presence		Critical Habitat Designated in the	Gulf of Mexico Range	
			Lease Area	Coastal	Gulf of Mexico		
Reptiles							
Sea Turtle, Green	Chelonia mydas	T/E***	X	X	None	GOM	
Sea Turtle, Hawksbill	Eretmochelys imbricata	Е	X	X	None	GOM	
Sea Turtle, Kemp's Ridley	Lepidochelys kempli	Е	X	X	None	GOM	
Sea Turtle, Leatherback	Dermochelys coriacea	Е	X	X	None	GOM	
Sea Turtle, Loggerhead	Caretta caretta	Т	X	X	Texas, Louisiana, Mississippi, Alabama, Florida	GOM	
Fish							
Sturgeon, Gulf	Acipenser oxyrinchus	T	X	X	Coastal Louisiana, Mississippi,	Coastal Louisiana, Mississippi,	
	(=oxyrhynchus) desotoi				Alabama and Florida (panhandle)	Alabama and Florida (panhandle)	
Shark, Oceanic Whitetip	Carcharhinus	Е	X	_	None	GOM	
	longimanus						
Sawfish, Smalltooth	Pristis pectinata	Е	-	X	None	Florida	
Grouper, Nassau	Epinephelus striatus	T	-	X	None	Florida	
Ray, Giant Manta	Manta birostris	Е	X		None	GOM	
Corals							
Coral, Elkhorn	Acopora palmate	T	X**	X	Florida Keys and Dry Tortugas	Flower Garden Banks, Florida, and the Caribbean	
Coral, Staghorn	Acopora cervicornis	T	X	X	Florida	Flower Garden Banks, Florida,	
Corai, Stagnom	Acopora cervicornis	1	Λ	Λ	Tiorida	and the Caribbean	
Coral, Boulder Star	Orbicella franksi	T	X	X	none	Flower Garden Banks and Florida	
Coral, Lobed Star	Orbicella annularis	T	X	X	None	Flower Garden Banks and	
,						Caribbean	
Coral, Mountainous Star	Orbicella faveolata	T	X	X	None	Flower Garden Banks and Gulf of	
						Mexico	
Coral, Rough Cactus	Mycetophyllia ferox	T	-	X	None	Florida and Southern Gulf of	
-						Mexico	

Abbreviations: E = Endangered; T = Threatened

^{*} The Blue, Fin, Humpback, North Atlantic Right, and Sei Whales are rare or extralimital in the Gulf of Mexico and are unlikely to be present in the lease area.

^{**} According to the 2017 EIS, Elkhorn Coral, while uncommon, has been found in the Flower Garden Banks. (BOEM 2017-009)

^{***} Green Sea Turtles are considered threatened throughout the Gulf of Mexico; however, the breeding population off the coast of Florida is considered endangered.

(B) ANALYSIS

Site-Specific at South Timbalier Block 23

Proposed operations consist of the drilling, completion, testing, and placing into production of two wells, #SJ026 and #SJ027, from existing platform SJ. Operations will be conducted with a Jack-up Rig, the Enterprise 205 or an equivalent type of rig.

There are no seismic surveys or pipelines making landfall associated with the operations covered by this Plan. The operations proposed will utilize pile-driving. Cantium will drive two 26" conductors with an S-90 hammer. It is expected to take 1,200 strikes at 200 strikes per foot to set the conductors. Pile driving activities are expected to last no longer than 72 hours with brief periods (2-3 hours) of welding and Nondestructive Evaluation.

1. Designated Topographic Features

Potential IPFs on topographic features include physical disturbances to the seafloor, effluents, and accidents.

Physical disturbances to the seafloor: South Timbalier Block 23 is 45 miles from the closest designated Topographic Features Stipulation Block (Sackett Bank); therefore, no adverse impacts are expected.

Effluents: South Timbalier Block 23 is 45 miles from the closest designated Topographic Features Stipulation Block (Sackett Bank); therefore, no adverse impacts are expected.

Accidents: It is unlikely that an accidental surface or subsurface spill would occur from the proposed operations (refer to statistics in Item 5, Water Quality). Oil spills cause damage to benthic organisms only if the oil contacts the organisms. Oil from a surface spill can be driven into the water column; measurable amounts have been documented down to a 10 meter depth. At this depth, the oil is found only at concentrations several orders of magnitude lower than the amount shown to have an effect on corals. Because the crests of topographic features in the Northern Gulf of Mexico are found below 10 meters, oil from a surface spill is not expected to reach their sessile biota. Oil from a subsurface spill is not applicable due to the distance of these blocks from a topographic area. The operations proposed in this plan will be covered by Cantium's Regional OSRP (refer to information submitted in Section 9).

If dispersants were utilized as a response method, the fate and effects of spilled oil would be impacted. Dispersants have been utilized in previous spill response efforts and were used extensively in the response to the Deepwater Horizon oil spill, with both surface and subsurface applications. Reports on dispersant usage on surface oil indicate that a majority of the dispersed oil remains in the top 10 meters of the water column, with 60 percent of the oil in the

top two meters of water (McAuliffe et al, 1981; Lewis and Aurand, 1997; OCS Report BOEM 2017-007). Lubchenco et al. (2010) report that most chemically dispersed surface oil from the Deepwater Horizon explosion and oil spill remained in the top six meters of the water column where it mixed with surrounding waters and biodegraded (BOEM 2017-007). None of the topographic features or potentially sensitive biological features in the GOM are shallower than 10 meters (33 feet), and only the Flower Garden Banks are shallower than 20 meters (66 feet).

In one extraordinary circumstance with an unusual combination of meteorological and oceanographic conditions, a tropical storm forced a large volume of Deepwater Horizon oil spill-linked surface oil/dispersant mixture to as deep as 75 meters (246 feet), causing temporary exposure to mesophotic corals in the Pinnacle Trend area and leading to some coral mortality and sublethal impacts (Silva et al., 2015; BOEM 2017-007).

Additionally, concentrations of dispersed and dissolved oil in the Deepwater Horizon oil-spill subsea plume were reported to be in the parts per million range or less and were generally lower away from the water's surface and away from the well head (Adcroft et al., 2010; Haddad and Murawski, 2010; Joint Analysis Group, 2010; Lubchenco et al, 2010; BOEM 2017-007).

In the case of subsurface spills like a blowout or pipeline leak, dispersants may be injected at the seafloor. This will increase oil concentrations near the source but tend to decrease them further afield, especially at the surface. Marine organisms in the lower water column will be exposed to an initial increase of water-soluble oil compounds that will dilute in the water column over time (Lee et al., 2013a; NAS 2020).

Dispersant application involves a trade-off between decreasing the risk to the surface and shoreline habitat and increasing the risk beneath the surface. The optimal trade-off must account for various factors, including the type of oil spilled, the spill volume, the weather and sea state, the water depth, the degree of turbulence, and the relative abundance and life stages of organisms (NRC, 2005; NAS 2020).

Chemical dispersants may increase the risk of toxicity to subsurface organisms by increasing bioavailability of the oil. However, it is important to note that at the 1:20 dispersant-to-oil ratio -recommended for use during response operations, the dispersants currently approved for use are far less acutely toxic than oil is. Toxicity of chemically dispersed oil is primarily due to the oil itself and its enhanced bioavailability (Lee et al., 2015; NAS 2020).

With the exception of special Federal management areas or designated exclusion areas, dispersants have been preapproved for surface use, which provides the USCG On-Scene Coordinator with the authority to approve the use of dispersants. However, that approval would only be granted upon completion of the protocols defined in the appropriate Area

Contingency Plan (ACP) and the Regional Response Team (RRT) Dispersant Plan. The protocols include conducting an environmental benefit analysis to determine if the dispersant use will prevent a substantial threat to the public health or welfare or minimize serious environmental damage. The Regional Response Team would be notified immediately to provide technical support and guidance in determining if the dispersant use meets the established criteria and provide an environmental benefit. Additionally, there is currently no preapproval for subsea dispersant injection and the USCG On-Scene Coordinator must approve use of this technology before any subsea application. Due to the unprecedented volume of dispersants applied for an extended period of time, the U.S. National Response Team has developed guidance for atypical dispersant operations to ensure that planning and response activities will be consistent with national policy (BOEM 2017-007).

Dispersants were used extensively in the response to the Deepwater Horizon oil spill, both surface and sub-surface applications. However, during a May 2016 significant oil spill (approximately 1,926 barrels) in the Gulf of Mexico dispersants were not utilized as part of the response. The Regional Response Team was consulted and recommended that dispersants not be used, despite acknowledging the appropriate protocols were correctly followed and that there was a net environmental benefit in utilizing dispersants. This demonstrates that the federal authorities (USCG and RRT) will be extremely prudent in their decision-making regarding dispersant use authorizations.

Due to the distance of these blocks from a topographic area and the coverage of the operations proposed in this plan by Cantium's Regional OSRP (refer to information submitted in **Section 9**), impacts to topographic features from surface or sub-surface oil spills are not expected.

There are no other IPFs (including emissions and wastes sent to shore for treatment or disposal) from the proposed operations that are likely to impact topographic features.

2. Pinnacle Trend Area Live Bottoms

Potential IPFs on pinnacle trend area live bottoms from the proposed operations include physical disturbances to the seafloor, emissions (noise / sound), effluents, and accidents.

Physical disturbances to the seafloor: South Timbalier Block 23 is 103.2 miles from the closest live bottom (pinnacle trend) area; therefore, no adverse impacts are expected.

Emissions (noise / sound): All routine OCS oil-and gas-related activities have some element of sound generation. Common sound sources include propeller cavitation, rotating machinery, and reciprocating machinery, which are associated with routine OCS oil-and gas-related activities such as vessel traffic, drilling, construction, and oil and gas production, processing, and transport. Sound introduced into the marine environment as a result of human activities

has the potential to affect marine organisms. Although there is little information available on sound detection and sound-mediated behaviors for marine invertebrates, the overall impacts on pinnacle and low-relief feature communities from anthropogenic noise are expected to be negligible (BOEM 2017-009). Additionally, South Timbalier Block 23 is 103.2 miles from the closest live bottom (pinnacle trend) area; therefore, no adverse impacts are expected.

Effluents: South Timbalier Block 23 is 103.2 miles from the closest live bottom (pinnacle trend) area; therefore, no adverse impacts are expected.

Accidents: It is unlikely that an accidental surface or subsurface spill would occur from the proposed operations (refer to statistics in Item 5, Water Quality). Oil spills have the potential to foul benthic communities and cause lethal and sublethal effects on live bottom organisms. Oil from a surface spill can be driven into the water column; measurable amounts have been documented down to a 10 meter depth. At this depth, the oil is found only at concentrations several orders of magnitude lower than the amount shown to have an effect on marine organisms. Oil from a subsurface spill is not expected to impact pinnacle trend area live bottoms due to the distance of these blocks from a live bottom (pinnacle trend) area and the coverage of the. operations proposed in this plan by Cantium's Regional OSRP (refer to information submitted in Section 9).

If dispersants were utilized as a response method, the fate and effects of spilled oil would be impacted. A detailed discussion on dispersants, their usage during the Deepwater Horizon oil spill, and their impacts on different levels of benthic communities can be found in **Item 1**.

There are no other IPFs (including wastes sent to shore for treatment or disposal) from the proposed operations that are likely to impact a live bottom (pinnacle trend) area.

3. Eastern Gulf Live Bottoms

Potential IPFs on Eastern Gulf live bottoms from the proposed operations include physical disturbances to the seafloor, emissions (noise / sound), effluents, and accidents.

Physical disturbances to the seafloor: South Timbalier Block 23 is not located in an area characterized by the existence of live bottoms, and this lease does not contain a Live-Bottom Stipulation requiring a photo documentation survey and survey report.

Emissions (noise / sound): All routine OCS oil-and gas-related activities have some element of sound generation. Common sound sources include propeller cavitation, rotating machinery, and reciprocating machinery, which are associated with routine OCS oil-and gas-related activities such as vessel traffic, drilling, construction, and oil and gas production, processing, and transport. Sound introduced into the marine environment as a result of human activities

has the potential to affect marine organisms. Although there is little information available on sound detection and sound-mediated behaviors for marine invertebrates, the overall impacts on pinnacle and low-relief feature communities from anthropogenic noise are expected to be negligible (BOEM 2017-009). Additionally, South Timbalier Block 23 is not located in an area characterized by the existence of live bottoms; therefore, no adverse impacts are expected.

Effluents: South Timbalier Block 23 is not located in an area characterized by the existence of live bottoms; therefore, no adverse impacts are expected.

Accidents: It is unlikely that an accidental surface or subsurface spill would occur from the proposed operations (refer to statistics in **Item 5**, Water Quality). Oil spills cause damage to live bottom organisms only if the oil contacts the organisms. Oil from a surface spill can be driven into the water column; measurable amounts have been documented down to a 10 meter depth. At this depth, the oil is found only at concentrations several orders of magnitude lower than the amount shown to have an effect on marine invertebrates. Oil from a subsurface spill is not expected to impact Eastern Gulf live bottoms due to the distance of these blocks from a live bottom area and coverage of the operations proposed in this plan by Cantium's Regional OSRP (refer to information submitted in **Section 9**).

If dispersants were utilized as a response method, the fate and effects of spilled oil would be impacted. A detailed discussion on dispersants, their usage during the Deepwater Horizon oil spill, and their impacts on different levels of benthic communities can be found in **Item 1**.

There are no other IPFs (including wastes sent to shore for treatment or disposal) from the proposed operations that are likely to impact an Eastern Gulf live bottom area.

4. Deepwater Benthic Communities

There are no IPFs (including emissions (noise / sound), effluents, physical disturbances to the seafloor, wastes sent to shore for treatment or disposal, and accidents) from the proposed operations that are likely to cause impacts to deepwater benthic communities.

Operations proposed in this plan are in water depths of 46 feet. High-density deepwater benthic communities are found only in water depths greater than 984 feet (300 meters); therefore, Cantium's proposed operations in South Timbalier Block 23 are not likely to impact deepwater benthic communities.

5. Water Quality

Potential IPFs that could result in water quality degradation from the proposed operations in South Timbalier Block 23 include disturbances to the seafloor, effluents, and accidents.

Physical disturbances to the seafloor: Bottom area disturbances resulting from the emplacement of drill rigs, the drilling of wells, and the installation of platforms and pipelines would increase water-column turbidity and re-suspension of any accumulated pollutants, such as trace metals and excess nutrients. This would cause short-lived impacts on water quality conditions in the immediate vicinity of the emplacement operations.

Effluents: Levels of contaminants in drilling muds and cuttings and produced water discharges, discharge-rate restrictions and monitoring and toxicity testing are regulated by the EPA NPDES permit, thereby eliminating many significant biological or ecological effects. Operational discharges are not expected to cause significant adverse impacts to water quality. Additionally, an analysis of the best available information from the National Marine Fisheries Service Endangered Species Act (ESA) Section 7 Biological Opinion on the Federally Regulated Oil and Gas Program Activities in the Gulf of Mexico (NMFS, 2020) concludes that exposures to toxicants in discharges from oil and gas activities are not likely to adversely affect ESA-listed species.

Accidents: Impact-producing factors related to OCS oil- and gas-related accidental events primarily involve drilling fluid spills, chemical spills, and oil spills.

Drilling Fluid Spills

Water-based fluid (WBF) and Synthetic-based fluid (SBF) spills may result in elevated turbidity, which would be short term, localized, and reversible. The WBF is normally discharged to the seafloor during riserless drilling, which is allowable due to its low toxicity. For the same reasons, a spill of WBF would have negligible impacts. The SBF has low toxicity, and the discharge of SBF is allowed to the extent that it adheres onto drill cuttings. Both USEPA Regions 4 and 6 permit the discharge of cuttings wetted with SBF as long as the retained SBF amount is below a prescribed percent, meets biodegradation and toxicity requirements, and is not contaminated with the formation oil or PAH. A spill of SBF may cause a temporary increase in biological oxygen demand and locally result in lowered dissolved oxygen in the water column. Also, a spill of SBF may release an oil sheen if formation oil is present in the fluid. Therefore, impacts from a release of SBF are considered to be minor. Spills of SBF typically do not require mitigation because SBF sinks in water and naturally biodegrades, seafloor cleanup is technically difficult, and SBF has low toxicity. (BOEM 2017-009)

Chemical Spills

Accidental chemical spills could result in temporary localized impacts on water quality, primarily due to changing pH. Chemicals spills are generally small volume compared with spills of oil and drilling fluids. During the period of 2007 to 2014, small chemical spills occurred at an average annual volume of 28 barrels, while large chemical spills occurred at an average annual volume of 758 barrels. These chemical spills normally dissolve in water and dissipate quickly through

dilution with no observable effects. Also, many of these chemicals are approved to be commingled in produced water for discharge to the ocean, which is a permitted activity. Therefore, impacts from chemical spills are considered to be minor and do not typically require mitigation because of technical feasibility and low toxicity after dilution (BOEM 2017-009).

Oil Spills

Oil spills have the greatest potential of all OCS oil-and gas-related activities to affect water quality. Small spills (<1,000 barrels) are not expected to substantially impact water quality in coastal or offshore waters because the oil dissipates quickly through dispersion and weathering while still at sea. Reasonably foreseeable larger spills (≥1,000 barrels), however, could impact water quality in coastal and offshore waters (BOEM 2017-007). However, based on data provided in the BOEM 2016 Update of Occurrence Rates for Offshore Oil Spills, it is unlikely that an accidental surface or subsurface spill of a significant volume would occur from the proposed operations. Between 2001 and 2015 OCS operations produced eight billion barrels of oil and spilled 0.062 percent of this oil, or one barrel for every 1,624 barrels produced. (The overall spill volume was almost entirely accounted for by the 2010 Deepwater Horizon blowout and subsequent discharge of 4.9 million barrels of oil. Additional information on unlikely scenarios and impacts from very large oil spills are discussed in the Catastrophic Spill Event Analysis white paper (BOEM 2017-007).

If a spill were to occur, the water quality of marine waters would be temporarily affected by the dissolved components and small oil droplets. Dispersion by currents and microbial degradation would remove the oil from the water column and dilute the constituents to background levels. Historically, changes in offshore water quality from oil spills have only been detected during the life of the spill and up to several months afterwards. Most of the components of oil are insoluble in water and therefore float. Dispersants will only be used if approved by the Regional Response Team in coordination with the RRT Dispersant Plan and RRT Biological Assessment for Dispersants.

Oil spills, regardless of size, may allow hydrocarbons to partition into the water column in a dissolved, emulsion, and/or particulate phase. Therefore, impacts from reasonably foreseeable oil spills are considered moderate. Mitigation efforts for oil spills may include booming, burning, and the use of dispersants (BOEM 2017-009).

These methods may cause short-term secondary impacts to water quality, such as the introduction of additional hydrocarbon into the dissolved phase through the use of dispersants and the sinking of hydrocarbon residuals from burning. Since burning and the use of dispersants put additional hydrocarbons into the dissolved phase, impacts to water quality after mitigation efforts are still considered to be moderate, because dissolved hydrocarbons extend down into

the water column. This results in additional exposure pathways via ingestion and gill respiration and may result in acute or chronic effects to marine life (BOEM 2017-009).

Most oil-spill response strategies and equipment are based upon the simple principle that oil floats. However, as evident during the Deepwater Horizon explosion, oil spill, and response, this is not always true. Sometimes it floats and sometimes it suspends within the water column or sinks to the seafloor (BOEM 2017-009).

Oil that is chemically dispersed at the surface move into the top six meters (20 feet) of the water column where it mixes with surrounding waters and begins to biodegrade (U.S. Congress, Office of Technology Assessment, 1990). Dispersant use, in combination with natural processes, breaks up oil into smaller components that allows them to dissipate into the water and degrade more rapidly (Nalco, 2010). Dispersant use must be in accordance with an RRT Preapproved Dispersant Use Manual and with any conditions outlined within a RRT's site-specific, dispersant approval given after a spill event. Consequently, dispersant use must be in accordance with the restrictions for specific water depths, distances from shore, and monitoring requirements. At this time, neither the Region IV nor the Region VI RRT dispersant use manuals, which cover the GOM region, give preapproval for the application of dispersant use subsea (BOEM 2017-009).

The operations proposed in this plan will be covered by Cantium's Regional Oil Spill Response Plan, which discusses potential response actions in more detail (refer to information submitted in **Section 9**).

There are no other IPFs (including emissions, physical disturbances to the seafloor, and wastes sent to shore for treatment or disposal) from the proposed operations that are likely to impact water quality.

6. Fisheries

There are multiple species of fish in the Gulf of Mexico, including the endangered and threatened species listed in **Table 1** at the beginning of this Environmental Impact Assessment. More information regarding the endangered Gulf sturgeon (**Item 20.2**), oceanic whitetip shark (**Item 20.3**), and giant manta ray (**Item 20.4**) can be found below. Potential IPFs that could cause impacts to fisheries as a result of the proposed operations in South Timbalier Block 23 include physical disturbances to the seafloor, emissions (noise / sound), effluents, and accidents.

Physical disturbances to the seafloor: The emplacement of a structure or drilling rig results in minimal loss of bottom trawling area to commercial fishermen. Pipelines cause gear conflicts which result in losses of trawls and shrimp catch, business downtime and vessel damage. Most financial losses from gear conflicts are covered by the Fishermen's Contingency Fund (FCF). The

emplacement and removal of facilities are not expected to cause significant adverse impacts to fisheries.

Emissions (noise / sound): All routine OCS oil-and gas-related activities have some element of sound generation. Common sound sources include propeller cavitation, rotating machinery, and reciprocating machinery, which are associated with routine OCS oil-and gas-related activities such as vessel traffic, drilling, construction, and oil and gas production, processing, and transport. Sound introduced into the marine environment as a result of human activities has the potential to affect marine organisms by stimulating behavioral response, masking biologically important signals, causing temporary or permanent hearing loss (Popper et al., 2005; Popper et al., 2014), or causing physiological injury (e.g., barotrauma) resulting in mortality (Popper and Hastings, 2009). The potential for anthropogenic sound to affect any individual organism is dependent on the proximity to the source, signal characteristics, received peak pressures relative to the static pressure, cumulative sound exposure, species, motivation, and the receiver's prior experience. In addition, environmental conditions (e.g., temperature, water depth, and substrate) affect sound speed, propagation paths, and attenuation, resulting in temporal and spatial variations in the received signal for organisms throughout the ensonified area (Hildebrand, 2009).

Sound detection capabilities among fishes vary. For most fish species, it is reasonable to assume hearing sensitivity to frequencies below 500 Hertz (Hz) (Popper et al., 2003 and 2014; Popper and Hastings, 2009; Slabbekoorn et al., 2010; Radford et al., 2014). The band of greatest interest to this analysis, low-frequency sound (30-500 Hz), has come to be dominated by anthropogenic sources and includes the frequencies most likely to be detected by most fish species. For example, the noise generated by large vessel traffic typically results from propeller cavitation and falls within 40-150 Hz (Hildebrand, 2009; McKenna et al., 2012). This range is similar to that of fish vocalizations and hearing and could result in a masking effect.

Masking occurs when background noise increases the threshold for a sound to be detected; masking can be partial or complete. If detection thresholds are raised for biologically relevant signals, there is a potential for increased predation, reduced foraging success, reduced reproductive success, or other effects. However, fish hearing and sound production may be adapted to a noisy environment (Wysocki and Ladich, 2005). There is evidence that fishes are able to efficiently discriminate between signals, extracting important sounds from background noise (Popper et al., 2003; Wysocki and Ladich, 2005). Sophisticated sound processing capabilities and filtering by the sound sensing organs essentially narrows the band of masking frequencies, potentially decreasing masking effects. In addition, the low-frequency sounds of interest propagate over very long distances in deep water, but these frequencies are quickly lost in water depths between ½ and ¼ the wavelength (Ladich, 2013). This would suggest that the potential for a masking effect from low-frequency noise on behaviors occurring in shallow

coastal waters may be reduced by the receiver's distance from sound sources, such as busy ports or construction activities.

Pulsed sounds generated by OCS oil-and gas-related activities (e.g., impact-driven piles and airguns) can potentially cause behavioral response, reduce hearing sensitivity, or result in physiological injury to fishes and invertebrate resources. Impact pile-driving during OCS construction and on-lease seismic activity are both temporally and spatially limited activities. The effects of these sound-producing activities would extend only to communities of fishes and invertebrates within a relatively small area. Benthic fishes and invertebrates could receive sound waves propagated through the water and sound waves propagated through the substrate. However, Wardle et al. (2001) found that, although fishes and invertebrates associated with a reef exhibited a brief startle response when exposed to pulsed low-frequency signals, disruption of diurnal patterns was not observed. Fishes disturbed by the noise were observed to resume their previous activity within 1-2 seconds and only exhibited flight response if the airguns were visible when discharged (Wardle et al., 2001). Other studies of fishes exposed to pulsed anthropogenic sound signals in natural environments have produced a wide range of results suggesting that species, experience, and motivation are very important factors, and indicating that habituation may occur (Engås et al., 1996; Løkkeborg et al., 2012; Popper et al., 2014). Organisms in close proximity to a pulsed sound source are at increased risk of barotrauma. A signal with a very rapid rise and peak pressures that vary substantially from the static pressure at the receiver's location can cause physiological injury or mortality (Popper et al., 2014). However, the range at which physiological injury may occur is short (<10 meters; <33 feet) and, given fish avoidance behavior, the potential for widespread impacts to populations as a result of physiological injury is negligible.

Support vessel traffic, drilling, production facilities, and other sources of continuous sounds contribute to a chronic increase in background noise, with varying areas of effect that may be influenced by the sound level, frequencies, and environmental factors (Hildebrand, 2009; Slabbekoorn et al., 2010; McKenna et al., 2012). These sources have a low potential for causing physiological injury or injuring hearing in fishes and invertebrates (Popper et al., 2014). However, continuous sounds have an increased potential for masking biologically relevant sounds than do pulsed signals. The potential effects of masking on fishes and invertebrates are difficult to assess in the natural setting for communities and populations of species, but evidence indicates that the increase to background noise as a result of OCS oil and gas operations would be relatively minor. Therefore, it is expected that the cumulative impact to fishes and invertebrate resources would be minor and would not extend beyond localized disturbances or behavioral modification.

Despite the importance of many sound-mediated behaviors and the potential biological costs associated with behavioral response to anthropogenic sounds, many environmental and

biological factors limit potential exposure and the effects that OCS oil-and gas-related sounds have on fishes and invertebrate resources. The overall impact to fishes and invertebrate resources due to anthropogenic sound introduced into the marine environment by OCS oil-and gas-related routine activities is expected to be minor.

Pile-Driving

The proposed operations will utilize pile-driving. Cantium will drive two 26" conductors with an S-90 hammer. It is expected to take 1,200 strikes at 200 strikes per foot to set the conductors. Pile driving activities are expected to last no longer than 72 hours with brief periods (2-3 hours) of welding and Nondestructive Evaluation.

Cantium will monitor for marine life both before and during the proposed pile driving operations from a vantage point which will allow Cantium to monitor according to the 157-meter range noted in the National Marine Fisheries Service "Biological Opinion on the Federally Regulated Oil and Gas Program Activities in the Gulf of Mexico" (NMFS 2020), *Table 94, Additional distance over which the daily cumulative exposure to pile-driving sound can affect the hearing of sea turtles and sperm whales* (refer to information submitted in **Section A**).

Cantium will also adhere to requirements as set forth in Notices to Lessees and guidelines listed in **Section F**, **Section I**, and **Section L** of the Revised Development Operations Coordination Document, as applicable, to avoid or minimize impacts to any of the species listed in the ESA as a result of these operations.

Effluents: Effluents such as drilling fluids and cuttings discharges contain components and properties which are detrimental to fishery resources. Moderate petroleum and metal contamination of sediments and the water column can occur out to several hundred meters down-current from the discharge point. Offshore discharges are expected to disperse and dilute to very near background levels in the water column or on the seafloor within 3,000 meters of the discharge point and are expected to have negligible effect on fisheries. Additionally, an analysis of the best available information from the National Marine Fisheries Service Endangered Species Act (ESA) Section 7 Biological Opinion on the Federally Regulated Oil and Gas Program Activities in the Gulf of Mexico (NMFS, 2020) concludes that exposures to toxicants in discharges from oil and gas activities are not likely to adversely affect ESA-listed species.

Accidents: Collisions between support vessels and ESA-listed fish, would be unusual events; however, should one occur, death or injury to ESA-listed fish is possible. Contract vessel operators can avoid protected aquatic species and reduce potential deaths by maintaining a vigilant watch and a distance of 50 meters or greater, with the exception of animals that approach the vessel. Vessel personnel should use a Gulf of Mexico reference guide that

includes identifying information on marine mammals, sea turtles, and other marine protected species (i.e., Endangered Species Act listed species such as Gulf sturgeon, giant manta ray, or oceanic whitetip shark) that may be encountered in the Gulf of Mexico Outer Continental Shelf (OCS).

Contract vessel operators will comply with the measures included in Appendix C of the NMFS Biological Opinion and requirements of the Protected Species Lease Stipulation, except under extraordinary circumstances when the safety of the vessel or crew is in doubt or the safety of life at sea is in question.

Should an ESA-listed fish (e.g. giant manta ray, oceanic whitetip shark, or Gulf sturgeon) be entrapped, entangled, or injured, personnel should contact the ESA Section 7 biologist at (301) report 427-8413 (nmfs.psoreview@noaa.gov) and all incidents to takereport.nmfsser@noaa.gov. After making the appropriate notifications, Cantium may call BSEE at (985) 722-7902 for questions or additional guidance on recovery assistance needs, continued monitoring requirements, and incidental report information which at minimum is detailed below. Additional information may be found at the following website: https://www.fisheries.noaa.gov/report. Any injured or dead protected species should also be reported to takereport.nmfsser@noaa.gov. In addition, if the injury or death was caused by a collision with the operator's vessel, an entrapment within the operator's equipment or vessel (e.g. moon pool), or an entanglement within the operator's equipment, the operator must further notify BOEM and BSEE within 24 hours of the strike or entrapment/entanglement by email to protectedspecies@boem.gov and protectedspecies@bsee.gov. If the vessel is the responsible party, it is required to remain available to assist the respective salvage and stranding network as needed.

An accidental oil spill has the potential to cause some detrimental effects on fisheries; however, it is unlikely that such an event would occur from the proposed operations (refer to **Item 5**, Water Quality). The effects of oil on mobile adult finfish or shellfish would likely be sublethal and the extent of damage would be reduced to the capacity of adult fish and shellfish to avoid the spill, to metabolize hydrocarbons, and to excrete both metabolites and parent compounds. The operations proposed in this plan will be covered by Cantium's Regional OSRP (refer to information submitted in **Section 9**).

There are no other IPFs (including wastes sent to shore for treatment or disposal) from the proposed operations that are likely to cause impacts to fisheries.

7. Marine Mammals

The latest population estimates for the Gulf of Mexico revealed that cetaceans of the continental shelf and shelf-edge were almost exclusively bottlenose dolphin and Atlantic

spotted dolphin. Squid eaters, including dwarf and pygmy killer whale, Risso's dolphin, roughtoothed dolphin, and Cuvier's beaked whale, occurred most frequently along the upper slope in areas outside of anticyclones. The Bryde's whale is the only commonly occurring baleen whale in the northern Gulf of Mexico and has been sighted off western Florida and in the De Soto Canyon region. Florida manatees have been sighted along the entire northern GOM but are mainly found in the shallow coastal waters of Florida, which are unassociated with the proposed actions. A complete list of all endangered and threatened marine mammals in the GOM may be found in **Table 1** at the beginning of this Environmental Impact Assessment. More information regarding the endangered Gulf of Mexico Bryde's whale can be found in **Item 20.1** below. Potential IPFs that could cause impacts to marine mammals as a result of the proposed operations in South Timbalier Block 23 include emissions (noise / sound), effluents, discarded trash and debris, and accidents.

Emissions (noise / sound): Noises from drilling activities, support vessels and helicopters (i.e. non-impulsive anthropogenic sound) may elicit a startle reaction from marine mammals. This reaction may lead to disruption of marine mammals' normal activities. Stress may make them more vulnerable to parasites, disease, environmental contaminants, and/or predation (Majors and Myrick, 1990). Responses to sound exposure may include lethal or nonlethal injury, temporary hearing impairment, behavioral harassment and stress, or no apparent response. Noise-induced stress is possible, but it is little studied in marine mammals. Tyack (2008) suggests that a more significant risk to marine mammals from sound are these less visible impacts of chronic exposure. There is little conclusive evidence for long-term displacements and population trends for marine mammals relative to noise.

Vessels are the greatest contributors to increases in low-frequency ambient sound in the sea (Andrew et al. 2011). Sound levels and tones produced are generally related to vessel size and speed. Larger vessels generally emit more sound than smaller vessels, and vessels underway with a full load, or those pushing or towing a load, are noisier than unladen vessels. Cetacean responses to aircraft depend on the animals' behavioral state at the time of exposure (e.g., resting, socializing, foraging, or traveling) as well as the altitude and lateral distance of the aircraft to the animals (Luksenburg and Parsons 2009). The underwater sound intensity from aircraft is less than produced by vessels, and visually, aircraft are more difficult for whales to locate since they are not in the water and move rapidly (Richter et al. 2006). Perhaps not surprisingly then, when aircraft are at higher altitudes, whales often exhibit no response, but lower flying aircraft (e.g., approximately 500 meters or less) have been observed to elicit shortterm behavioral responses (Luksenburg and Parsons 2009; NMFS 2017b; NMFS 2017f; Patenaude et al. 2002; Smultea et al. 2008a; Wursig et al. 1998). Thus, aircraft flying at low altitude, at close lateral distances and above shallow water elicit stronger responses than aircraft flying higher, at greater lateral distances and over deep water (Patenaude et al. 2002; Smultea et al. 2008a). Routine OCS helicopter traffic would not be expected to disturb animals

for extended periods, provided pilots do not alter their flight patterns to more closely observe or photograph marine mammals. Helicopters, while flying offshore, generally maintain altitudes above 700 feet during transit to and from a working area, and at an altitude of about 500 feet between platforms. The duration of the effects resulting from a startle response is expected to be short-term during routine flights, and the potential effects will be insignificant to sperm whales and Bryde's whales. Therefore, we find that any disturbance that may result from aircraft associated with the proposed action is not likely to adversely affect ESA-listed whales.

Drilling and production noise would contribute to increases in the ambient noise environment of the GOM, but they are not expected in amplitudes sufficient to cause either hearing or behavioral impacts (BOEM 2017-009). There is the possibility of short-term disruption of movement patterns and/or behavior caused by vessel noise and disturbance; however, these are not expected to impact survival and growth of any marine mammal populations in the GOM. Additionally, the National Marine Fisheries Service published a final recovery plan for the sperm whale, which identified anthropogenic noise as either a low or unknown threat to sperm whales in the GOM (USDOC, NMFS, 2010b). Sirenians (i.e. manatees) are not located within the area of operations. Additionally, there were no specific noise impact factors identified in the latest BOEM environmental impact statement for sirenians related to GOM OCS operations (BOEM 2017-009). See Item 20.1 for details on the Bryde's whale.

The National Marine Fisheries Service Endangered Species Act (ESA) Section 7 Biological Opinion Appendix C explains how operators must implement measures to minimize the risk of vessel strikes to protected species and report observations of injured or dead protected species. This guidance should also minimize the chance of marine mammals being subject to the increased noise level of a service vessel in very close proximity.

Pile-Driving

The proposed operations will utilize pile-driving. Cantium will drive two 26" conductors with an S-90 hammer. It is expected to take 1,200 strikes at 200 strikes per foot to set the conductors. Pile driving activities are expected to last no longer than 72 hours with brief periods (2-3 hours) of welding and Nondestructive Evaluation.

Exposure to sound from pile driving activities may result in temporary hearing loss or other behavioral responses in sperm whales, including some local displacement from the area for as long as the pile driving activity is occurring. An analysis of the best available information from the National Marine Fisheries Service Endangered Species Act (ESA) Section 7 Biological Opinion concludes that the potential impacts of this exposure are not anticipated to have adverse effects because sperm whales are expected to be moving and less likely to remain stationary during pile driving activities.

Cantium will monitor for marine life both before and during the proposed pile driving operations from a vantage point which will allow Cantium to monitor according to the 157-meter range noted in the National Marine Fisheries Service "Biological Opinion on the Federally Regulated Oil and Gas Program Activities in the Gulf of Mexico" (NMFS 2020), *Table 94, Additional distance over which the daily cumulative exposure to pile-driving sound can affect the hearing of sea turtles and sperm whales* (refer to information submitted in **Section A**).

Mid-frequency cetaceans (i.e. sperm whales) sound exposure thresholds in the "Biological Opinion on the Federally Regulated Oil and Gas Program Activities in the Gulf of Mexico" (NMFS 2020), Table 61. Impulsive acoustic permanent threshold shift and temporary threshold shift onset criteria [to] the species groups considered in this consultation., show permanent hearing loss at 230 dB and temporary hearing loss at 224 dB. According to Table 92, Sound source levels for different steel pile sizes used for offshore construction, the peak sound level when driving 24-inch piles (the nearest available size comparison for these operations) is approximately 213 dB, which is below the limit for permanent hearing loss and temporary hearing loss.

Cantium will also adhere to requirements as set forth in Notices to Lessees and guidelines listed in **Section F**, **Section I**, and **Section L** of the Revised Development Operations Coordination Document, as applicable, to avoid or minimize impacts to any of the species listed in the ESA as a result of these operations.

Effluents: Drilling fluids and cuttings discharges contain components which may be detrimental to marine mammals. Most operational discharges are diluted and dispersed upon release. Any potential impact from drilling fluids would be indirect, either as a result of impacts on prey items or possibly through ingestion in the food chain (API, 1989).

Discarded trash and debris: Both entanglement in, and ingestion of debris have caused the death or serious injury of marine mammals (Laist, 1997; MMC, 1999). The limited amount of marine debris, if any, resulting from the proposed operations is not expected to substantially harm marine mammals. Operators are prohibited from deliberately discharging debris as mandated by MARPOL-Annex V, the Marine Plastic Pollution Research and Control Act, and regulations imposed by various agencies, including the United States Coast Guard (USCG) and the Environmental Protection Agency (EPA).

Cantium will operate in accordance with the regulations, agency guidance, and Appendix B of the National Marine Fisheries Service Endangered Species Act (ESA) Section 7 Biological Opinion and also avoid accidental loss of solid waste items by maintaining waste management plans, manifesting trash sent to shore, and using special precautions such as covering outside trash bins to prevent accidental loss of solid waste. Special caution will be exercised when handling and disposing of small items and packaging materials, particularly those made of non-

biodegradable, environmentally persistent materials such as plastic or glass. Cantium will also collect and remove flotsam resulting from activities related to proposed operations.

Informational placards will be posted on all vessels and facilities having sleeping or food preparation capabilities. All offshore personnel, including contractors and other support services-related personnel (e.g. helicopter pilots, vessel captains and boat crews) will be indoctrinated on waste procedures, and will view the video (or Microsoft PowerPoint presentation), "Think About It" (previously "All Washed Up: The Beach Litter Problem"). Thereafter, all personnel will view the marine trash and debris training video annually. Offshore personnel will also receive an explanation from Cantium management or the designated lease operator management that emphasizes their commitment to waste management in accordance with NTL No. 2015-G03-BSEE.

Accidents: Collisions between support vessels and marine mammals, including cetaceans, would be unusual events, however, should one occur, death or injury to marine mammals is possible. Contract vessel operators can avoid marine mammals and reduce potential deaths by maintaining a vigilant watch for marine mammals and maintaining a safe distance of 500 meters or greater from baleen whales, 100 meters or greater from sperm whales, and a distance of 50 meters or greater from all other aquatic protected species, with the exception of animals that approach the vessel. If unable to identify the marine mammal, the vessel will act as if it were a baleen whale and maintain a distance of 500 meters or greater. If a manatee is sighted, all vessels in the area will operate at "no wake/idle" speeds in the area, while maintaining proper distance. When assemblages of cetaceans are observed, including mother/calf pairs, vessel speeds will be reduced to 10 knots or less. Vessel personnel should use a Gulf of Mexico reference guide that includes identifying information on marine mammals, sea turtles, and other marine protected species (i.e., Endangered Species Act listed species such as Gulf sturgeon, giant manta ray, or oceanic whitetip shark) that may be encountered in the Gulf of Mexico Outer Continental Shelf (OCS).

Contract vessel operators will comply with the measures included in Appendix C of the NMFS Biological Opinion and requirements of the Protected Species Lease Stipulation, except under extraordinary circumstances when the safety of the vessel or crew is in doubt or the safety of life at sea is in question.

Vessel personnel must report sightings of any injured or dead protected marine mammal species immediately, regardless of whether the injury or death is caused by their vessel, to the NMFS Southeast Marine Mammal Stranding Hotline at (877) WHALE-HELP (877-942-5343). Additional information may be found at the following website: https://www.fisheries.noaa.gov/report. Any injured or dead protected species should also be reported to takereport.nmfsser@noaa.gov. In addition, if the injury or death was caused by a

collision with the operator's vessel, an entrapment within the operator's equipment or vessel (e.g. moon pool), or an entanglement within the operator's equipment, the operator must further notify BOEM and BSEE within 24 hours of the strike or entrapment/entanglement by email to protectedspecies@boem.gov and protectedspecies@boem.gov. If the vessel is the responsible party, it is required to remain available to assist the respective salvage and stranding network as needed.

These proposed operations will not utilize moon pools to conduct activities.

Oil spills have the potential to cause sublethal oil-related injuries and spill-related deaths to marine mammals. However, it is unlikely that an accidental oil spill would occur from the proposed operations (refer to Item 5, Water Quality). Oil spill response activities may increase vessel traffic in the area, which could impact cetacean behavior and/or distribution, thereby causing additional stress to the animals. The effect of oil dispersants on cetaceans is not known. Removing oil from the surface would reduce the likelihood of oil adhering to marine mammals. Laboratory experiments have shown that the dispersants used during the Deepwater Horizon response are cytotoxic to sperm whale cells; however, it is difficult to determine actual exposure levels in the GOM. Therefore, dispersants will only be used if approved by the Regional Response Team in coordination with the RRT Dispersant Plan and RRT Biological Assessment for Dispersants. The acute toxicity of oil dispersant chemicals included in Cantium's OSRP is considered to be low when compared with the constituents and fractions of crude oils and diesel products. The operations proposed in this plan will be covered by Cantium's OSRP (refer to information submitted in accordance with Section 9).

The NMFS Office of Protected Resources coordinates agency assessment of the need for response and leads response efforts for spills that may impact cetaceans. If a spill may impact cetaceans, NMFS Protected Resources Contacts should be notified (see contact details below), and they will initiate notification of other relevant parties.

NMFS Protected Resources Contacts for the Gulf of Mexico:

- Marine mammals Southeast emergency stranding hotline 1-877-433-8299
- Other endangered or threatened species ESA section 7 consulting biologist: nmfs.ser.emergency.consult@noaa.gov

There are no other IPFs (including physical disturbances to the seafloor) from the proposed operations that are likely to impact marine mammals.

8. Sea Turtles

GulfCet II studies sighted most loggerhead, Kemp's ridley and leatherback sea turtles over shelf waters. Historically these species have been sighted up to the shelf's edge. They appear to be

more abundant east of the Mississippi River than they are west of the river (Fritts et al., 1983b; Lohoefener et al., 1990). Deep waters may be used by all species as a transitory habitat. A complete list of endangered and threatened sea turtles in the GOM may be found in **Table 1** at the beginning of this Environmental Impact Assessment. Additional details regarding the loggerhead sea turtle's critical habitat in the GOM are located in **Item 20.5**. Potential IPFs that could cause impacts to sea turtles as a result of the proposed operations include emissions (noise / sound), effluents, discarded trash and debris, and accidents.

Emissions (noise / sound): Noise from drilling activities, support vessels, and helicopters (i.e. non-impulsive anthropogenic sound) may elicit a startle reaction from sea turtles, but this is a temporary disturbance. Responses to sound exposure may include lethal or nonlethal injury, temporary hearing impairment, behavioral harassment and stress, or no apparent response. Vessels are the greatest contributors to increases in low-frequency ambient sound in the sea (Andrew et al. 2011). Sound levels and tones produced are generally related to vessel size and speed. Larger vessels generally emit more sound than smaller vessels, and vessels underway with a full load, or those pushing or towing a load, are noisier than unladen vessels. Routine OCS helicopter traffic would not be expected to disturb animals for extended periods, provided pilots do not alter their flight patterns to more closely observe or photograph marine mammals. Helicopters, while flying offshore, generally maintain altitudes above 700 feet during transit to and from a working area, and at an altitude of about 500 feet between platforms. The duration of the effects resulting from a startle response is expected to be short-term during routine flights and the potential effects will be insignificant to sea turtles. Therefore, we find that any disturbance that may result from aircraft associated with the proposed action is not likely to adversely affect sea turtles. Construction and operational sounds other than pile driving should have insignificant effects on sea turtles; effects would be limited to short-term avoidance of construction activity itself rather than the sound produced. As a result, sound sources associated with support vessel movement as part of the proposed operations are insignificant and therefore are not likely to adversely affect sea turtles.

Overall noise impacts on sea turtles from the proposed operations are expected to be negligible to minor depending on the location of the animal(s) relative to the sound source and the frequency, intensity, and duration of the source. The National Marine Fisheries Service Endangered Species Act (ESA) Section 7 Biological Opinion Appendix C explains how operators must implement measures to minimize the risk of vessel strikes to protected species and report observations of injured or dead protected species. This guidance should also minimize the chance of sea turtles being subject to the increased noise level of a service vessel in very close proximity.

The proposed operations will utilize pile-driving. Cantium will drive two 26" conductors with an S-90 hammer. It is expected to take 1,200 strikes at 200 strikes per foot to set the conductors. Pile driving activities are expected to last no longer than 72 hours with brief periods (2-3 hours) of welding and Nondestructive Evaluation.

Cantium will monitor for marine life both before and during the proposed pile driving operations from a vantage point which will allow Cantium to monitor according to the 157-meter range noted in the National Marine Fisheries Service "Biological Opinion on the Federally Regulated Oil and Gas Program Activities in the Gulf of Mexico" (NMFS 2020), *Table 94, Additional distance over which the daily cumulative exposure to pile-driving sound can affect the hearing of sea turtles and sperm whales* (refer to information submitted in **Section A**).

Sea turtle sound exposure thresholds in the "Biological Opinion on the Federally Regulated Oil and Gas Program Activities in the Gulf of Mexico" (NMFS 2020), *Table 72. Sea turtle sound exposure thresholds,* show permanent hearing loss at 232 dB and temporary hearing loss at 226 dB. According to *Table 92, Sound source levels for different steel pile sizes used for offshore construction,* the peak sound level when driving 24-inch piles (the nearest available size comparison for these operations) is approximately 213 dB, which is below the limit for permanent hearing loss and temporary hearing loss.

Cantium will also adhere to requirements as set forth in Notices to Lessees and guidelines listed in **Section F**, **Section I**, and **Section L** of the Revised Development Operations Coordination Document, as applicable, to avoid or minimize impacts to any of the species listed in the ESA as a result of these operations.

Exposure to sound from pile driving activities may result in hearing loss and temporary loss of available habitat for sea turtles, including some local displacement from the area for as long as the pile driving activity is occurring. An analysis of the best available information from the National Marine Fisheries Service Endangered Species Act (ESA) Section 7 Biological Opinion concludes that the impact of this exposure is not anticipated to be significant for adult sea turtles because the continuous "banging" of a pile should provide ample warning to avoid the immediate pile-driving area. Juvenile sea turtles may be motivated to remain in *Sargassum* habitat and may not leave the area, which could cause hearing loss; the juveniles that do leave the area may be adversely affected by being displaced from *Sargassum* habitat. The annual number of predicted disturbances of oceanic juveniles is relatively low.

Effluents: Drilling fluids and cuttings discharges are not known to be lethal to sea turtles. Most operational discharges are diluted and dispersed upon release. Any potential impact from drilling fluids would be indirect, either as a result of impacts on prey items or possibly through ingestion in the food chain (API, 1989).

Discarded trash and debris: Both entanglement in, and ingestion of, debris have caused the death or serious injury of sea turtles (Balazs, 1985). The limited amount of marine debris, if any, resulting from the proposed operations is not expected to substantially harm sea turtles. Operators are prohibited from deliberately discharging debris as mandated by MARPOL-Annex V, the Marine Plastic Pollution Research and Control Act, and regulations imposed by various agencies, including the United States Coast Guard (USCG) and the Environmental Protection Agency (EPA).

Cantium will operate in accordance with the regulations, agency guidance, and Appendix B of the National Marine Fisheries Service Endangered Species Act (ESA) Section 7 Biological Opinion and also avoid accidental loss of solid waste items by maintaining waste management plans, manifesting trash sent to shore, and using special precautions such as covering outside trash bins to prevent accidental loss of solid waste. Special caution will be exercised when handling and disposing of small items and packaging materials, particularly those made of non-biodegradable, environmentally persistent materials such as plastic or glass. Cantium will also collect and remove flotsam resulting from activities related to proposed operations.

Informational placards will be posted on all vessels and facilities having sleeping or food preparation capabilities. All offshore personnel, including contractors and other support services-related personnel (e.g. helicopter pilots, vessel captains and boat crews) will be indoctrinated on waste procedures, and will view the video (or Microsoft PowerPoint presentation), "Think About It" (previously "All Washed Up: The Beach Litter Problem"). Thereafter, all personnel will view the marine trash and debris training video annually. Offshore personnel will also receive an explanation from Cantium management or the designated lease operator management that emphasizes their commitment to waste management in accordance with NTL No. 2015-G03-BSEE.

Accidents: Collisions between support vessels and sea turtles would be unusual events, however, should one occur, death or injury to sea turtles is possible. Contract vessel operators can avoid sea turtles and reduce potential deaths by maintaining a vigilant watch for sea turtles and maintaining a safe distance of 50 meters or greater when they are sighted, with the exception of sea turtles that approach the vessel. Vessel crews should use a reference guide to help identify the five species of sea turtles that may be encountered in the Gulf of Mexico OCS as well as other marine protected species (i.e. Endangered Species Act listed species). Contract vessel operators will comply with the measures included in Appendix C of the NMFS Biological Opinion and requirements of the Protected Species Lease Stipulation, except under extraordinary circumstances when the safety of the vessel or crew is in doubt or the safety of life at sea is in question.

Vessel crews must report sightings of any injured or dead protected sea turtle species immediately, regardless of whether the injury or death is caused by their vessel, to the State Coordinators for the Sea Turtle Stranding and Salvage Network (STSSN) at http://www.sefsc.noaa.gov/species/turtles/stranding coordinators.htm (phone numbers vary by state). Additional information may be found at the following website: https://www.fisheries.noaa.gov/report. Any injured or dead protected species should also be reported to takereport.nmfsser@noaa.gov. In addition, if the injury or death was caused by a collision with the operator's vessel, an entrapment within the operator's equipment or vessel (e.g. moon pool), or an entanglement within the operator's equipment, the operator must further notify BOEM and BSEE within 24 hours of the strike or entrapment/entanglement by email to protectedspecies@boem.gov and protectedspecies@bsee.gov. If the vessel is the responsible party, it is required to remain available to assist the respective salvage and stranding network as needed.

These proposed operations will not utilize moon pools to conduct activities.

All sea turtle species and their life stages are vulnerable to the harmful effects of oil through direct contact or by fouling of their food. Exposure to oil can be fatal, particularly to juveniles and hatchlings. However, it is unlikely that an accidental oil spill would occur from the proposed operations (refer to **Item 5**, Water Quality). Oil spill response activities may increase vessel traffic in the area, which could add to the possibility of collisions with sea turtles. The operations proposed in this plan will be covered by Cantium's Regional Oil Spill Response Plan (refer to information submitted in accordance with **Section 9**).

The NMFS Office of Protected Resources coordinates agency assessment of the need for response and leads response efforts for spills that may impact sea turtles. If a spill may impact sea turtles, the following NMFS Protected Resources Contacts should be notified, and they will initiate notification of other relevant parties.

- Dr. Brian Stacy at brian.stacy@noaa.gov and 352-283-3370 (cell); or
- Stacy Hargrove at stacy.hargrove@noaa.gov and 305-781-7453 (cell)

There are no other IPFs (including physical disturbances to the seafloor) from the proposed operations that are likely to impact sea turtles.

9. Air Quality

Potential IPFs to air quality as a result of the proposed operations include accidents.

South Timbalier Block 23 is located 64.9 miles from the Breton Wilderness Area and 5.4 miles from shore. Applicable emissions data is included in **Section 8** of the Plan.

There would be a limited degree of air quality degradation in the immediate vicinity of the proposed operations. Plan Emissions for the proposed operations do not exceed the annual exemption levels as set forth by BOEM. Accidents and blowouts can release hydrocarbons or chemicals, which could cause the emission of air pollutants. However, these releases would not impact onshore air quality because of the prevailing atmospheric conditions, emission height, emission rates, and the distance of South Timbalier Block 23 from the coastline. There are no other IPFs (including effluents, physical disturbances to the seafloor, and wastes sent to shore for treatment or disposal) from the proposed operations that are likely to impact air quality.

10. Shipwreck Sites (known or potential)

In accordance with BOEM NTL 2005-G07, Cantium will submit an archaeological resource report per 30 CFR 550.194 if directed to do so by the Regional Director.

Potential IPFs to known or unknown shipwreck sites as a result of the proposed operations in South Timbalier Block 23 are disturbances to the seafloor and accidents. Should Cantium discover any evidence of a shipwreck, they will immediately halt operations within a 1000 foot radius, report to BOEM within 48 hours, and make every reasonable effort to preserve and protect that cultural resource.

Physical Disturbances to the seafloor: South Timbalier Block 23 is located within the area designated by BOEM as high-probability for occurrence of shipwrecks. Cantium will report to BOEM the discovery of any evidence of a shipwreck and make every reasonable effort to preserve and protect that cultural resource.

Accidents: An accidental oil spill has the potential to cause some detrimental effects to shipwreck sites if the release were to occur subsea. However, it is unlikely that an accidental oil spill would occur from the proposed operations (refer to **Item 5**, Water Quality). The operations proposed in this plan will be covered by Cantium's Regional Oil Spill Response Plan (refer to information submitted in accordance with **Section 9**).

There are no other IPFs (including emissions, effluents, and wastes sent to shore for treatment or disposal) from the proposed operations that are likely to cause impacts to shipwreck sites.

11. Prehistoric Archaeological Sites

In accordance with BOEM NTL 2005-G07, Cantium will submit an archaeological resource report per 30 CFR 550.194 if directed to do so by the Regional Director.

Potential IPFs to prehistoric archaeological sites as a result of the proposed operations in South Timbalier Block 23 are physical disturbances to the seafloor and accidents (oil spills). Should Cantium discover any object of prehistoric archaeological significance, they will immediately

halt operations within a 1000 foot radius, report to BOEM within 48 hours, and make every reasonable effort to preserve and protect that cultural resource.

Physical disturbances to the seafloor: South Timbalier Block 23 is located inside the Archaeological Prehistoric high probability lines. Cantium will report to BOEM the discovery of any object of prehistoric archaeological significance and make every reasonable effort to preserve and protect that cultural resource.

Accidents: An accidental oil spill has the potential to cause some detrimental effects to prehistoric archaeological sites if the release were to occur subsea. However, it is unlikely that an accidental oil spill would occur from the proposed operations (refer to **Item 5**, Water Quality). The operations proposed in this plan will be covered by Cantium's Regional Oil Spill Response Plan (refer to information submitted in accordance with **Section 9**).

There are no other IPFs (including emissions, effluents, and wastes sent to shore for treatment or disposal) from the proposed operations that are likely to cause impacts to prehistoric archaeological sites.

Vicinity of Offshore Location

12. Essential Fish Habitat (EFH)

Potential IPFs to EFH as a result of the proposed operations in South Timbalier Block 23 include physical disturbances to the seafloor, effluents, and accidents. EFH includes all estuarine and marine waters and substrates in the Gulf of Mexico.

Physical disturbances to the seafloor: Turbidity and sedimentation resulting from the bottom disturbing activities included in the proposed operations would be short term and localized. Fish are mobile and would avoid these temporarily suspended sediments. Additionally, the Live Bottom Low Relief Stipulation, the Live Bottom (Pinnacle Trend) Stipulation, and the Eastern Gulf Pinnacle Trend Stipulation have been put in place to minimize the impacts of bottom disturbing activities. Therefore, the bottom disturbing activities from the proposed operations would have a negligible impact on EFH.

Effluents: The Live Bottom Low Relief Stipulation, the Live Bottom (Pinnacle Trend) Stipulation, and the Eastern Gulf Pinnacle Trend Stipulation would prevent most of the potential impacts on live-bottom communities and EFH from operational waste discharges. Levels of contaminants in drilling muds and cuttings and produced-water discharges, discharge-rate restrictions, and monitoring and toxicity testing are regulated by the EPA NPDES permit, thereby eliminating many significant biological or ecological effects. Operational discharges are not expected to cause significant adverse impacts to EFH.

Accidents: An accidental oil spill has the potential to cause some detrimental effects on EFH. Oil spills that contact coastal bays and estuaries, as well as OCS waters when pelagic eggs and larvae are present, have the greatest potential to affect fisheries. However, it is unlikely that an oil spill would occur from the proposed operations (refer to **Item 5**, Water Quality). The operations proposed in this plan will be covered by Cantium's Regional OSRP (refer to information submitted in **Section 9**).

There are no other IPFs (including emissions and wastes sent to shore for treatment or disposal) from the proposed operations that are likely to impact essential fish habitat.

13. Marine and Pelagic Birds

Potential IPFs marine birds as a result of the proposed operations include emissions (air, noise / sound), accidental oil spills, and discarded trash and debris from vessels and the facilities.

Emissions:

Air Emissions

Emissions of pollutants into the atmosphere from these operations are far below concentrations which could harm coastal and marine birds.

Noise / Sound Emissions

The OCS oil-and gas-related helicopters and vessels have the potential to cause noise and disturbance. However, flight altitude restrictions over sensitive habitat, including that of birds, may make serious disturbance unlikely. Birds are also known to habituate to noises, including airport noise. It is an assumption that the OCS oil-and gas-related vessel traffic would follow regular routes; if so, seabirds would find the noise to be familiar. Therefore, the impact of OCS oil-and gas-related noise from helicopters and vessels to birds would be expected to be negligible.

The use of explosives for decommissioning activities may potentially kill one or more birds from barotrauma if a bird (or several birds because birds may occur in a flock) is present at the location of the severance. For the impact of underwater sound, a threshold of 202 dB sound exposure level (SEL) for injury and 208 dB SEL for barotrauma was recommended for the Brahyramphus marmoratus, a diving seabird (USDOI, FWS, 2011). However, the use of explosive severance of facilities for decommissioning are not included in these proposed operations, therefore these impacts are not expected.

Accidents: An oil spill would cause localized, low-level petroleum hydrocarbon contamination. However, it is unlikely that an oil spill would occur from the proposed operations (refer to **Item 5**, Water Quality). Marine and pelagic birds feeding at the spill location may experience chronic,

nonfatal, physiological stress. It is expected that few, if any, coastal and marine birds would actually be affected to that extent. The operations proposed in this plan will be covered by Cantium's Regional OSRP (refer to information submitted in **Section 9**).

Discarded trash and debris: Marine and pelagic birds could become entangled and snared in discarded trash and debris, or ingest small plastic debris, which can cause permanent injuries and death. Operators are prohibited from deliberately discharging debris as mandated by MARPOL-Annex V, the Marine Plastic Pollution Research and Control Act, and regulations imposed by various agencies, including the United States Coast Guard (USCG) and the Environmental Protection Agency (EPA).

Cantium will operate in accordance with the regulations, agency guidance, and Appendix B of the National Marine Fisheries Service Endangered Species Act (ESA) Section 7 Biological Opinion and also avoid accidental loss of solid waste items by maintaining waste management plans, manifesting trash sent to shore, and using special precautions such as covering outside trash bins to prevent accidental loss of solid waste. Special caution will be exercised when handling and disposing of small items and packaging materials, particularly those made of non-biodegradable, environmentally persistent materials such as plastic or glass. Cantium will also collect and remove flotsam resulting from activities related to proposed operations.

Informational placards will be posted on all vessels and facilities having sleeping or food preparation capabilities. All offshore personnel, including contractors and other support services-related personnel (e.g. helicopter pilots, vessel captains and boat crews) will be indoctrinated on waste procedures, and will view the video (or Microsoft PowerPoint presentation), "Think About It" (previously "All Washed Up: The Beach Litter Problem"). Thereafter, all personnel will view the marine trash and debris training video annually. Offshore personnel will also receive an explanation from Cantium management or the designated lease operator management that emphasizes their commitment to waste management in accordance with NTL No. 2015-G03-BSEE. Debris, if any, from these proposed operations will seldom interact with marine and pelagic birds; therefore, the effects will be negligible.

ESA bird species: Seven species found in the GOM are listed under the ESA. BOEM consults on these species and requires mitigations that would decrease the potential for greater impacts due to small population size.

There are no other IPFs (including effluents, physical disturbances to the seafloor, and wastes sent to shore for treatment or disposal) from the proposed operations that are likely to impact marine and pelagic birds.

14. Public Health and Safety Due to Accidents.

There are no IPFs (including emissions, effluents, physical disturbances to the seafloor, wastes sent to shore for treatment or disposal, and accidents, including an accidental H_2S releases) from the proposed operations which could cause impacts to public health and safety. In accordance with NTL No.'s 2008-G04, 2009-G27, and 2009-G31, sufficient information is included in **Section 4** to justify our request that our proposed operations be classified by BSEE as H_2S absent.

Coastal and Onshore

15. Beaches

Potential IPFs from the proposed operations to beaches include accidents and discarded trash and debris.

Accidents: Oil spills contacting beaches would have impacts on the use of recreational beaches and associated resources. Due to the response capabilities that would be implemented, no significant adverse impacts are expected. The operations proposed in this plan will be covered by Cantium's Regional OSRP (refer to information submitted in **Section 9**).

Discarded trash and debris: Trash on the beach is recognized as a major threat to the enjoyment and use of beaches. There will only be a limited amount of marine debris, if any, resulting from the proposed operations. Operators are prohibited from deliberately discharging debris as mandated by MARPOL-Annex V, the Marine Plastic Pollution Research and Control Act, and regulations imposed by various agencies, including the United States Coast Guard (USCG) and the Environmental Protection Agency (EPA).

Cantium will operate in accordance with the regulations, agency guidance, and Appendix B of the National Marine Fisheries Service Endangered Species Act (ESA) Section 7 Biological Opinion and also avoid accidental loss of solid waste items by maintaining waste management plans, manifesting trash sent to shore, and using special precautions such as covering outside trash bins to prevent accidental loss of solid waste. Special caution will be exercised when handling and disposing of small items and packaging materials, particularly those made of non-biodegradable, environmentally persistent materials such as plastic or glass. Cantium will also collect and remove flotsam resulting from activities related to proposed operations.

Informational placards will be posted on all vessels and facilities having sleeping or food preparation capabilities. All offshore personnel, including contractors and other support services-related personnel (e.g. helicopter pilots, vessel captains and boat crews) will be indoctrinated on waste procedures, and will view the video (or Microsoft PowerPoint presentation), "Think About It" (previously "All Washed Up: The Beach Litter Problem").

Thereafter, all personnel will view the marine trash and debris training video annually. Offshore personnel will also receive an explanation from Cantium management or the designated lease operator management that emphasizes their commitment to waste management in accordance with NTL No. 2015-G03-BSEE.

There are no other IPFs (including emissions, effluents, physical disturbances to the seafloor, and wastes sent to shore for treatment or disposal) from the proposed operations that are likely to impact beaches.

16. Wetlands

Salt marshes and seagrass beds fringe the coastal areas of the Gulf of Mexico. Due to the distance from shore (5.4 miles), accidents and discarded trash and debris represent potential IPFs to these resources.

Accidents: Level of impact from an oil spill will depend on oil concentrations contacting vegetation, type of oil spilled, types of vegetation affected, season of the year, pre-existing stress level of the vegetation, soil types, and numerous other factors. Light-oiling impacts will cause plant die-back with recovery within two growing seasons without artificial replanting. However, it is unlikely that an oil spill would occur from the proposed operations (refer to Item 5, Water quality). If a spill were to occur, response capabilities as outlined in Cantium's Regional OSRP (refer to information submitted in Section 9) would be implemented.

Discarded trash and debris: There will only be a limited amount of marine debris, if any, resulting from the proposed operations. Operators are prohibited from deliberately discharging debris as mandated by MARPOL-Annex V, the Marine Plastic Pollution Research and Control Act, and regulations imposed by various agencies, including the United States Coast Guard (USCG) and the Environmental Protection Agency (EPA).

Cantium will operate in accordance with the regulations, agency guidance, and Appendix B of the National Marine Fisheries Service Endangered Species Act (ESA) Section 7 Biological Opinion and also avoid accidental loss of solid waste items by maintaining waste management plans, manifesting trash sent to shore, and using special precautions such as covering outside trash bins to prevent accidental loss of solid waste. Special caution will be exercised when handling and disposing of small items and packaging materials, particularly those made of non-biodegradable, environmentally persistent materials such as plastic or glass. Cantium will also collect and remove flotsam resulting from activities related to proposed operations.

Informational placards will be posted on all vessels and facilities having sleeping or food preparation capabilities. All offshore personnel, including contractors and other support services-related personnel (e.g. helicopter pilots, vessel captains and boat crews) will be

indoctrinated on waste procedures, and will view the video (or Microsoft PowerPoint presentation), "Think About It" (previously "All Washed Up: The Beach Litter Problem"). Thereafter, all personnel will view the marine trash and debris training video annually. Offshore personnel will also receive an explanation from Cantium management or the designated lease operator management that emphasizes their commitment to waste management in accordance with NTL No. 2015-G03-BSEE.

There are no other IPFs (including emissions, effluents, physical disturbances to the seafloor, and wastes sent to shore for treatment or disposal) from the proposed operations that are likely to impact wetlands.

17. Shore Birds and Coastal Nesting Birds

Elmer's Island Wildlife Refuge (11.9 miles from South Timbalier Block 23) is a highly productive habitat for wildlife. Thousands of shore birds use the refuge as a wintering area. Also, wading birds nest on the refuge. The Wildlife Refuge provides habitat for colonies of nesting wading birds and seabirds as well as wintering shorebirds and waterfowl. The most abundant nesters are brown pelicans, laughing gulls, and royal, Caspian, and sandwich terns. Potential IPFs to shore birds and coastal nesting birds from the proposed operations include accidents and discarded trash and debris.

Accidents: Oil spills could cause impacts to shore birds and coastal nesting birds. The birds most vulnerable to direct effects of oiling include those species that spend most of their time swimming on and under the sea surface, and often aggregate in dense flocks (Piatt et al., 1990; Vauk et al., 1989). Coastal birds, including shorebirds, waders, marsh birds, and certain waterfowl, may be the hardest hit indirectly through destruction of their feeding habitat and/or food source (Hansen, 1981; Vermeer and Vermeer, 1975). Direct oiling of coastal birds and certain seabirds is usually minor; many of these birds are merely stained as a result of their foraging behaviors. Birds can ingest oil when feeding on contaminated food items or drinking contaminated water.

Oil-spill cleanup operations will result in additional disturbance of coastal birds after a spill. However, it is unlikely that an oil spill would occur from the proposed operations (refer to **Item** 5, Water quality). Due to the distance from shore (5.4 miles), Cantium would immediately implement the response capabilities outlined in their Regional OSRP (refer to information submitted in **Section 9**).

Discarded trash and debris: Shore birds and coastal nesting birds are highly susceptible to entanglement in floating, submerged, and beached marine debris: specifically plastics. Operators are prohibited from deliberately discharging debris as mandated by MARPOL-Annex V, the Marine Plastic Pollution Research and Control Act, and regulations imposed by various

agencies, including the United States Coast Guard (USCG) and the Environmental Protection Agency (EPA).

Cantium will operate in accordance with the regulations, agency guidance, and Appendix B of the National Marine Fisheries Service Endangered Species Act (ESA) Section 7 Biological Opinion, and also avoid accidental loss of solid waste items by maintaining waste management plans, manifesting trash sent to shore, and using special precautions such as covering outside trash bins to prevent accidental loss of solid waste. Special caution will be exercised when handling and disposing of small items and packaging materials, particularly those made of non-biodegradable, environmentally persistent materials such as plastic or glass. Cantium will also collect and remove flotsam resulting from activities related to proposed operations.

Informational placards will be posted on vessels and every facility that has sleeping or food preparation capabilities. All offshore personnel, including contractors and other support services-related personnel (e.g. helicopter pilots, vessel captains and boat crews) will be indoctrinated on waste procedures, and will view the video (or Microsoft PowerPoint presentation), "Think About It" (previously "All Washed Up: The Beach Litter Problem"). Thereafter, all personnel will view the marine trash and debris training video annually. Offshore personnel will also receive an explanation from Cantium management or the designated lease operator management that emphasizes their commitment to waste management in accordance with NTL No. 2015-G03-BSEE.

There are no other IPFs (including emissions, effluents, physical disturbances to the seafloor, and wastes sent to shore for treatment or disposal) from the proposed operations that are likely to impact shore birds and coastal nesting birds.

18. Coastal Wildlife Refuges

South Timbalier Block 23 is approximately 11.9 miles from Elmer's Island Wildlife Refuge. Management goals of the Wildlife Refuge are waterfowl habitat management, marsh restoration, providing sanctuary for nesting and wintering seabirds, and providing sandy beach habitat for a variety of wildlife species. Potential IPFs to this coastal wildlife refuge from the proposed operations are accidents and discarded trash and debris.

Impacts to shore birds and coastal nesting birds and to the beach are discussed in **Items 15 and 17**. Other wildlife species found on the refuges include nutria, rabbits, raccoons, alligators, and loggerhead turtles. Impacts to loggerhead turtles are discussed in **Item 20.5**.

Accidents: It is unlikely that an oil spill would occur from the proposed operations (refer to **Item 5**, Water quality). Due to the response capabilities that would be implemented, no

impacts are expected. The operations proposed in this plan will be covered by Cantium's Regional OSRP (refer to information submitted in **Section 9**).

Discarded trash and debris: Operators are prohibited from deliberately discharging debris as mandated by MARPOL-Annex V, the Marine Plastic Pollution Research and Control Act and regulations imposed by various agencies including the United States Coast Guard (USCG) and the Environmental Protection Agency (EPA).

Cantium will operate in accordance with the regulations, agency guidance, and Appendix B of the National Marine Fisheries Service Endangered Species Act (ESA) Section 7 Biological Opinion and also avoid accidental loss of solid waste items by maintaining waste management plans, manifesting trash sent to shore, and using special precautions such as covering outside trash bins to prevent accidental loss of solid waste. Special caution will be exercised when handling and disposing of small items and packaging materials, particularly those made of non-biodegradable, environmentally persistent materials such as plastic or glass. Cantium will also collect and remove flotsam resulting from activities related to proposed operations.

Informational placards will be posted on vessels and every facility that has sleeping or food preparation capabilities. All offshore personnel, including contractors and other support services-related personnel (e.g. helicopter pilots, vessel captains and boat crews) will be indoctrinated on waste procedures, and will view the video (or Microsoft PowerPoint presentation), "Think About It" (previously "All Washed Up: The Beach Litter Problem"). Thereafter, all personnel will view the marine trash and debris training video annually. Offshore personnel will also receive an explanation from Cantium management or the designated lease operator management that emphasizes their commitment to waste management in accordance with NTL No. 2015-G03-BSEE.

There are no other IPFs (including emissions, effluents, physical disturbances to the seafloor, and wastes sent to shore for treatment or disposal) from the proposed operations that are likely to impact coastal wildlife refuges.

19. Wilderness Areas

Potential IPFs to wilderness areas as a result of the proposed operations include accidents and discarded trash and debris.

Accidents: An accidental oil spill from the proposed operations could cause impacts to wilderness areas. However, it is unlikely that an oil spill would occur from the proposed operations (refer to **Item 5**, Water Quality). Due to the distance from the nearest designated Wilderness Area (64.9) and the response capabilities that would be implemented, no significant

adverse impacts are expected. The operations proposed in this plan will be covered by Cantium's Regional OSRP (refer to information submitted in **Section 9**).

Discarded trash and debris: Operators are prohibited from deliberately discharging debris as mandated by MARPOL-Annex V, the Marine Plastic Pollution Research and Control Act and regulations imposed by various agencies including the United States Coast Guard (USCG) and the Environmental Protection Agency (EPA).

Cantium will operate in accordance with the regulations, agency guidance, and Appendix B of the National Marine Fisheries Service Endangered Species Act (ESA) Section 7 Biological Opinion and also avoid accidental loss of solid waste items by maintaining waste management plans, manifesting trash sent to shore, and using special precautions such as covering outside trash bins to prevent accidental loss of solid waste. Special caution will be exercised when handling and disposing of small items and packaging materials, particularly those made of non-biodegradable, environmentally persistent materials such as plastic or glass. Cantium will also collect and remove flotsam resulting from activities related to proposed operations.

Informational placards will be posted on vessels and every facility that has sleeping or food preparation capabilities. All offshore personnel, including contractors and other support services-related personnel (e.g. helicopter pilots, vessel captains and boat crews) will be indoctrinated on waste procedures, and will view the video (or Microsoft PowerPoint presentation), "Think About It" (previously "All Washed Up: The Beach Litter Problem"). Thereafter, all personnel will view the marine trash and debris training video annually. Offshore personnel will also receive an explanation from Cantium management or the designated lease operator management that emphasizes their commitment to waste management in accordance with NTL No. 2015-G03-BSEE.

There are no other IPFs (including emissions, effluents, physical disturbances to the seafloor, and wastes sent to shore for treatment or disposal) from the proposed operations that are likely to impact wilderness areas.

20. Other Environmental Resources Identified

20.1 – Bryde's Whale

The Bryde's whale is the only commonly occurring baleen whale in the northern Gulf of Mexico and has been sighted off western Florida and in the De Soto Canyon region. The Bryde's whale area is over 117 miles from the proposed operations. Additionally, vessel traffic associated with the proposed operations will not flow through the Bryde's whale area. Therefore, there are no IPFs from the proposed operations that are likely to impact the Bryde's whale. Additional information on marine mammals may be found in **Item 7**.

20.2 - Gulf Sturgeon

The Gulf sturgeon resides primarily in inland estuaries and rivers from Louisiana to Florida and a small population of the species enters the Gulf of Mexico seasonally in western Florida. Potential IPFs from the proposed operations to the Gulf sturgeon include accidents, emissions (noise / sound), and discarded trash and debris. Additional information on ESA-listed fish may be found in **Item 6**.

Accidents: Collisions between support vessels and the Gulf sturgeon would be unusual events: however, should one occur, death or injury to the Gulf sturgeon is possible. Contract vessel operators can avoid protected aquatic species and reduce potential deaths by maintaining a vigilant watch and a distance of 50 meters or greater, with the exception of animals that approach the vessel. Vessel personnel should use a Gulf of Mexico reference guide that includes identifying information on marine mammals, sea turtles, and other marine protected species (i.e., Endangered Species Act listed species such as Gulf sturgeon, giant manta ray, or oceanic whitetip shark) that may be encountered in the Gulf of Mexico Outer Continental Shelf (OCS).

Contract vessel operators will comply with the measures included in Appendix C of the NMFS Biological Opinion and requirements of the Protected Species Lease Stipulation, except under extraordinary circumstances when the safety of the vessel or crew is in doubt or the safety of life at sea is in question.

Should an ESA-listed fish (e.g., giant manta ray, oceanic whitetip shark, or Gulf sturgeon) be entrapped, entangled, or injured, personnel should contact the ESA Section 7 biologist at (301) 427-8413 (nmfs.psoreview@noaa.gov) incidents and report all to takereport.nmfsser@noaa.gov. After making the appropriate notifications, Cantium may call BSEE at (985) 722-7902 for questions or additional guidance on recovery assistance needs, continued monitoring requirements, and incidental report information which at minimum is detailed below. Additional information may be found at the following website: https://www.fisheries.noaa.gov/report. Any injured or dead protected species should also be reported to takereport.nmfsser@noaa.gov. In addition, if the injury or death was caused by a collision with the operator's vessel, an entrapment within the operator's equipment or vessel (e.g. moon pool), or an entanglement within the operator's equipment, the operator must further notify BOEM and BSEE within 24 hours of the strike or entrapment/entanglement by email to protectedspecies@boem.gov and protectedspecies@bsee.gov. If the vessel is the responsible party, it is required to remain available to assist the respective salvage and stranding network as needed.

Due to the distance from the nearest identified Gulf sturgeon critical habitat (65.9 miles) and the response capabilities that would be implemented during a spill, no significant adverse

impacts are expected to the Gulf sturgeon. Considering the information from the National Marine Fisheries Service Endangered Species Act (ESA) Section 7 Biological Opinion, the location of this critical habitat in relation to proposed operations, the likely dilution of oil reaching nearshore areas, and the on-going weathering and dispersal of oil over time, we do not anticipate the effects from oil spills will appreciably diminish the value of Gulf sturgeon designated critical habitat for the conservation of the species. The operations proposed in this plan will be covered by Cantium's Regional OSRP (refer to information submitted in **Section 9**).

Emissions (noise / sound): All routine OCS oil-and gas-related activities have some element of sound generation. Common sound sources include propeller cavitation, rotating machinery, and reciprocating machinery, which are associated with routine OCS oil-and gas-related activities such as vessel traffic, drilling, construction, and oil and gas production, processing, and transport. Sound introduced into the marine environment as a result of human activities has the potential to affect marine organisms. The National Marine Fisheries Service Endangered Species Act (ESA) Section 7 Biological Opinion found that construction and operational sounds other than pile driving will have insignificant effects on Gulf sturgeon (NMFS, 2020). Although pile driving operations will be conducted as previously noted, due to the distance from the nearest identified Gulf sturgeon critical habitat (64.9 miles, using the closest area / block location as a measuring point; South Timbalier Block 23) sound emissions from pile driving are not expected to impact the Gulf sturgeon.

Discarded trash and debris: Trash and debris are not expected to impact the Gulf sturgeon. There will only be a limited amount of marine debris, if any, resulting from the proposed operations. Operators are prohibited from deliberately discharging debris as mandated by MARPOL-Annex V, the Marine Plastic Pollution Research and Control Act, and regulations imposed by various agencies, including the United States Coast Guard (USCG) and the Environmental Protection Agency (EPA).

Cantium will operate in accordance with the regulations, agency guidance, and Appendix B of the National Marine Fisheries Service Endangered Species Act (ESA) Section 7 Biological Opinion and also avoid accidental loss of solid waste items by maintaining waste management plans, manifesting trash sent to shore, and using special precautions such as covering outside trash bins to prevent accidental loss of solid waste. Special caution will be exercised when handling and disposing of small items and packaging materials, particularly those made of non-biodegradable, environmentally persistent materials such as plastic or glass. Cantium will also collect and remove flotsam resulting from activities related to proposed operations.

Informational placards will be posted on all vessels and facilities having sleeping or food preparation capabilities. All offshore personnel, including contractors and other support services-related personnel (e.g., helicopter pilots, vessel captains and boat crews) will be

indoctrinated on waste procedures, and will view the video (or Microsoft PowerPoint presentation), "Think About It" (previously "All Washed Up: The Beach Litter Problem"). Thereafter, all personnel will view the marine trash and debris training video annually. Offshore personnel will also receive an explanation from Cantium management or the designated lease operator management that emphasizes their commitment to waste management in accordance with NTL No. 2015-G03-BSEE.

There are no other IPFs (including effluents, physical disturbances to the seafloor, and wastes sent to shore for treatment or disposal) from the proposed operations that are likely to impact the Gulf sturgeon.

20.3 - Oceanic Whitetip Shark

Oceanic whitetip sharks may be found in tropical and subtropical waters around the world, including the Gulf of Mexico (Young 2016). According to the National Marine Fisheries Service Endangered Species Act (ESA) Section 7 Biological Opinion, Essential Fish Habitat (EFH) for the oceanic whitetip shark includes localized areas in the central Gulf of Mexico and Florida Keys. Oceanic whitetip sharks were listed as threatened under the Endangered Species Act in 2018 due to worldwide overfishing. Oceanic whitetip sharks had an abundant worldwide population, which has been threatened in recent years by inadequate regulatory measures governing fisheries; therefore, there is little research regarding the impact of oil and gas operations on oceanic whitetip sharks (NMFS, 2020). IPFs that have been determined by NMFS to be discountable to oceanic whitetip sharks include vessel strike, emissions (noise / sound), discharges, entanglement and entrapment, and marine debris. Potential IPFs to oceanic whitetip sharks as a result of the proposed operations in South Timbalier Block 23 include accidents. Additional information on ESA-listed fish may be found in Item 6.

Accidents: Collisions between support vessels and the oceanic whitetip shark would be unusual events, however, should one occur, death or injury to the oceanic whitetip shark is possible. Contract vessel operators can avoid protected aquatic species and reduce potential deaths by maintaining a vigilant watch and a distance of 50 meters or greater, with the exception of animals that approach the vessel. Vessel personnel should use a Gulf of Mexico reference guide that includes identifying information on marine mammals, sea turtles, and other marine protected species (i.e., Endangered Species Act listed species such as Gulf sturgeon, giant manta ray, or oceanic whitetip shark) that may be encountered in the Gulf of Mexico Outer Continental Shelf (OCS).

Contract vessel operators will comply with the measures included in Appendix C of the NMFS Biological Opinion and requirements of the Protected Species Lease Stipulation, except under extraordinary circumstances when the safety of the vessel or crew is in doubt or the safety of life at sea is in question.

Should an ESA-listed fish (e.g., giant manta ray, oceanic whitetip shark, or Gulf sturgeon) be entrapped, entangled, or injured, personnel should contact the ESA Section 7 biologist at (301) 427-8413 (nmfs.psoreview@noaa.gov) and report all incidents to takereport.nmfsser@noaa.gov. After making the appropriate notifications, Cantium may call BSEE at (985) 722-7902 for questions or additional guidance on recovery assistance needs, continued monitoring requirements, and incidental report information which at minimum is detailed below. Additional information may be found at the following website: https://www.fisheries.noaa.gov/report. Any injured or dead protected species should also be reported to takereport.nmfsser@noaa.gov. In addition, if the injury or death was caused by a collision with the operator's vessel, an entrapment within the operator's equipment or vessel (e.g. moon pool), or an entanglement within the operator's equipment, the operator must further notify BOEM and BSEE within 24 hours of the strike or entrapment/entanglement by email to protectedspecies@boem.gov and protectedspecies@bsee.gov. If the vessel is the responsible party, it is required to remain available to assist the respective salvage and stranding network as needed.

There is little information available on the impacts of oil spills or dispersants on oceanic whitetip sharks. It is expected that exposure of oil or dispersants to oceanic whitetip sharks would likely result in effects similar to other marine species, including fitness reduction and the possibility of mortality (NMFS, 2020). Due to the sparse population in the Gulf of Mexico, it is possible that a small number of oceanic whitetip sharks could be impacted by an oil spill. However, it is unlikely that such an event would occur from the proposed operations (refer to Item 5, Water Quality). The operations proposed in this plan will be covered by Cantium's Regional OSRP (refer to information submitted in Section 9).

Discarded trash and debris: There is little available information on the effects of marine debris on oceanic whitetip sharks. Since these sharks are normally associated with surface waters, they may be susceptible to entanglement. However, due to the small, widely dispersed, and highly mobile population in the Gulf of Mexico, and the localized and patchy distribution of marine debris, it is extremely unlikely that oceanic whitetip sharks would be impacted by marine debris.

There will only be a limited amount of marine debris, if any, resulting from the proposed operations. Operators are prohibited from deliberately discharging debris as mandated by MARPOL-Annex V, the Marine Plastic Pollution Research and Control Act, and regulations imposed by various agencies, including the United States Coast Guard (USCG) and the Environmental Protection Agency (EPA).

Cantium will operate in accordance with the regulations, agency guidance, and Appendix B of the National Marine Fisheries Service Endangered Species Act (ESA) Section 7 Biological Opinion and also avoid accidental loss of solid waste items by maintaining waste management plans, manifesting trash sent to shore, and using special precautions such as covering outside trash bins to prevent accidental loss of solid waste. Special caution will be exercised when handling and disposing of small items and packaging materials, particularly those made of non-biodegradable, environmentally persistent materials such as plastic or glass. Cantium will also collect and remove flotsam resulting from activities related to proposed operations.

Informational placards will be posted on all vessels and facilities having sleeping or food preparation capabilities. All offshore personnel, including contractors and other support services-related personnel (e.g., helicopter pilots, vessel captains and boat crews) will be indoctrinated on waste procedures, and will view the video (or Microsoft PowerPoint presentation), "Think About It" (previously "All Washed Up: The Beach Litter Problem"). Thereafter, all personnel will view the marine trash and debris training video annually. Offshore personnel will also receive an explanation from Cantium management or the designated lease operator management that emphasizes their commitment to waste management in accordance with NTL No. 2015-G03-BSEE.

There are no other IPFs (including effluents, physical disturbances to the seafloor, and wastes sent to shore for treatment or disposal) from the proposed operations that are likely to impact oceanic whitetip sharks.

20.4 - Giant Manta Ray

According to the National Marine Fisheries Service Endangered Species Act (ESA) Section 7 Biological Opinion, the giant manta ray lives in tropical, subtropical, and temperate oceanic waters and productive coastlines throughout the Gulf of Mexico. While uncommon in the Gulf of Mexico, there is a population of approximately 70 giant manta rays in the Flower Garden Banks National Marine Sanctuary (Miller and Klimovich 2017). Giant manta rays were listed as threatened under the Endangered Species Act in 2018 due to worldwide overfishing. Giant manta rays had an abundant worldwide population, which has been threatened in recent years by inadequate regulatory measures governing fisheries; therefore, there is little research regarding the impact of oil and gas operations on giant manta rays (NMFS, 2020). IPFs that have been determined by NMFS to be discountable to giant manta rays include vessel strike, emissions (noise / sound), discharges, entanglement and entrapment, and marine debris. Potential IPFs to giant manta rays as a result of the proposed operations in South Timbalier Block 23 include accidents. Additional information on ESA-listed fish may be found in Item 6.

Accidents: Collisions between support vessels and the giant manta ray would be unusual events, however, should one occur, death or injury to the giant manta ray is possible. Contract

vessel operators can avoid protected aquatic species and reduce potential deaths by maintaining a vigilant watch and a distance of 50 meters or greater, with the exception of animals that approach the vessel. Vessel personnel should use a Gulf of Mexico reference guide that includes identifying information on marine mammals, sea turtles, and other marine protected species (i.e., Endangered Species Act listed species such as Gulf sturgeon, giant manta ray, or oceanic whitetip shark) that may be encountered in the Gulf of Mexico Outer Continental Shelf (OCS).

Contract vessel operators will comply with the measures included in Appendix C of the NMFS Biological Opinion and requirements of the Protected Species Lease Stipulation, except under extraordinary circumstances when the safety of the vessel or crew is in doubt or the safety of life at sea is in question.

Should an ESA-listed fish (e.g., giant manta ray, oceanic whitetip shark, or Gulf sturgeon) be entrapped, entangled, or injured, personnel should contact the ESA Section 7 biologist at (301) incidents 427-8413 (nmfs.psoreview@noaa.gov) and report all to takereport.nmfsser@noaa.gov. After making the appropriate notifications, Cantium may call BSEE at (985) 722-7902 for questions or additional guidance on recovery assistance needs, continued monitoring requirements, and incidental report information which at minimum is detailed below. Additional information may be found at the following website: https://www.fisheries.noaa.gov/report. Any injured or dead protected species should also be reported to takereport.nmfsser@noaa.gov. In addition, if the injury or death was caused by a collision with the operator's vessel, an entrapment within the operator's equipment or vessel (e.g. moon pool), or an entanglement within the operator's equipment, the operator must further notify BOEM and BSEE within 24 hours of the strike or entrapment/entanglement by email to protectedspecies@boem.gov and protectedspecies@bsee.gov. If the vessel is the responsible party, it is required to remain available to assist the respective salvage and stranding network as needed.

There is little information available on the impacts of oil spills or dispersants on giant manta rays. It is expected that exposure of oil or dispersants to giant manta rays would likely result in effects similar to other marine species, including fitness reduction and the possibility of mortality (NMFS, 2020). It is possible that a small number of giant manta rays could be impacted by an oil spill in the Gulf of Mexico. However, due to the distance to the Flower Garden Banks (126.5 miles), the low population dispersed throughout the Gulf of Mexico, and the response capabilities that would be implemented during a spill, no significant adverse impacts are expected to impact giant manta rays. Additionally, it is unlikely that such an event would occur from the proposed operations (refer to Item 5, Water Quality). The operations proposed in this plan will be covered by Cantium's Regional OSRP (refer to information submitted in Section 9).

Discarded trash and debris: There is little available information on the effects of marine debris on giant manta rays. Since these sharks are normally associated with surface waters, they may be susceptible to entanglement. However, due to the small, widely dispersed, and highly mobile population in the Gulf of Mexico, and the localized and patchy distribution of marine debris, it is extremely unlikely that oceanic whitetip sharks would be impacted by marine debris.

There will only be a limited amount of marine debris, if any, resulting from the proposed operations. Operators are prohibited from deliberately discharging debris as mandated by MARPOL-Annex V, the Marine Plastic Pollution Research and Control Act, and regulations imposed by various agencies, including the United States Coast Guard (USCG) and the Environmental Protection Agency (EPA).

Cantium will operate in accordance with the regulations, agency guidance, and Appendix B of the National Marine Fisheries Service Endangered Species Act (ESA) Section 7 Biological Opinion and also avoid accidental loss of solid waste items by maintaining waste management plans, manifesting trash sent to shore, and using special precautions such as covering outside trash bins to prevent accidental loss of solid waste. Special caution will be exercised when handling and disposing of small items and packaging materials, particularly those made of non-biodegradable, environmentally persistent materials such as plastic or glass. Cantium will also collect and remove flotsam resulting from activities related to proposed operations.

Informational placards will be posted on all vessels and facilities having sleeping or food preparation capabilities. All offshore personnel, including contractors and other support services-related personnel (e.g., helicopter pilots, vessel captains and boat crews) will be indoctrinated on waste procedures, and will view the video (or Microsoft PowerPoint presentation), "Think About It" (previously "All Washed Up: The Beach Litter Problem"). Thereafter, all personnel will view the marine trash and debris training video annually. Offshore personnel will also receive an explanation from Cantium management or the designated lease operator management that emphasizes their commitment to waste management in accordance with NTL No. 2015-G03-BSEE.

There are no other IPFs (including effluents, physical disturbances to the seafloor, and wastes sent to shore for treatment or disposal) from the proposed operations that are likely to impact giant manta rays.

20.5 – Loggerhead Sea Turtle

The loggerhead sea turtles are large sea turtles that inhabit continental shelf and estuarine environments throughout the temperate and tropical regions of the Atlantic Ocean, with

nesting beaches along the northern and western Gulf of Mexico. NMFS issued a Final Rule in 2014 (79 FR 39855) designating a critical habitat including 38 marine areas within the Northwest Atlantic Ocean, with seven of those areas residing within the Gulf of Mexico. These areas contain one or a combination of habitat types: nearshore reproductive habitats, winter areas, breeding areas, constricted migratory corridors, and/or *Sargassum* habitats.

There are multiple IPFs that may impact loggerhead sea turtles (see **Item 8**). However, the closest loggerhead critical habitat is located 119.5 miles from South Timbalier Block 23; therefore, no adverse impacts are expected to the critical habitat. Additionally, considering the information from the National Marine Fisheries Service Endangered Species Act (ESA) Section 7 Biological Opinion, we do not expect proposed operations to affect the ability of *Sargassum* to support adequate prey abundance and cover for loggerhead turtles.

20.6 - Protected Corals

Protected coral habitats in the Gulf of Mexico range from Florida, the Flower Garden Banks National Marine Sanctuary, and into the Caribbean, including Puerto Rico, the U.S. Virgin Islands, and Navassa Island. Four counties in Florida (Palm Beach, Broward, Miami-Dade, and Monroe Counties) were designated as critical habitats for elkhorn (Acropora palmata) and staghorn (Acropora cervicornis) corals. These coral habitats are located outside of the planning area and are not expected to be impacted by the proposed actions. Elkhorn coral can also be found in the Flower Garden Banks along with three additional coral species, boulder star coral (Orbicella franksi), lobed star coral (Orbicella annularis), and mountainous star coral (Orbicella faveolatta). Potential IPFs from the proposed operations to protected corals include accidents.

Accidents: It is unlikely that an accidental surface or subsurface spill would occur from the proposed operations (refer to statistics in **Item 5**, Water Quality). Oil spills cause damage to corals only if the oil contacts the organisms. Due to the distance from the Flower Garden Banks (126.5 miles) and other critical coral habitats, no adverse impacts are expected. The operations proposed in this plan will be covered by Cantium's Regional OSRP (refer to information submitted in **Section 9**).

There are no other IPFs (including emissions, effluents, physical disturbances to the seafloor, and wastes sent to shore for treatment or disposal) from the proposed operations that are likely to impact protected corals.

20.7 - Endangered Beach Mice

There are four subspecies of endangered beach mouse that are found in the dune systems along parts of Alabama and northwest Florida. Due to the location of South Timbalier Block 23 and the beach mouse critical habitat (above the intertidal zone), there are no IPFs that are likely to impact endangered beach mice.

20.8 - Navigation

The current system of navigation channels around the northern GOM is believed to be generally adequate to accommodate traffic generated by the future Gulfwide OCS Program. As exploration and development activities increase on deepwater leases in the GOM, port channels may need to be expanded to accommodate vessels with deeper drafts and longer ranges. However, current navigation channels will not be changed, and new channels will not be required as a result of the operations proposed in this plan.

(C) IMPACTS ON PROPOSED ACTIVITIES

The site—specific environmental conditions have been taken into account for the proposed operations. No impacts are expected on the proposed operations from site-specific environmental conditions.

(D) ENVIRONMENTAL HAZARDS

During the hurricane season, June through November, the Gulf of Mexico is impacted by an average of ten tropical storms (39-73 mph winds), of which six become hurricanes (> 74 mph winds). Due to its location in the Gulf, South Timbalier Block 23 may experience hurricane and tropical storm force winds and related sea currents. These factors can adversely impact the integrity of the operations covered by this plan. A significant storm may present physical hazards to operators and vessels, damage exploration or production equipment, or result in the release of hazardous materials (including hydrocarbons). Additionally, the displacement of equipment may disrupt the local benthic habitat and pose a threat to local species.

The following preventative measures included in this plan may be implemented to mitigate these impacts:

- 1. Drilling & completion
 - a. Secure well
 - b. Secure rig / platform
 - c. Evacuate personnel

Drilling activities will be conducted in accordance with NTL No.'s 2008-G09, 2009-G10, and 2010-N10.

- Platform / Structure Installation
 Operator will not conduct platform / structure installation operations during Tropical
 Storm or Hurricane threat.
- 3. Pipeline Installation

Operator will not conduct pipeline installation operations during Tropical Storm or Hurricane threat.

(E) ALTERNATIVES

No alternatives to the proposed operations were considered to reduce environmental impacts.

(F) MITIGATION MEASURES

No mitigation measures other than those required by regulation will be employed to avoid, diminish, or eliminate potential impacts on environmental resources.

(G) CONSULTATION

No agencies or persons were consulted regarding potential impacts associated with the proposed operations. Therefore, a list of such entities has not been provided.

(H) PREPARER(S)

Stephen Depew
J. Connor Consulting, Inc.
19219 Katy Freeway, Suite 200
Houston, Texas 77094
281-578-3388
Stephen.depew@jccteam.com

(I) REFERENCES

Authors:

- ABS Consulting Inc. 2016. 2016 Update of Occurrence Rates for Offshore Oil Spills. July 13, 2016. Contract #E15PX00045, Deliverable 7 (ABS, 2016)
- Adcroft, A., R. Hallberg, J.P. Dunne, B.L. Samuels, J. A. Galt, C.H. Barker, and B. Payton. 2010. Simulations of underwater plumes of dissolved oil in the Gulf of Mexico. Geophysical Research Letters, Vol. 37, L18605, 5 pp. doi: 10.1029/2010GL044689. (Adcroft et al., 2010)
- American Petroleum Institute (API). 1989. Effects of offshore petroleum operations on cold water marine mammals: a literature review. Washington, DC: American Petroleum Institute. 385 pp.
- Andrew, R. K., B. M. Howe, and J. A. Mercer. 2011. Long-time trends in ship traffic noise for four sites off the North American West Coast. Journal of the Acoustical Society of America 129(2):642-651.

- Balazs, G.H. 1985. Impact of ocean debris on marine turtles: entanglement and ingestion. In: Shomura, R.S. and H.O. Yoshida, eds. Proceedings, Workshop on the Fate and Impact of Marine Debris, 26-29 November 1984, Honolulu, HI. U.S. Dept. of Commerce. NOAA Tech. Memo. NOAA-TM-NMFS-SWFC-54. Pp 387-429.
- Burke, C.J. and J.A. Veil. 1995. Potential benefits from regulatory consideration of synthetic drilling muds. Environmental Assessment Division, Argonne National Laboratory, ANL/EAD/TM-43.
- Catastrophic Spill Event Analysis: High-Volume, Extended-Duration Oil Spill Resulting from Loss of Well Control on the Gulf of Mexico Outer Continental Shelf, 1st Revision (BOEM 2017-007)
- Daly, J.M. 1997. Controlling the discharge of synthetic-based drilling fluid contaminated cuttings in waters of the United States. U.S. Environmental Protection Agency, Office of Water. Work Plan, June 24, 1997.
- Engås, A., S. Løkkeborg, E. Ona, and A.V. Soldal. 1996. Effects of seismic shooting on local abundance and catch rates of cod (Gadus morhua) and haddock (Melanogrammusaeglefinus). Canadian Journal of Fisheries and Aquatic Science 53:2238-2249 (Engås et al., 1996)
- GOM Deepwater Operations and Activities. Environmental Assessment. BOEM 2000-001.
- GOM Central and Western Planning Areas Sales 166 and 168 Final Environmental Impact Statement. BOEM 96-0058.
- Gulf of Mexico OCS Oil & Gas Lease Sales: 2017-2022, Gulf of Mexico Lease Sales 249, 250, 251, 252, 253, 254, 256, 257, 259, and 261, Final Multisale Environmental Impact Statement. (BOEM 2017-009)
- Haddad, R. and S. Murawski. 2010. Analysis of hydrocarbons in samples provided from the cruise of the R/V Weatherbird II, May 23-26, 2010. U.S. Dept. of Commerce, National Oceanographic and Atmospheric Administration, Silver Spring, MD. 14 pp. (Haddad and Murawski, 2010)
- Hansen, D.J. 198l. The relative sensitivity of seabird populations in Alaska to oil pollution. U.S. Dept. of the Interior, Bureau of Land Management, Alaska OCS Region, Anchorage. BLM-YK-ES-81-006-1792.

- Hildebrand, J.A. 2009. Anthropogenic and natural sources of ambient noise in the ocean. Marine Ecology Progress Series 395:5-20. Internet website: http://www.int-res.com/articles/theme/m395p005.pdf. (Hildebrand, 2009)
- Joint Analysis Group. 2010. Review of R/V Brooks McCall data to examine subsurface oil. 58 pp. (Joint Analysis Group, 2010)
- Ladich, F. 2013. Effects of noise on sound detection and acoustic communication in fishes. In: Brumm, H., ed. Animal communication and noise. Berlin Heidelberg: Springer-Ver lag. Pp. 65- (Ladich, 2013)
- Laist, D.W. 1997. Impacts of marine debris: entanglement of marine life in marine debris including a comprehensive list of species with entanglement and ingestion records. In: Coe, J.M. and D.B. Rogers, eds. Marine debris: sources, impacts, and solutions. New York, NY: Springer-Verlag. Pp. 99-139.
- Lee, K., T. Nedwed, R. C. Prince, and D. Palandro. 2013a. Lab tests on the biodegradation of chemically dispersed oil should consider the rapid dilution that occurs at sea. Marine Pollution Bulletin 73(1):314-318. DOI: 10.1016/j.marpolbul.2013.06.005. (Lee et al., 2013a)
- Lee, K., M. Boufadel, B. Chen, J. Foght, P. Hodson, S. Swanson, and A. Venosa. 2015. The Behaviour and Environmental Impacts of Crude Oil Released into Aqueous Environments. https://www.cepa.com/wp-content/uploads/2014/01/OIWReport.compressed.pdf. (Lee et al., 2015)
- Lewis, A. and D. Aurand. 1997. Putting dispersants to work: Overcoming obstacles. 1997 International Oil Spill Conference. API 4652A. Technical Report IOSC-004. (Lewis and Aurand, 1997)
- Løkkeborg, S., E. Ona, A. Vold, and A. Salthaug. 2012. Sounds from seismic air guns: gear-and species specific effects on catch rates and fish distribution. Canadian Journal of Fisheries and Aquatic Sciences 69:1,278-1,291. (Løkkeborg et al., 2012)
- Lubchenco, J., M. McNutt, B. Lehr, M. Sogge, M. Miller, S. Hammond, and W. Conner. 2010. BP Deepwater Horizon oil budget: What happened to the oil? 5 pp. (Lubchenco et al. 2010)
- Luksenburg, J. and E. Parsons, 2009. The effects of aircraft on cetaceans: implications for aerial whale watching. Proceedings of the 61st Meeting of the International Whaling Commission.

- Majors, A.P. and A.C. Myrick, Jr. 1990. Effects of noise on animals: implications for dolphins exposed to seal bombs in the eastern tropical Pacific purse-seine fishery—an annotated bibliography. NOAA Administrative Report LJ-90-06.
- Marine Mammal Commission. 1999. Annual report to Congress 1998.
- McAuliffe, C.D., B.L. Steelman, W.R. Leek, D.F. Fitzgerald, J. P. Ray, and C.D. Barker. 1981. The 1979 southern California dispersant treated research oil spills. In: Proceedings 1981 Oil Spill Conference. March 2-5, 1981, Atlanta, GA. Washington, DC: American Petroleum Institute. Pp. 269-282. (McAuliffe et al, 1981)
- McKenna, M.F., D. Ross, S.M. Wiggins, and J.A. Hildebrand. 2012. Underwater radiated noise from modern commercial ships. Journal of the Acoustical Society of America 131(1):92-103. (McKenna et al., 2012)
- Miller, M. H., and C. Klimovich. 2017. Endangered Species Act Status Review Report: Giant Manta Ray (Manta birostris) and Reef Manta Ray (Manta alfredi). NMFS.
- National Academies of Sciences, Engineering, and Medicine 2020. The Use of Dispersants in Marine Oil Spill Response. Washington, DC: The National Academies Press. https://doi.org/10.17226/25161. (NAS 2020)
- National Marine Fisheries Service Endangered Species Act (ESA) Section 7 Biological Opinion on the Federally Regulated Oil and Gas Program Activities in the Gulf of Mexico (NMFS, 2020)
- NMFS. 2017b. Biological and Conference Opinion on the Issuance of Permit No. 20465 to NMFS Alaska Fisheries Science Center Marine Mammal Laboratory for Research on Cetaceans. Office of Protected Resources, National Marine Fisheries Service, National Oceanic and Atmospheric Administration, U.S. Department of Commerce, FPR-2017-9186, Silver Spring, Maryland.
- NMFS. 2017f. Letter of concurrence on the issuance of Permit No. 20527 to Ann Pabst for vessel and aerial surveys of blue, fin, North Atlantic right, sei, and sperm whales. Office of Protected Resources, National Marine Fisheries Service, National Oceanic and Atmospheric Administration, U.S. Department of Commerce, FPR-2017-9199, Silver Spring, Maryland.
- NRC. 2005. Oil Spill Dispersants: Efficacy and Effects. Washington, DC: The National Academies Press. (NRC, 2005)

- Patenaude, N. J., W. J. Richardson, M. A. Smultea, W. R. Koski, G. W. Miller, B. Wursig, and C. R. Greene. 2002. Aircraft sound and disturbance to bowhead and beluga whales during spring migration in the Alaskan Beaufort Sea. Marine Mammal Science 18(2):309-335.
- Piatt, J.F., C.J. Lensink, W. Butler, M. Kendziorek, and D.R. Nysewander. 1990. Immediate impact of the Exxon Valdez oil spill on marine birds. The Auk. 107 (2): 387-397.
- Popper, A.N., R.R. Fay, C. Platt, and O. Sand. 2003. Sound detection mechanisms and capabilities of teleost fishes. In: Collin, S.P. and N.J. Marshall, eds. Sensory processing in aquatic environments. New York, NY: Springer-Verlag. Pp. 3-3 (Popper et al., 2003)
- Popper, A.N., M.E. Smith, P.A. Cott, B.W. Hanna, A.O. MacGillivray, M.E. Austin, and D.A. Mann. 2005. Effects of exposure to seismic airgun use on hearing of three fish species. Journal of the Acoustical Society of America 117(6):3958-3971. (Popper et al., 2005)
- Popper, A.N., A.D. Hawkins, R.R. Fay, D.A. Mann, S. Bartol, T.J. Carlson, S. Coombs, W.T. Ellison, R. Gentry, M.B. Halvorsen, S. Lokkeborg, P. Rogers, B.L. Southall, D.G. Zeddies, and W.N. Tavolga. 2014. ASA S3/SC1. 4 TR -2014 sound exposure guidelines for fishes and sea turtles. A technical report prepared by ANSI-Accredited Standards Committee S3/SC1 and Registered with ANSI. New York, NY: Springer. 78 pp. (Popper et al., 2014)
- Popper, A.N. and M.C. Hastings. 2009. Effects of anthropogenic sources of sound on fishes. Journal of Fish Biology 75:455-498 (Popper and Hastings, 2009)
- Radford, A.N., E. Kerridge, and S.D. Simpson. 2014. Acoustic communication in a noisy world: Can fish compete with anthropogenic noise? Behavioral Ecology 00(00):1-9. doi:10.1093/beheco/aru029 (Radford et al., 2014)
- Richter, C., S. Dawson, and E. Slooten. 2006. Impacts of commercial whale watching on male sperm whales at Kaikoura, New Zealand. Marine Mammal Science 22(1):46-63. (Richter et al. 2006)
- Silva, M., P.J. Etnoyer, and I.R. MacDonald. 2015. Coral injuries observed at mesophotic reefs after the Deepwater Horizon oil discharge. Deep Sea Research Part II: Topical studies in oceanography. doi: 10.1016/j.dsr2.2015.05.013. (Silva et al., 2015)
- Slabbekoorn, H., N. Bouton, I. van Opzeeland, A. Coers, C. ten Cate, and A.N. Popper. 2010. A noisy spring: The impact of globally rising underwater sound levels on fish. Trends in Ecology & Evolution 25:419-427. (Slabbekoorn et al., 2010)

- Smultea, M. A., J. J. R. Mobley, D. Fertl, and G. L. Fulling. 2008a. An unusual reaction and other observations of sperm whales near fixed-wing aircraft. Gulf and Caribbean Research 20:75-80.
- Tyack, P.L. 2008. Implications for marine mammals of large-scale changes in the marine acoustic environment. Journal of Mammology 89(3):549-558 (Tyack, 2008)
- U.S. Dept. of Commerce. National Marine Fisheries Service. 2010b. Final recovery plan for the sperm whale (Physeter macrocephalus). U.S. Dept. of Commerce, National Marine Fisheries Service, Silver Spring, MD. 165 pp. Internet website: http://www.nmfs.noaa.gov/pr/pdfs/recovery/final_sperm_whale_recovery_plan_21dec.pd f (USDOC, NMFS, 2010b)
- U.S. Dept. of the Interior. Fish and Wildlife Service. 2011. Endangered Species Act Section 7 consultation on the construction of a second explosive handling wharf at Bangor Navy Base, Kitsap County. Conducted by the U.S. Dept. of the Interior, Fish and Wildlife Service, Lacey, WA. 137 pp. (USDOI, FWS, 2011)
- Vauk, G., E. Hartwig, B. Reineking, and E. Vauk-Hentzelt. 1989. Losses of seabirds by oil pollution at the German North Sea coast. Topics in Marine Biology. Ros, J.D, ed. Scient. Mar. 53 (2-3): 749-754.
- Vermeer, K. and R. Vermeer, 1975 Oil threat to birds on the Canadian west coast. The Canadian Field-Naturalist. 89:278-298.
- Wardle, C.S., T.J. Carter, G.G. Urquhart, A.D.F. Johnstone, A.M. Ziolkowski, G. Hampson, and D. Mackie. 2001. Effects of seismic air guns on marine fish. Continental Shelf Research21(8):1005-1027 (Wardle et al., 2001)
- Wursig, B., S. K. Lynn, T. A. Jefferson, and K. D. Mullin. 1998. Behaviour of cetaceans in the northen Gulf of Mexico relative to survey ships and aircraft. Aquatic Mammals 24(1):41-50.
- Wysocki, L.E. and F. Ladich. 2005. Hearing in fishes under noise conditions. Journal of the Association for Research in Otolaryngology 6:28-36. (Wysocki and Ladich, 2005)
- Young, C. N., Carlson, J., Hutchinson, M., Hutt, C., Kobayashi, D., McCandless, C.T., Wraith, J. 2016. Status Review Report: oceanic whitetip shark (Carcharhinius longimanus). Final report to the National Marine Fisheries Service, Office of Protected Resourses.:162.
- Although not cited, the following were utilized in preparing this EIA:

• Hazard Surveys

SECTION 18 ADMINISTRATIVE INFORMATION

18.1 EXEMPTED INFORMATION DESCRIPTION

The proposed bottomhole location of the planned well has been removed from the Public Information copy of the DOCD as well as any discussions of the target objectives, geologic or geophysical data, and interpreted geology.

18.2 BIBLIOGRAPHY

- 1. Supplemental Development Operations Coordination Document (Control No. S-7665).
- 2. Revised Development Operations Coordination Document (Control No.R-6699).
- 3. Revised Development Operations Coordination Document (Control No. R-6370).